

STATE OF TENNESSEE DEPARTMENT OF TRANSPORTATION

ENVIRONMENTAL DIVISION

SUITE 900, JAMES K. POLK BUILDING 505 DEADERICK STREET NASHVILLE, TENNESSEE 37243-1402 (615) 741-3655

JOHN C. SCHROER COMMISSIONER BILL HASLAM GOVERNOR

November 14, 2014

Mr. Jim McAdoo, Permit Section TN Department of Environment and Conservation Division of Water Pollution Control 11th Floor William R. Snodgrass Tennessee Tower 312 Rosa L. Parks Avenue Nashville, Tennessee 37243

RE: NOI and SWPPP Submittals for TDOT Construction Activities

Dear Mr. McAdoo:

We request coverage under the General NPDES Permit for Discharges of Storm Water Associated with Construction Activities for the subject project. Enclosed is the Notice of Intent (NOI) for Construction Activity – Storm Water Discharges and one hard copy and one electronic copy on CD of the site-specific Storm Water Pollution Prevention Plan (SWPPP).

Project # 67020-1214-94, PIN 115690.00 SR-293, Replace Bridge over Branch @ LM 5.34 Overton County

By copy of this letter, we are sending three hard copies of the permits and documentation binder and one CD of this SWPPP to the Region Construction Office (one copy for the contractor).

Please forward our office the Notice of Coverage (NOC) for this project as soon as it becomes available. Please contact me at (615)253-2545 if I can be of any assistance.

Sincerely,

Andrew Wisniewski

Environmental Permits Section

Enclosures

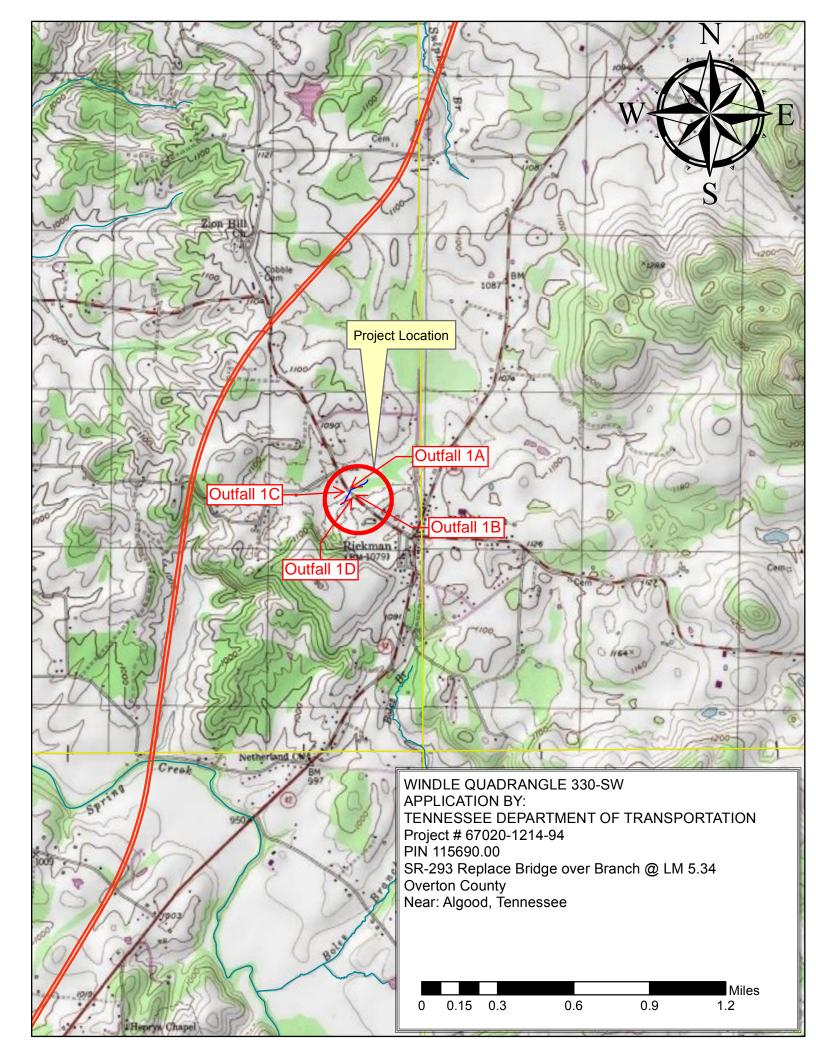
JLH: CHS:

Enclosures for:

CC:

Mr. Jim McAdoo November 14, 2014 Page 2 Mr. Ken Flynn, Region 2 Construction (CD)

Reading File, NPDES File





Documentation and Permits Binder

State Route 293, Replace Bridge over Branch @ L.M. 5.34

Project No.: 67020-1214-94

PIN: 115690.00

Overton Country, Tennessee



Prepared by:Tennessee Department of Transportation

Content Checklist



DOCUMENTS AND PERMITS BINDER

CHECKLIST

PRO	: 115690.00 DJECT NO.: 67020-1214-94 UNTY: Overton
1.	☑ INDEX OF REVISIONS
2.	☑ RAINFALL RECORD SHEETS
3.	☑ EPSC INSPECTION REPORTS
4.	⋈ NOI AND □ NOC
5.	BLANK NOT
6.	□ CONSTRUCTION GENERAL PERMIT (CGP)
7.	ENVIRONMENTAL PERMITS 7.1 PERMIT APPLICATION LETTER 7.2 PERMITS a. TDEC ARAP b. CORPS OF ENGINEERS (COE) c. TVA 26A d. OTHER
8.	□ ECOLOGY REPORT
9.	TRAINING CERTIFICATIONS
	TDEC LEVEL I a. □ EPSC INSPECTOR b. □ TDOT PROJECT SUPERVISOR c. □ TDOT PROJECT SUPERVISOR MANAGER d. □ CONTRACTOR PROJECT SUPERVISOR
	TDEC LEVEL II e. □ TDOT PROJECT SUPERVISOR MANAGER
10.	TMDL INFORMATION REQUIRED
	a. □ Yes
	h ⊠ No

PROJECT NAME: Replace Bridge over Branch @L.M. 5.34



1. Index of Revisions



	Index of SWPPP Revisions								
			Revision on		Signature of TDOT Project				
Revision #	Date	Revision Description	EC Sheet #	Signature of Contractor	Signature of TDOT Project Supervisor				
		·		<u> </u>					

2. Rainfall Record Sheets



State/US Route or Road Name:	
------------------------------	--



TDOT Construction No.:	TDOT Contract No.:	

TDOT EPSC Inspection Monthly Rainfall Data Log - __

Date	Day of Week ¹	Predicted Precipitation (%) ²	Rainfall Gauge 1 (in)	Rainfall Gauge 2 (in)	Rainfall Gauge 3 (in)	Rainfall Gauge 4 (in)	Rainfall Gauge 5 (in)	Rainfall Gauge 6 (in)	Duration (hr)

Day of Week= Su,M,Tu,W,Th,F,Sa
Predicted Precipitation Source:
 Southern Regional Climate Center (SRCC); R = Gauge Removed



NOAA Atlas 14, Volume 2, Version 3 Location name: Rickman, Tennessee, US* Latitude: 36.2652°, Longitude: -85.3798° Elevation: 1049ft* *source: Google Maps



POINT PRECIPITATION FREQUENCY ESTIMATES

G.M. Bonnin, D. Martin, B. Lin, T. Parzybok, M.Yekta, and D. Riley NOAA, National Weather Service, Silver Spring, Maryland

PF tabular | PF graphical | Maps & aerials

PF tabular

PC	PDS-based point precipitation frequency estimates with 90% confidence intervals (in inches) ¹									
					ge recurrenc					,
Duration	1	2	5	10	25	50	100	200	500	1000
5-min	0.374 (0.343-0.410)	0.442 (0.406-0.484)	0.519 (0.476-0.568)	0.584 (0.533-0.638)	0.670 (0.607-0.731)	0.739 (0.666-0.805)	0.812 (0.727-0.884)	0.886 (0.786-0.965)	0.988 (0.864-1.08)	1.07 (0.927-1.17)
10-min	0.598 (0.547-0.656)	0.707 (0.649-0.774)	0.832 (0.762-0.909)	0.934 (0.853-1.02)	1.07 (0.968-1.16)	1.18 (1.06–1.28)	1.29 (1.16–1.40)	1.41 (1.25–1.53)	1.56 (1.37–1.70)	1.69 (1.46–1.84)
15-min	0.748 (0.684-0.820)	0.889 (0.815-0.973)	1.05 (0.964-1.15)	1.18 (1.08–1.29)	1.35 (1.23–1.48)	1.49 (1.34–1.62)	1.63 (1.46-1.78)	1.77 (1.57–1.93)	1.97 (1.72–2.14)	2.12 (1.83–2.31)
30-min	1.03 (0.938-1.12)	1.23 (1.13–1.35)	1.49 (1.37–1.63)	1.71 (1.56–1.87)	2.01 (1.82-2.19)	2.25 (2.02-2.45)	2.50 (2.24-2.72)	2.76 (2.45-3.01)	3.13 (2.74–3.41)	3.43 (2.97–3.74)
60-min	1.28 (1.17–1.40)	1.54 (1.41–1.69)	1.92 (1.76–2.10)	2.23 (2.04–2.43)	2.67 (2.42–2.91)	3.04 (2.74–3.31)	3.44 (3.08-3.75)	3.87 (3.43-4.21)	4.49 (3.93–4.89)	5.01 (4.33–5.46)
2-hr	1.50 (1.37–1.66)	1.80 (1.65–1.99)	2.24 (2.04–2.47)	2.60 (2.36–2.86)	3.13 (2.83–3.44)	3.58 (3.21–3.92)	4.06 (3.61-4.44)	4.58 (4.04–5.01)	5.35 (4.64–5.85)	5.99 (5.14-6.57)
3-hr	1.63 (1.49–1.79)	1.95 (1.79–2.15)	2.41 (2.20–2.65)	2.80 (2.55-3.07)	3.35 (3.03–3.68)	3.83 (3.44-4.18)	4.33 (3.86-4.73)	4.87 (4.30-5.33)	5.67 (4.94–6.21)	6.33 (5.45-6.95)
6-hr	2.00 (1.83–2.21)	2.39 (2.18–2.64)	2.92 (2.66–3.22)	3.37 (3.06–3.71)	4.02 (3.63-4.43)	4.57 (4.10-5.03)	5.16 (4.59–5.66)	5.79 (5.11–6.36)	6.70 (5.83–7.37)	7.46 (6.42–8.21)
12-hr	2.42 (2.23–2.64)	2.88 (2.66-3.16)	3.51 (3.23–3.84)	4.04 (3.71–4.42)	4.80 (4.38-5.24)	5.43 (4.93–5.92)	6.10 (5.50-6.65)	6.82 (6.09-7.42)	7.84 (6.92–8.55)	8.68 (7.57–9.49)
24-hr	2.97 (2.77-3.19)	3.54 (3.31–3.82)	4.32 (4.03-4.64)	4.94 (4.61–5.30)	5.80 (5.39-6.22)	6.49 (6.02–6.95)	7.20 (6.66-7.71)	7.94 (7.30-8.50)	8.95 (8.18–9.58)	9.75 (8.86–10.4)
2-day	3.58 (3.35–3.85)	4.28 (4.01–4.60)	5.23 (4.90-5.62)	5.99 (5.60-6.44)	7.06 (6.57-7.57)	7.92 (7.35–8.49)	8.81 (8.14-9.44)	9.74 (8.95–10.4)	11.0 (10.1–11.8)	12.1 (10.9–13.0)
3-day	3.83 (3.58–4.11)	4.58 (4.28–4.91)	5.57 (5.21–5.97)	6.36 (5.94–6.82)	7.45 (6.94–7.98)	8.32 (7.72–8.90)	9.21 (8.52-9.85)	10.1 (9.33–10.8)	11.4 (10.4–12.2)	12.4 (11.3–13.3)
4-day	4.07 (3.81–4.36)	4.87 (4.56–5.22)	5.91 (5.53-6.33)	6.73 (6.29–7.20)	7.84 (7.30–8.38)	8.72 (8.10-9.31)	9.62 (8.89-10.3)	10.5 (9.70–11.2)	11.8 (10.8–12.6)	12.7 (11.6–13.6)
7-day	4.90 (4.59–5.23)	5.84 (5.48-6.24)	7.07 (6.62–7.55)	8.04 (7.52–8.58)	9.36 (8.74–9.99)	10.4 (9.69–11.1)	11.5 (10.6–12.2)	12.6 (11.6–13.4)	14.1 (12.9–15.1)	15.3 (13.9–16.3)
10-day	5.58 (5.26–5.94)	6.64 (6.25–7.06)	7.96 (7.49–8.46)	8.99 (8.45-9.55)	10.4 (9.73–11.0)	11.5 (10.7–12.2)	12.5 (11.7-13.3)	13.7 (12.7-14.5)	15.1 (14.0–16.1)	16.2 (14.9–17.3)
20-day	7.69 (7.27–8.14)	9.10 (8.60-9.63)	10.7 (10.1–11.3)	11.9 (11.2–12.5)	13.4 (12.6–14.1)	14.5 (13.7–15.3)	15.6 (14.6–16.5)	16.7 (15.6–17.6)	18.0 (16.8–19.0)	19.0 (17.7–20.1)
30-day	9.49 (9.03-9.99)	11.2 (10.6–11.8)	12.9 (12.3–13.6)	14.3 (13.6–15.0)	16.0 (15.2–16.8)	17.2 (16.3–18.1)	18.4 (17.4–19.4)	19.6 (18.5–20.6)	21.1 (19.8–22.2)	22.1 (20.7–23.4)
45-day	12.0 (11.4–12.6)	14.1 (13.4–14.8)	16.1 (15.3–16.9)	17.7 (16.8–18.5)	19.6 (18.6–20.5)	21.0 (19.9–22.0)	22.3 (21.1–23.4)	23.6 (22.3–24.8)	25.1 (23.7-26.4)	26.2 (24.7–27.6)
60-day	14.4 (13.7–15.2)	16.9 (16.1–17.8)	19.3 (18.4–20.3)	21.0 (20.0–22.1)	23.1 (22.0-24.3)	24.7 (23.5–25.9)	26.1 (24.8-27.4)	27.4 (26.0-28.8)	29.0 (27.4–30.5)	30.1 (28.4-31.6)

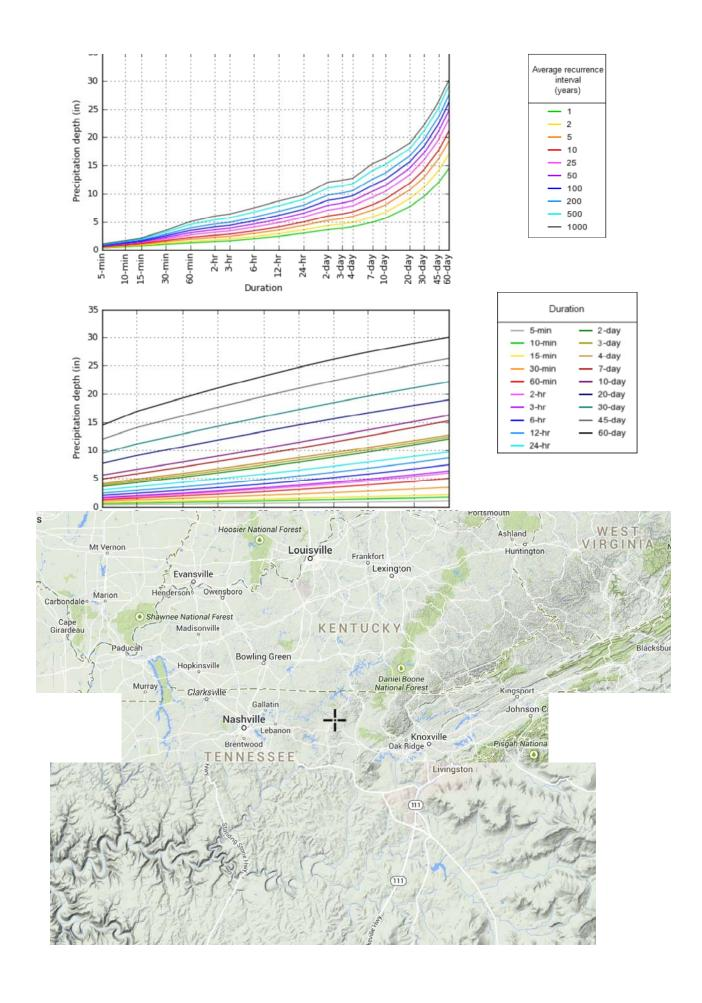
¹ Precipitation frequency (PF) estimates in this table are based on frequency analysis of partial duration series (PDS).

Numbers in parenthesis are PF estimates at lower and upper bounds of the 90% confidence interval. The probability that precipitation frequency estimates (for a given duration and average recurrence interval) will be greater than the upper bound (or less than the lower bound) is 5%. Estimates at upper bounds are not checked against probable maximum precipitation (PMP) estimates and may be higher than currently valid PMP values.

Please refer to NOAA Atlas 14 document for more information.

Back to Top

PF graphical





Back to Top

US Department of Commerce
National Oceanic and Atmospheric Administration
National Weather Service
Office of Hydrologic Development
1325 East West Highway
Silver Spring, MD 20910
Questions?: HDSC.Questions@noaa.gov

<u>Disclaimer</u>

3. EPSC Inspection Reports





CONSTRUCTION DIVISION EPSC DELEGATION OF AUTHORITY

In accordance with Section 7.7.3 (Duly Authorized Representation 1.7.3)	ntative) of the Tennessee General NPDES Permit for						
Discharges of Stormwater Associated with Construction Activ	ities, I						
print name of TDOT project supervisor), delegate the reporting responsibility of coordination with the erosion							
prevention and sediment control (EPSC) inspection services of	consultant for TDOT contract #						
to:							
Name:	(print name of TDOT delegate)						
Title:							
Address:							
Phone No.:							
Email Address:							
I am providing delegation of authority as stated above and co	· ·						
knowledge of the subject project and the ability to discuss the	·						
inspection services consultant on the subject project directly t	o the contractor.						
(signature o	f TDOT Project Supervisor)						
(Signature o	T 1DOT 1 Toject Supervisor)						
(signature o	f TDOT delegate)						
(date)							

The EPSC Delegation of Authority shall be submitted to the local TDEC WPC Environmental Field Office (EFO) address (see table below) for record keeping. A copy shall be placed within the on-site SWPPP Documentation and Permits Binder.

EFO	Street Address	Zip Code	EFO	Street Address	Zip Code
Memphis	8383 Wolf Lake Drive, Bartlett	38133	Cookeville	1221 South Willow Ave.	38506
Jackson	1625 Hollywood Drive	38305	Chattanooga	540 McCallie Avenue STE 550	37402
Nashville	711 R S Gass Boulevard	37243	Knoxville	3711 Middlebrook Pike	37921
Columbia	1421 Hampshire Pike	38401	Johnson City	2305 Silverdale Road	37601

	EPSC Chronological Log Sheet - Qu	arter 1 2 3 4 (Circle One)
Date and Time	Type of Visit (Rainfall Event Visit, Weekly Inspection, QA/QC meeting, Construction meeting etc.)	Representative of EPSC inspection services consultant	TDOT Project Supervisor (or designee)



TENNESSEE DEPARTMENT OF ENVIRONMENT AND CONSERVATION (TDEC)

Division of Water Resources

William R. Snodgrass Tennessee Tower, 312 Rosa L. Parks Avenue, 11th Floor, Nashville, Tennessee 37243 1-888-891-8332 (TDEC)

General NPDES Permit for Stormwater Discharges from Construction Activities (CGP)

Construction Stormwater Inspection Certification (Twice-Weekly Inspections)

Site or Project Name:			NPDES Tracking Number: TNR					
Primary Permittee Name:			Date of Inspection:					
Current approximate disturbed acreage:	Has rainfall been checked/doc ☐ Yes ☐ No	umented daily?	Name of Inspector:					
Current weather conditions:			Inspector's TNEPSC Certification Number:					
Please check the box if the following	~							
☐ Notice of Coverage (NOC)	Stormwater Pollution Prever	ntion Plan (SWPPP)	Twice-week	ly inspection documentation				
☐ Site contact information	Rain Gage Off-site Ref	ference Rain Gage I	Location:					
Best Management Practices (BMPs):								
Are the Erosion Prevention and Sedim			No," describe below in Con					
Are all applicable EPSCs installed				Yes No				
2. Are EPSCs functioning correctly a				Yes No				
3. Are EPSCs functioning correctly a receiving stream, and no other wat	er quality impacts per section 5.	3.2?		☐ Yes ☐No				
4. Are EPSCs functioning correctly a	<u> </u>			Yes No				
5. If applicable, have discharges from "No," describe below the measures	s to be implemented to address of	leficiencies.	*	∐Yes ∐No				
6. If construction activity at any local per section 3.5.3.2? If "No," descri				14 days ☐Yes ☐No				
Have pollution prevention measure 7. from equipment and vehicle washi below the measures to be impleme	ng, wheel wash water, and other							
8. If a concrete washout facility is lood describe below the measures to be			nd maintained? If "No,"	□ N/A □Yes □No				
9. Have all previous deficiencies been Check if deficiencies/corrective	n addressed? If "No," describe to we measures have been reported		encies in the Comments sec	tion. Yes No				
Comment Section. If the answer is "?	•	-	roblem and corrective ac	tions to be taken.				
Otherwise, describe any pertinent obs	servations:							
	11 1 20 1	1.1	g : 2502() 15	5.0 (d. GGP)				
L certify under penalty of law that this	· · · · · · · · · · · · · · · · · · ·		·					
submitted information is to the best of penalties for submitting false information	I certify under penalty of law that this document and all attachments were prepared by me, or under my direction or supervision. The submitted information is to the best of my knowledge and belief, true, accurate, and complete. I am aware that there are significant penalties for submitting false information, including the possibility of fine and imprisonment. As specified in Tennessee Code Annotated Section 39-16-702(a)(4), this declaration is made under penalty of perjury.							
Inspector Name and Title:	,	Signature:		Date:				
Primary Permittee Name and Title:		Signature:		Date:				

Construction Stormwater Inspection Certification Form (Twice-Weekly Inspections)

Purpose of this form/ Instructions

An inspection, as described in section 3.5.8.2. of the General Permit for Stormwater Discharges from Construction Activities ("Permit"), shall be performed at least twice every calendar week and documented on this form. Inspections shall be performed at least 72 hours apart. Where sites or portion(s) of construction sites have been temporarily stabilized, or runoff is unlikely due to winter conditions (e.g., site covered with snow or ice), such inspection only has to be conducted once per month until thawing results in runoff or construction activity resumes.

Inspectors performing the required twice weekly inspections must have an active certification by completing the "Fundamentals of Erosion Prevention and Sediment Control Level I" course. (http://www.tnepsc.org/). A copy of the certification or training record for inspector certification should be kept on site.

Qualified personnel, as defined in section 3.5.8.1 of the Permit (provided by the permittee or cooperatively by multiple permittees) shall inspect disturbed areas of the construction site that have not been finally stabilized, areas used for storage of materials that are exposed to precipitation, structural control measures, locations where vehicles enter or exit the site, and each outfall.

Disturbed areas and areas used for storage of materials that are exposed to precipitation shall be inspected for evidence of, or the potential for, pollutants entering the site's drainage system. Erosion prevention and sediment control measures shall be observed to ensure that they are operating correctly.

Outfall points (where discharges leave the site and/or enter waters of the state) shall be inspected to determine whether erosion prevention and sediment control measures are effective in preventing significant impacts to receiving waters. Where discharge locations are inaccessible, nearby downstream locations shall be inspected. Locations where vehicles enter or exit the site shall be inspected for evidence of offsite sediment tracking.

Based on the results of the inspection, any inadequate control measures or control measures in disrepair shall be replaced or modified, or repaired as necessary, before the next rain event if possible, but in no case more than 7 days after the need is identified.


Based on the results of the inspection, the site description identified in the SWPPP in accordance with section 3.5.1 of the Permit and pollution prevention measures identified in the SWPPP in accordance with section 3.5.2 of the Permit, shall be revised as appropriate, but in no case later than 7 days following the inspection. Such modifications shall provide for timely implementation of any changes to the SWPPP, but in no case later than 14 days following the inspection.

All inspections shall be documented on this Construction Stormwater Inspection Certification form. Alternative inspection forms may be used as long as the form contents and the inspection certification language are, at a minimum, equivalent to the division's form and the permittee has obtained a written approval from the division to use the alternative form. Inspection documentation will be maintained on site and made available to the division upon request. Inspection reports must be submitted to the division within 10 days of the request.

Trained certified inspectors shall complete inspection documentation to the best of their ability. Falsifying inspection records or other documentation or failure to complete inspection documentation shall result in a violation of this permit and any other applicable acts or rules.

4. NOI & NOC





5. Blank NOT





TENNESSEE DEPARTMENT OF ENVIRONMENT AND CONSERVATION (TDEC)

Division of Water Resources

William R. Snodgrass Tennessee Tower, 312 Rosa L. Parks Ave., 11th Floor, Nashville, TN 37243 1-888-891-TDEC (8332)

Notice of Termination (NOT) for General NPDES Permit for Stormwater Discharges from Construction Activities (CGP)

This form is required to be submitted when requesting termination of coverage from the CGP. The purpose of this form is to notify the TDEC that either all stormwater discharges associated with construction activity from the portion of the identified facility where you, as an operator, have ceased or have been eliminated; or you are no longer an operator at the construction site. Submission of this form shall in no way relieve the permittee of permit obligations required prior to submission of this form. Please submit this form to the TDEC Nashville, TN address depicted below. For more information, contact your local EFO at the toll-free number 1-888-891-8332 (TDEC).

Type or print clearly, using ink.

	** *		NIDDEC T	maakina		
Site	e or Project Name:		NPDES Tracking Number: TNR			
Stre	eet Address or Location:		County(ies):		
Nai	me of Permittee Requesting Termination of Coverage: Tennessee	Department of Transportat	ion			
Per	mittee Contact Name:	Title or Position:				
Ma	iling Address:	City:		State:	Zip:	
Pho (one:	E-mail:		I	1	
Ch	eck the reason(s) for termination of permit coverage:					
	Stormwater discharge associated with construction activity is no lovegetative cover OR has equivalent measures such as rip rap or geometric cover of the construction activity is no lovegetative cover OR has equivalent measures such as rip rap or geometric cover of the construction activity is no lovegetative cover of the cove				permanent	
	You are no longer the operator at the construction site (i.e., termina	ation of site-wide, primary or	secondary p	permittee coverag	e).	
Cei	rtification and Signature: (must be signed by president, vice-	president or equivalent rai	nking electe	ed official)		
faci by gen und	ertify under penalty of law that either: (a) all stormwater discharges lity where I was an operator have ceased or have been eliminated or submitting this notice of termination, I am no longer authorized to eral permit, and that discharging pollutants in stormwater associate er the Clean Water Act where the discharge is not authorized by anination does not release an operator from liability for any violations	(b) I am no longer an operator discharge stormwater assorted with construction activity a NPDES permit. I also und	for at the conciated with to waters of the lerstand that	nstruction site. In construction action the United Sta	understand that ivity under this ites is unlawful	
disc from con	For the purposes of this certification, elimination of stormwater discharges associated with construction activity means that all stormwater discharges associated with construction activities from the identified site that are authorized by a NPDES general permit have been eliminated from the portion of the construction site where the operator had control. Specifically, this means that all disturbed soils at the portion of the construction site where the operator had control have been finally stabilized, the temporary erosion and sediment control measures have been removed, and/or subsequent operators have obtained permit coverage for the site or portions of the site where the operator had control.					
I certify under penalty of law that this document and all attachments were prepared by me, or under my direction or supervision. The submitted information is to the best of my knowledge and belief, true, accurate, and complete. I am aware that there are significant penalties for submitting false information, including the possibility of fine and imprisonment. As specified in Tennessee Code Annotated Section 39-16-702(a)(4), this declaration is made under penalty of perjury.						
Per	mittee name (print or type):	Signature:		Date:		
	Tennessee Department of Env Division of Water Resources Attn: Storm Water NOI Proces					

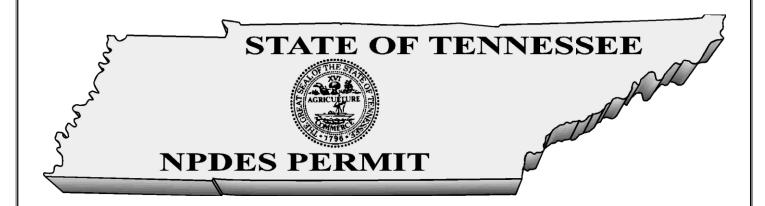
CN-1175 (Rev. 2-13) RDA 2366

William R. Snodgrass Tennessee Tower 312 Rosa L. Parks Avenue, 11th Floor

Nashville, TN 37243

6. Construction General Permit





GENERAL NPDES PERMIT FOR DISCHARGES OF STORMWATER ASSOCIATED WITH CONSTRUCTION ACTIVITIES

PERMIT NO. TNR100000

Under authority of the Tennessee Water Quality Control Act of 1977 (T.C.A. 69-3-101 et seq.) and the authorization by the United States Environmental Protection Agency under the Federal Water Pollution Control Act, as amended by the Clean Water Act of 1977 (33 U.S.C. 1251, et seq.) and the Water Quality Act of 1987, P.L. 100-4, including special requirements as provided in part 5.4 (Discharges into Impaired or Exceptional Tennessee Waters) of this general permit, operators of point source discharges of stormwater associated with construction activities into waters of the State of Tennessee, are authorized to discharge stormwater associated with construction activities in accordance with the following permit monitoring and reporting requirements, effluent limitations, and other provisions as set forth in parts 1 through 10 herein, from the subject outfalls to waters of the State of Tennessee.

This permit is issued on: May 23, 2011

This permit is effective on: May 24, 2011

This permit expires on: May 23, 2016

for Paul E. Davis, P.E., Director Division of Water Pollution Control

CN-0759 RDAs 2352 and 2366

Table of Contents

1.	COVERAGE UNDER THIS GENERAL PERMIT	1
1.1.	Permit Area	1
1.2.	Discharges Covered by this Permit	1
1.2.1.	Stormwater discharges associated with construction activities	1
1.2.2.	Stormwater discharges associated with construction support activities	1
1.2.3.	Non-stormwater discharges authorized by this permit	
1.2.4.	Other NPDES-permitted discharges	2
1.3.	Limitations on Coverage	2
1.4.	Obtaining Permit Coverage	4
1.4.1.	Notice of Intent (NOI)	4
1.4.2.	Stormwater Pollution Prevention Plan (SWPPP)	5
1.4.3.	Permit application fees	
1.4.4.	Submittal of a copy of the NOC and NOT to the local MS4	
1.4.5.	Permit Coverage through Qualifying Local Program	6
1.5.	Effective Date of Coverage	6
1.5.1.	Notice of Coverage (NOC)	
1.5.2.	Permit tracking numbers	
2.	NOTICE OF INTENT (NOI) REQUIREMENTS	7
2.1.	Who Must Submit an NOI?	7
2.2.	Typical Construction Site Operators	8
2.2.1.	Owner/Developer	
2.2.2.	Commercial builders	
2.2.3.	Contractors	8
2.3.	Responsibilities of Operators	8
2.3.1.	Permittee(s) with design control (owner/developer)	9
2.3.2.	Permittee(s) with day-to-day operational control (contractor – secondary	
	permittee)	9
2.4.	NOI Submittal	10
2.4.1.	Existing site	
2.4.2.	Application for new permit coverage	
2.4.3.	New operator	
2.4.4.	Late NOIs	11
2.5.	Who Must Sign the NOI?	11
2.6	NOI Form	11

2.6.1.	Contents of the NOI form	11
2.6.2.	Construction site map	11
2.6.3.	Application completeness	12
2.7.	Where to Submit the NOI, SWPPP and Permitting Fee?	12
2.8.	List of the TDEC Environmental Field Offices (EFOs) and	
	Corresponding Counties	12
3.	STORMWATER POLLUTION PREVENTION PLAN (SWPPP)	
	REQUIREMENTS	13
3.1.	The General Purpose of the SWPPP	
3.1.1.	Registered engineer or landscape architect requirement	
3.1.2.	Site Assessment	14
3.2.	SWPPP Preparation and Compliance	15
3.2.1.	Existing site	15
3.2.2.	New site	15
3.3.	Signature Requirements, Plan Review and Making Plans Available	15
3.3.1.	Signature Requirements for a SWPPP	
3.3.2.	SWPPP Review	
3.3.3.	Making plans available	
3.4.	Keeping Plans Current	
3.4.1.	SWPPP modifications	
3.5.	Components of the SWPPP	
3.5.1.	Site description	
3.5.2.	Description of stormwater runoff controls	
3.5.3.	Erosion prevention and sediment controls	
3.5.4. 3.5.5.	Stormwater management	
3.5.5. 3.5.6.	Other items needing control	
3.5.7.	Maintenance	
3.5.7.	Inspections	
3.5.9.	Pollution prevention measures for non-stormwater discharges	25
3.5.10.	Documentation of permit eligibility related to Total Maximum Daily Loads	23
0.0110.	(TMDL)	25
4.	CONSTRUCTION AND DEVELOPMENT EFFLUENT GUIDELINES	25
4.1.	Non-Numeric Effluent Limitations	25
4.1.1.	Erosion Prevention and Sediment Controls	
4.1.2.	Buffer zone requirements	
4.1.3.	Soil stabilization	
4.1.4.	Dewatering	
4.1.5.	Pollution prevention measures	
4.1.6.	Prohibited discharges	
4.1.7.	Surface outlets	28

5.	SPECIAL CONDITIONS, MANAGEMENT PRACTICES, AND OTHER NON-NUMERIC LIMITATIONS	28
5.1.	Releases in Excess of Reportable Quantities	
5.2.	Spills	29
5.3.	Discharge Compliance with State Water Quality Standards	29
5.3.1. 5.3.2.	Violation of Water Quality Standards	29
5.4. 5.4.1.	Discharges into Impaired or Exceptional Tennessee Waters Additional SWPPP/BMP Requirements for discharges into impaired or exceptional TN Waters	
5.4.2.	Buffer zone requirements for discharges into impaired or exceptional TN	
	waters	
5.4.3.	Pre-Approved sites	32
6.	RETENTION, ACCESSIBILITY AND SUBMISSION OF RECORDS	32
6.1.	Documents	32
6.2.	Accessibility and Retention of Records	32
6.2.1.	Posting information at the construction site	33
6.3.	Electronic Submission of NOIs, NOTs and Reports	33
7.	STANDARD PERMIT CONDITIONS	33
7.1.	Duty to Comply	33
7.1.1.	Permittee's duty to comply	
7.1.2.	Penalties for violations of permit conditions	
7.1.3. 7.1.4.	Civil and criminal liabilityLiability under state law	
7.2.	Continuation of the Expired General Permit	
7.3.	Need to Halt or Reduce Activity Not a Defense	
7.4.	Duty to Mitigate	35
7.5.	Duty to Provide Information	35
7.6.	Other Information	35
7.7.	Signatory Requirements	35
7.7.1.	Signatory requirements for a Notice of Intent (NOI)	36
7.7.2.	Signatory requirements for reports and other items	
7.7.3.	Duly authorized representative	
7.7.4.	Changes to authorization	
7.7.5. 7.7.6.	Signatory requirements for primary permittees	
7.7.0. 7.8.	Penalties for Falsification of Reports	
7.9.	Oil and Hazardous Substance Liability	

7.10.	Property Rights	38
7.11.	Severability	38
7.12.	Requiring an Individual Permit	38
7.12.1. 7.12.2.	Director can require a site to obtain an individual permit Permittee may request individual permit instead of coverage under this general permit	38
7.12.3.	Individual permit terminates general permit	
7.13.	Other, Non-Stormwater, Program Requirements	39
7.14.	Proper Operation and Maintenance	40
7.15.	Inspection and Entry	40
7.16.	Permit Actions	40
8.	REQUIREMENTS FOR TERMINATION OF COVERAGE	40
8.1.	Termination of Developer and Builder Coverage	40
8.1.1. 8.1.2.	Termination process for primary permittees	
8.2.	Termination of Builder and Contractor Coverage	42
8.2.1.	Termination process for secondary permittees	42
8.3.	NOT certification	42
8.4.	Where to Submit a Notice of Termination (NOT)?	42
9.	AQUATIC RESOURCE ALTERATION PERMITS (ARAP)	42
10.	DEFINITIONS	43
11.	LIST OF ACRONYMS	50
	APPENDIX A – Notice of Intent (NOI) Form APPENDIX B – Notice of Termination (NOT) Form APPENDIX C – Inspection Report Form APPENDIX D – Stormwater Monitoring Report Form	

1. COVERAGE UNDER THIS GENERAL PERMIT

1.1. Permit Area

This construction general permit (CGP) covers all areas of the State of Tennessee.

1.2. Discharges Covered by this Permit

1.2.1. Stormwater discharges associated with construction activities

This permit authorizes point source discharges of stormwater from construction activities including clearing, grading, filling and excavating (including borrow pits and stockpile/material storage areas containing erodible material), or other similar construction activities that result in the disturbance of one acre or more of total land area. Projects or developments of less than one acre of land disturbance are required to obtain authorization under this permit if the construction activities at the site are part of a larger common plan of development or sale that comprise at least one acre of land disturbance. One or more site operators must maintain coverage under this permit for all portions of a site that have not been finally stabilized.

Projects or developments of less than one acre of total land disturbance may also be required to obtain authorization under this permit if:

- a) the director has determined that the stormwater discharge from a site is causing, contributing to, or is likely to contribute to a violation of a state water quality standard;
- b) the director has determined that the stormwater discharge is, or is likely to be a significant contributor of pollutants to waters of the state, or
- c) changes in state or federal rules require sites of less than one acre that are not part of a larger common plan of development or sale to obtain a stormwater permit.

Note: Any discharge of stormwater or other fluid to an improved sinkhole or other injection well, as defined, must be authorized by permit or rule as a Class V underground injection well under the provisions of TDEC Rules, Chapter 1200-4-6.

1.2.2. Stormwater discharges associated with construction support activities

This permit also authorizes stormwater discharges from support activities associated with a permitted construction site (e.g., concrete or asphalt batch plants, equipment staging yards, material storage areas, excavated material disposal areas, borrow areas) provided all of the following are met:

- a) the support activity is primarily related to a construction site that is covered under this general permit;
- b) the operator of the support activity is the same as the operator of the construction site;
- c) the support activity is not a commercial operation serving multiple unrelated construction projects by different operators;
- d) the support activity does not operate beyond the completion of the construction activity of the last construction project it supports; and

e) support activities are identified in the Notice of Intent (NOI) and the Stormwater Pollution Prevention Plan (SWPPP). The appropriate erosion prevention and sediment controls and measures applicable to the support activity shall be described in a comprehensive SWPPP covering the discharges from the support activity areas.

TDOT projects shall be addressed in the <u>Waste and Borrow Manual</u> per the <u>Statewide</u> <u>Stormwater Management Plan (SSWMP)</u>. Stormwater discharges associated with support activities that have been issued a separate individual permit or an alternative general permit are not authorized by this general permit. This permit does not authorize any process wastewater discharges from support activities. Process wastewater discharges from support activities must be authorized by an individual permit or other appropriate general permit.

1.2.3. Non-stormwater discharges authorized by this permit

The following non-stormwater discharges from active construction sites are authorized by this permit provided the non-stormwater component of the discharge is in compliance with section 3.5.9 below (*Pollution prevention measures for non-stormwater discharges*):

- a) dewatering of work areas of collected stormwater and ground water (filtering or chemical treatment may be necessary prior to discharge);
- b) waters used to wash vehicles (of dust and soil, not process materials such as oils, asphalt or concrete) where detergents are not used and detention and/or filtering is provided before the water leaves site;
- c) water used to control dust in accordance with section 3.5.5 below;
- d) potable water sources including waterline flushings from which chlorine has been removed to the maximum extent practicable;
- e) routine external building washdown that does not use detergents or other chemicals;
- f) uncontaminated groundwater or spring water; and
- g) foundation or footing drains where flows are not contaminated with pollutants (process materials such as solvents, heavy metals, etc.).

All non-stormwater discharges authorized by this permit must be free of sediment or other solids and must not cause erosion of soil or the stream bank, or result in sediment impacts to the receiving stream.

1.2.4. Other NPDES-permitted discharges

Discharges of stormwater or wastewater authorized by and in compliance with a different NPDES permit (other than this permit) may be mixed with discharges authorized by this permit.

1.3. Limitations on Coverage

Except for discharges from support activities, as described in section 1.2.2 above and certain non-stormwater discharges listed in section 1.2.3 above, all discharges covered by this permit shall be composed entirely of stormwater. This permit does <u>not</u> authorize the following discharges:

a) <u>Post-Construction Discharges (Permanent Stormwater Management)</u> - Stormwater discharges associated with construction activity that originate from the construction site

- after construction activities have been completed, the site has undergone final stabilization, and the coverage under this permit has been terminated.
- b) <u>Discharges Mixed with Non-Stormwater</u> Discharges that are mixed with sources of non-stormwater, other than discharges which are identified in section 1.2.4 above (*Other NPDES-permitted discharges*) and in compliance with section 3.5.9 below (*Pollution prevention measures for non-stormwater discharges*) of this permit.
- c) <u>Discharges Covered by Another Permit</u> Stormwater discharges associated with construction activity that have been issued an individual permit in accordance with subpart 7.12 below (*Requiring an Individual Permit*).
- d) <u>Discharges Threatening Water Quality</u> Stormwater discharges from construction sites, that the director determines will cause, have the reasonable potential to cause, or contribute to violations of water quality standards. Where such determination has been made, the discharger will be notified by the director in writing that an individual permit application is necessary as described in subpart 7.12 below (*Requiring an Individual Permit*). However, the division may authorize coverage under this permit after appropriate controls and implementation procedures have been included in the <u>SWPPP</u> that are designed to bring the discharge into compliance with water quality standards.
- e) <u>Discharges into Impaired Streams</u> This permit does not authorize discharges that would add loadings of a pollutant that is identified as causing or contributing to the impairment of a water body on the list of impaired waters. Impaired waters means any segment of surface waters that has been identified by the division as failing to support its designated classified uses. Compliance with the additional requirements set forth in sub-part 5.4 is not considered as contributing to loadings to impaired waters or degradation unless the division determines upon review of the SWPPP that there is a reason to limit coverage as set forth in paragraph d) above and the SWPPP cannot be modified to bring the site into compliance.
- f) <u>Discharges into Outstanding National Resource Waters</u> The director shall not grant coverage under this permit for discharges into waters that are designated by the Water Quality Control Board as Outstanding National Resource Waters (ONRWs). Designation of ONRWs are made according to TDEC Rules, <u>Chapter 1200-4-3-.06</u>.
- g) <u>Discharges into Exceptional Quality Waters</u> The director shall not grant coverage under this permit for potential discharges of pollutants which would cause degradation to waters designated by TDEC as exceptional quality waters (see sub-part 5.4 (Discharges into Impaired or Exceptional Tennessee Waters for additional permit requirements). Compliance with the additional requirements set forth in sub-part 5.4 is not considered as contributing to loadings to exceptional quality waters or degradation unless the division determines upon review of the SWPPP that there is a reason to limit coverage as set forth in paragraph d) above and the SWPPP cannot be modified to bring the site into compliance. Identification of exceptional quality waters is made according to TDEC Rules, Chapter 1200-4-3-.06.
- h) <u>Discharges Not Protective of Federal or State listed Threatened and Endangered Species, Species Deemed in Need of Management or Special Concern Species</u> Stormwater discharges and stormwater discharge-related activities that are not protective of legally protected listed or proposed threatened or endangered aquatic fauna or flora (or species proposed for such protection) in the receiving stream(s); or discharges or activities that would result in a "take" of a state or federal listed endangered or threatened aquatic or wildlife species deemed in need of management or special concern species, or such species' habitat. If the division finds that stormwater discharges or stormwater related activities are likely to result in any of the above effects, the director will deny the

- coverage under this general permit unless and until project plans are changed to adequately protect the species.
- i) <u>Discharges from a New or Proposed Mining Operation</u> This permit does not cover discharges from a new or proposed mining operation.
- j) <u>Discharges Negatively Affecting a Property on the National Historic Register</u> -Stormwater discharges that would negatively affect a property that is listed or is eligible for listing in the <u>National Historic Register</u> maintained by the Secretary of Interior.
- k) Discharging into Receiving Waters With an Approved Total Maximum Daily Load Analysis - Discharges of pollutants of concern to waters for which there is an EPAapproved total maximum daily load (TMDL) for the same pollutant are not covered by this permit unless measures or controls that are consistent with the assumptions and requirements of such TMDL are incorporated into the SWPPP. If a specific wasteload allocation has been established that would apply to the discharge, that allocation must be incorporated into the SWPPP and steps necessary to meet that allocation must be implemented. In a situation where an EPA-approved or established TMDL has specified a general wasteload allocation applicable to construction stormwater discharges, but no specific requirements for construction sites have been identified, the permittee should consult with the division to confirm that adherence to a SWPPP that meets the requirements of this permit will be consistent with the approved TMDL. Where an EPAapproved or established TMDL has not specified a wasteload allocation applicable to construction stormwater discharges, but has not specifically excluded these discharges, adherence to a SWPPP that meets the requirements of the CGP will generally be assumed to be consistent with the approved TMDL. If the EPA-approved or established TMDL specifically precludes construction stormwater discharges, the operator is not eligible for coverage under the CGP.

1.4. Obtaining Permit Coverage

Submitting a complete NOI, a SWPPP and an appropriate permitting application fee are required to obtain coverage under this general permit. Requesting coverage under this permit means that an applicant has obtained and examined a copy of this permit, and thereby acknowledges applicant's claim of ability to comply with permit terms and conditions. Upon completing NOI review, the division will:

- a) issue a notice of coverage (NOC) to the operator identified as a primary permittee on the NOI form (see subpart 1.5 below *Effective Date of Coverage*); or
- b) notify the applicant of needed changes to their NOI submittal (see section 2.6.3 below *Application completeness*); or
- c) deny coverage under this general permit (see subpart 7.12 below *Requiring an Individual Permit*).

1.4.1. Notice of Intent (NOI)

Operators wishing to obtain coverage under this permit must submit a completed NOI in accordance with requirements of part 2 below, using the NOI form provided in Appendix A of this permit (or a copy thereof). The division will review NOIs for completeness and accuracy and, when deemed necessary, investigate the proposed project for potential impacts to the waters of the state.

1.4.2. Stormwater Pollution Prevention Plan (SWPPP)

Operators wishing to obtain coverage under this permit must develop and submit a site-specific SWPPP with the NOI. The initial, comprehensive SWPPP, developed and submitted by the site-wide permittee (typically owner/developer who applied for coverage at project commencement¹), should address all construction-related activities from the date construction commences to the date of termination of permit coverage, to the maximum extent practicable. The SWPPP must be developed, implemented and updated according to the requirements in part 3 below (SWPPP Requirements) and subpart 2.3 below (Responsibilities of Operators). The SWPPP must be implemented prior to commencement of construction activities.

If the initial, comprehensive SWPPP does not address all activities until final stabilization of the site, an updated SWPPP or addendums to the plan addressing all aspects of current site disturbance must be prepared. An active, updated SWPPP must be in place for all disturbed portions of a site until each portion has been completed and finally stabilized.

Preparation and implementation of the comprehensive SWPPP may be a cooperative effort with all operators at a site. New operators with design and operational control of their portion of the construction site are expected to adopt, modify, update and implement a comprehensive SWPPP. Primary permittees at the site may develop a SWPPP addressing only their portion of the project, as long as the proposed Best Management Practices (BMPs) are compatible with the comprehensive SWPPP and complying with conditions of this general permit.

1.4.3. Permit application fees

The permit application fee should accompany the site-wide permittee's NOI form. The fee is based on the total acreage planned to be disturbed by an entire construction project for which the site-wide permittee is requesting coverage, including any associated construction support activities (see section 1.2.2 above). *The disturbed area* means the total area presented as part of the development (and/or of a larger common plan of development) subject to being cleared, graded, or excavated during the life of the development. The area cannot be limited to only the portion of the total area that the site-wide owner/developer initially disturbs through the process of various land clearing activities and/or in the construction of roadways, sewers and water utilities, stormwater drainage structures, etc., to make the property marketable. The site-wide owner/developer may present documentation of common areas in the project that will not be subject to disturbance at anytime during the life of the project and have these areas excluded from the fee calculation.

The application fees shall be as specified in the TDEC Rules, <u>Chapter 1200-4-11</u>. The application will be deemed incomplete until the appropriate application fee is paid in full. Checks for the appropriate fee should be made payable to "Treasurer, State of Tennessee." There is no additional fee for subsequent owner/operator to obtain permit coverage (see section 2.4.3 below - *New operator*), as long as the site-wide primary permittee has active permit coverage at the time of receipt of the subsequent operator's application, because the site-wide primary permittee paid the appropriate fee for the entire area of site disturbance. If a project was previously permitted, but permit coverage was terminated (see section 8.1.1 below - Termination process for primary permittees), and subsequent site disturbance or re-development occurs, the new operator must obtain coverage and pay the appropriate fee for the disturbed acreage.

¹ See sub-part 2.1 on page 7 for a definition of an site-wide permittee.

1.4.4. Submittal of a copy of the NOC and NOT to the local MS4

Permittees who discharge stormwater through an NPDES-permitted municipal separate storm sewer system (MS4) who are not exempted in section 1.4.5 below (*Permit Coverage through Qualifying Local Program*) must submit a courtesy copy of the notice of coverage (NOC), and at project completion, a copy of the signed notice of termination (NOT) to the MS4 upon their request. Permitting status of all permittees covered (or previously covered) under this general permit as well as the most current list of all MS4 permits is available at the division's DataViewer web site².

1.4.5. Permit Coverage through Qualifying Local Program

Coverage equivalent to coverage under this general permit may be obtained from a qualifying local erosion prevention and sediment control Municipal Separate Storm Sewer System (MS4) program. A qualifying local program (QLP) is a municipal stormwater program for stormwater discharges associated with construction activity that has been formally approved by the division. More information about Tennessee's QLP program and MS4 participants can be found at: http://tn.gov/environment/wpc/stormh2o/qlp.shtml.

If a construction site is within the jurisdiction of and has obtained a notice of coverage from a QLP, the operator of the construction activity is authorized to discharge stormwater associated with construction activity under this general permit without the submittal of an NOI to the division. The permittee is also not required to submit a SWPPP, a notice of termination or a permit fee to the division. At the time of issuance of this permit, there were no qualifying local erosion prevention and sediment control MS4 programs in Tennessee. Permitting of stormwater runoff from construction sites from federal or state agencies (including, but not limited to the Tennessee Department of Transportation (TDOT) and Tennessee Valley Authority (TVA)) and the local MS4 program itself will remain solely under the authority of TDEC.

The division may require any owner/developer or operator located within the jurisdiction of a QLP to obtain permit coverage directly from the division. The operator shall be notified in writing by the division that coverage by the QLP is no longer applicable, and how to obtain coverage under this permit.

1.5. Effective Date of Coverage

1.5.1. Notice of Coverage (NOC)

The NOC is a notice from the division to the primary permittee, which informs the primary permittee that the NOI, the SWPPP and the appropriate fee were received and accepted, and stormwater discharges from a specified area of a construction activity have been approved under this general permit. The permittee is authorized to discharge stormwater associated with construction activity as of the effective date listed on the NOC.

Assigning a permit tracking number by the division to a proposed discharge from a construction site does <u>not</u> confirm or imply an authorization to discharge under this permit. Correspondence

² http://www.tn.gov/environment/wpc/dataviewer/

with the permittee is maintained through the Site Owner or Developer listed in the NOI, not the optional contact or the secondary permittee.

If any <u>Aquatic Resource Alteration Permits</u> (ARAP) are required for a site in areas proposed for active construction, the NOC will not be issued until ARAP application(s) are submitted and deemed by TDEC to be complete. The treatment and disposal of wastewater (including, but not limited to sanitary wastewater) generated during and after the construction must be also addressed. The issuance of the NOC may be delayed until adequate wastewater treatment and accompanying permits are issued.

1.5.2. <u>Permit tracking numbers</u>

Construction sites covered under this permit will be assigned permit tracking numbers in the sequence TNR100001, TNR100002, etc. An operator presently permitted under a previous construction general permit shall be granted coverage under this new general permit. Permit tracking numbers assigned under a previous construction general permit will be retained (see section 2.4.1 below). An operator receiving new permit coverage will be assigned a new permit tracking number (see section 2.4.2 below).

2. NOTICE OF INTENT (NOI) REQUIREMENTS

2.1. Who Must Submit an NOI?

All site operators must submit an NOI form. "Operator" for the purpose of this permit and in the context of stormwater associated with construction activity means any person associated with a construction project who meets either or both of the following two criteria:

- a) The person has operational or design control over construction plans and specifications, including the ability to make modifications to those plans and specifications. This person is typically the owner or developer of the project or a portion of the project (e.g. subsequent builder), or the person that is the current land owner of the construction site. This person is considered the primary permittee; or
- b) The person has day-to-day operational control of those activities at a project which are necessary to ensure compliance with a SWPPP for the site or other permit conditions.
 This person is typically a contractor or a commercial builder who is hired by the primary permittee, and is considered a secondary permittee.

The site-wide permittee is the first primary permittee to apply for coverage at the site. There may be other primary permittees for a project, but there is only one site-wide permittee. Where there are multiple operators associated with the same project, all operators are required to obtain permit coverage. Once covered by a permit, all such operators are to be considered as copermittees if their involvement in the construction activities affects the same project site, and are held jointly and severally responsible for complying with the permit.

2.2. Typical Construction Site Operators

2.2.1. Owner/Developer

An owner or developer(s) of a project is a primary permittee. This person has operational or design control over construction plans and specifications, including the ability to make modifications to those plans and specifications. This person may include, but is not limited to a developer, landowner, realtor, commercial builder, homebuilder, etc. An owner or developer's responsibility to comply with requirements of this permit extends until permit coverage is terminated in accordance with requirements of part 8 below.

2.2.2. Commercial builders

A commercial builder can be a primary or secondary permittee at a construction site.

A commercial builder who purchases one or more lots from an owner/developer (site-wide permittee) for the purpose of constructing and selling a structure (e.g., residential house, non-residential structure, commercial building, industrial facility, etc.) and has design or operational control over construction plans and specifications is a primary permittee for that portion of the site. A commercial builder may also be hired by the end user (e.g., a lot owner who may not be a permittee). In either case the commercial builder is considered a new operator and must submit a new NOI following requirements in section 2.4.3 below.

The commercial builder may also be hired by the primary permittee or a lot owner to build a structure. In this case, the commercial builder signs the primary permittee's NOI and SWPPP as a contractor (see section 2.2.3 below) and is considered a secondary permittee.

2.2.3. Contractors

A contractor is considered a secondary permittee. This person has day-to-day operational control of those activities at a project which are necessary to ensure compliance with a SWPPP for the site or other permit conditions (e.g., contractor is authorized to direct workers at a site to carry out activities required by the SWPPP or comply with other permit conditions).

A contractor may be, but is not limited to a general contractor, grading contractor, erosion control contractor, sub-contractor responsible for any land disturbing activities and/or erosion prevention and sediment control (EPSC) implementation/maintenance, commercial builder hired by the owner/developer, etc. The contractor may need to include in their contract with the party that hired them specific details for the contractor's responsibilities concerning EPSC measures. This includes the ability of the contractor to make EPSC modifications. The contractor should sign the NOI and SWPPP associated with the construction project at which they will be an operator.

2.3. Responsibilities of Operators

A permittee may meet one or more of the operational control components in the definition of "operator" found in subpart 2.1 above. Either section 2.3.1 or 2.3.2 below, or both, will apply depending on the type of operational control exerted by an individual permittee.

2.3.1. Permittee(s) with design control (owner/developer)

Permittee(s) with <u>design</u> control (i.e., operational control over construction plans and specifications) at the construction site, including the ability to make modifications to those plans and specifications (e.g., owner/developer) must:

- a) Ensure the project specifications they develop meet the minimum requirements of part 3 below (stormwater pollution prevention plan SWPPP) and all other applicable conditions:
- b) Ensure that the SWPPP indicates the areas of the project where they have design control (including the ability to make modifications in specifications), and ensure all other permittees implementing and maintaining portions of the SWPPP impacted by any changes they make to the plan are notified of such modifications in a timely manner;
- c) Ensure that all common facilities (i.e., sediment treatment basin and drainage structures) that are necessary for the prevention of erosion or control of sediment are maintained and effective until all construction is complete and all disturbed areas in the entire project are stabilized, unless permit coverage has been obtained and responsibility has been taken over by a new (replacement) owner/operator.
- d) If parties with <u>day-to-day operational control</u> of the construction site have not been identified at the time the comprehensive <u>SWPPP</u> is initially developed, the permittee with design control shall be considered to be the responsible person until such time the supplemental NOI is submitted, identifying the new <u>operator(s)</u> (see section 2.4.3 below). These new <u>operators</u> (e.g., general contractor, utilities contractors, subcontractors, erosion control contractors, hired commercial builders) are considered secondary permittees. The <u>SWPPP</u> must be updated to reflect the addition of new <u>operators</u> as needed to reflect operational or design control.
- e) Ensure that all operators on the site have permit coverage, if required, and are complying with the SWPPP.

2.3.2. Permittee(s) with day-to-day operational control (contractor – secondary permittee)

Permittee(s) with <u>day-to-day operational control</u> of those activities at a project which are necessary to ensure compliance with the <u>SWPPP</u> for the site or other permit conditions (e.g., general contractor, utilities contractors, sub-contractors, erosion control contractors, hired commercial builders) must:

- a) Ensure that the SWPPP for portions of the project where they are operators meets the minimum requirements of part 3 below (SWPPP Requirements) and identifies the parties responsible for implementation of control measures identified in the plan;
- b) Ensure that the SWPPP indicates areas of the project where they have operational control over day-to-day activities;
- c) Ensure that measures in the SWPPP are adequate to prevent erosion and control any sediment that may result from their earth disturbing activity;
- d) Permittees with operational control over only a <u>portion</u> of a larger construction project are responsible for compliance with all applicable terms and conditions of this permit as it relates to their activities on their portion of the construction site. This includes, but is not limited to, implementation of <u>Best Management Practices (BMPs)</u> and other controls required by the <u>SWPPP</u>. Permittees shall ensure either directly or through coordination with other permittees, that their activities do not render another person's pollution control ineffective. All permittees must implement their portions of a comprehensive <u>SWPPP</u>.

2.4. NOI Submittal

2.4.1. Existing site

An operator presently permitted under the 2005 construction general permit shall be granted coverage under this new general permit. There will be no additional fees associated with an extension of coverage for existing sites under the new permit. The division may, at its discretion, require permittees to confirm their intent to be covered under this new general permit following its effective date through submission of an updated NOI. Should the confirmation be required and is not received, coverage under the new general permit will be terminated. Should a site with terminated coverage be unstable or construction continues, a new NOI, SWPPP and an appropriate fee must be submitted.

2.4.2. Application for new permit coverage

Except as provided in section 2.4.3 below, operators must submit a complete NOI, SWPPP and an appropriate fee in accordance with the requirements described in subpart 1.4 above. The complete application should be submitted at least 30 days prior to commencement of construction activities. The permittee is authorized to discharge stormwater associated with construction activity as of the effective date listed on the NOC. The land disturbing activities shall not start until a NOC is prepared and written approval by the division staff is obtained according to subpart 1.5 above.

2.4.3. New operator

For stormwater discharges from construction sites or portions of the sites where the operator changes (new owner), or projects where an operator is added (new contractor) after the initial NOI and comprehensive SWPPP have been submitted, the supplemental (submitted by a new contractor) or additional (submitted by a new owner) NOI should be submitted as soon as practicable, and always before the new operator commences work at the site. The supplemental NOI must reference the project name and tracking number assigned to the primary permittee's NOI.

If the site under the control of the new owner is inactive and all areas disturbed are completely stabilized, the NOI may not need to be submitted immediately upon assuming operational control. However, the division should be notified if a new operator obtains operational control at a site, but commencement of construction under the direction of the operator at the site is going to be delayed.

If upon the sale or transfer of the site's ownership does not change the signatory requirements for the NOI (see section 7.7.1 below), but the site's owner or developer's company name has changed, a new, updated NOI should be submitted to the division within 30 days of the name change. If the new operator agrees to comply with an existing comprehensive SWPPP already implemented at the site, a copy of the supplemental or modified SWPPP does not have to be submitted with the NOI. There will be no additional fees associated with the sale or transfer of ownership for existing permitted sites.

If the transfer of ownership is due to foreclosure or a permittee filing for bankruptcy proceedings, the new owner (including but not limited to a lending institution) must obtain permit coverage if the property is inactive, but is not stabilized sufficiently. If the property is sufficiently stabilized permit coverage may not be necessary, unless and until construction activity at the site resumes.

2.4.4. Late NOIs

Dischargers are not prohibited from submitting late NOIs. When a late NOI is submitted, and if the division authorizes coverage under this permit, such authorization is only for future discharges; any prior, unpermitted, discharges or permit noncompliances are subject to penalties as described in section 7.1.2 below.

2.5. Who Must Sign the NOI?

All construction site operators as defined in subsection 2.2 above (*Typical Construction Site Operators*) must sign the NOI form. Signatory requirements for a NOI are described in section 7.7.1 below. All signatures must be original. An NOI that does not bear an original signature will be deemed incomplete. The division recommends that signatures be in blue ink.

2.6. NOI Form

2.6.1. Contents of the NOI form

NOI for construction projects shall be submitted on the form provided in Appendix A of this permit, or on a copy thereof. This form and its instructions set forth the required content of the NOI. The NOI form must be filled in completely. If sections of the NOI are left blank, a narrative explaining the omission must be provided as an attachment.

Owners, developers and all contractors that meet the definition of the operator in subsection 2.2 above (*Typical Construction Site Operators*) shall apply for permit coverage on the same NOI, insofar as possible. The NOI is designed for more than one contractor (secondary permittee). The division may accept separate NOI forms from different operators for the same construction site when warranted.

After permit coverage has been granted to the primary permittee, any subsequent NOI submittals must include the site's previously assigned permit tracking number and the project name. The comprehensive site-specific SWPPP shall be prepared in accordance with the requirements of part 3 below, and must be submitted with the NOI unless the NOI being submitted is to only add a contractor (secondary permittee) to an existing coverage.

2.6.2. Construction site map

An excerpt (8 ½" by 11" or 11" by 17") from the appropriate 7.5 minute <u>United States</u> <u>Geological Survey</u> (USGS) topographic map, with the proposed construction site centered, must be included with the NOI. The entire proposed construction area must be clearly identified (outlined) on this map. The total area to be disturbed (in acres) should be included on the map. The map should outline the boundaries of projects, developments and the construction site in relation to major roads, streams or other landmarks. All outfalls where runoff will leave the property should be identified. Stream(s) receiving the discharge, and storm sewer system(s)

conveying the discharge from all site outfalls should be clearly identified and marked on the map. The map should also list and indicate the location of EPSCs that will be used at the construction site. NOIs for linear projects must specify the location of each end of the construction area and all areas to be disturbed. Commercial builders that develop separate SWPPPs that cover only their portion of the project shall also submit a site or plat map that clearly indicates the lots which they purchased and for which they are applying for permit coverage and the location of EPSCs that will be used at each lot.

2.6.3. <u>Application completeness</u>

Based on a review of the NOI or other available information, the division shall:

- 1. prepare a notice of coverage (NOC) for the construction site (see subpart 1.5 above); or
- 2. prepare a deficiency letter stating additional information must be provided before the NOC can be issued; or
- 3. deny coverage under this general permit and require the discharger to obtain coverage under an individual NPDES permit (see subpart 7.12 below).

2.7. Where to Submit the NOI, SWPPP and Permitting Fee?

The applicant shall submit the NOI, SWPPP and permitting fee to the appropriate TDEC Environmental Field Office (EFO) for the county(ies) where the construction activity is located and where stormwater discharges enters waters of the state. If a site straddles a county line of counties that are in areas of different EFOs, the operators shall send NOIs to each EFO. The permitting fee should be submitted to the EFO that provides coverage for the majority of the proposed construction activity.

A list of counties and the corresponding EFOs is provided in subpart 2.8 below. The division's Nashville Central Office will serve as a processing office for NOIs submitted by federal or state agencies (including, but not limited to the Tennessee Department of Transportation (TDOT), Tennessee Valley Authority (TVA) and the local MS4 programs).

2.8. List of the TDEC Environmental Field Offices (EFOs) and Corresponding Counties

EFO Name	List of Counties
<u>Chattanooga</u>	Bledsoe, Bradley, Grundy, Hamilton, Marion, McMinn, Meigs, Polk, Rhea, Sequatchie
<u>Columbia</u>	Bedford, Coffee, Franklin, Giles, Hickman, Lawrence, Lewis, Lincoln, Marshall, Maury,
	Moore, Perry, Wayne
<u>Cookeville</u>	Cannon, Clay, Cumberland, De Kalb, Fentress, Jackson, Macon, Overton, Pickett,
	Putnam, Smith, Van Buren, Warren, White
<u>Jackson</u>	Benton, Carroll, Chester, Crockett, Decatur, Dyer, Gibson, Hardeman, Hardin,
	Haywood, Henderson, Henry, Lake, Lauderdale, Madison, McNairy, Obion, Weakley
Johnson City	Carter, Greene, Hancock, Hawkins, Johnson, Sullivan, Unicoi, Washington
<u>Knoxville</u>	Anderson, Blount, Campbell, Claiborne, Cocke, Grainger, Hamblen, Jefferson, Knox,
	Loudon, Monroe, Morgan, Roane, Scott, Sevier, Union
<u>Memphis</u>	Fayette, Shelby, Tipton
<u>Nashville</u>	Cheatham, Davidson, Dickson, Houston, Humphreys, Montgomery, Robertson,
	Rutherford, Stewart, Sumner, Trousdale, Williamson, Wilson

TDEC may be reached by telephone at the toll-free number 1-888-891-8332 (TDEC). Local EFOs may be reached directly when calling this number from the construction site, using a land line.

3. STORMWATER POLLUTION PREVENTION PLAN (SWPPP) REQUIREMENTS

3.1. The General Purpose of the SWPPP

A comprehensive SWPPP must be prepared and submitted along with the NOI as required in section 1.4.2 above. The primary permittee must implement the SWPPP as written from commencement of construction activity until final stabilization is complete, or until the permittee does not have design or operational control of any portion of the construction site. Requirements for termination of site coverage are provided in part 8 below.

A site-specific SWPPP must be developed for each construction project or site covered by this permit. The design, inspection and maintenance of Best Management Practices (BMPs) described in SWPPP must be prepared in accordance with good engineering practices. At a minimum, BMPs shall be consistent with the requirements and recommendations contained in the current edition of the Tennessee Erosion and Sediment Control Handbook (the handbook). The handbook is designed to provide information to planners, developers, engineers, and contractors on the proper selection, installation, and maintenance of BMPs. This permit allows the use of innovative or alternative BMPs, whose performance has been documented to be equivalent or superior to conventional BMPs as certified by the SWPPP designer.

Once a definable area has been finally stabilized, the permittee may identify this area on the site-specific SWPPP. No further SWPPP or inspection requirements apply to that portion of the site (e.g., earth-disturbing activities around one of three buildings in a complex are done and the area is finally stabilized, one mile of a roadway or pipeline project is done and finally stabilized, etc).

For more effective coordination of BMPs a cooperative effort by the different operators at a site to prepare and participate in a comprehensive SWPPP is expected. Primary permittees at a site may develop separate SWPPPs that cover only their portion of the project. In instances where there is more than one SWPPP for a site, the permittees must ensure the stormwater discharge controls and other measures are compatible with one another and do not prevent another operator from complying with permit conditions. The comprehensive SWPPP developed and submitted by the primary permittee must assign responsibilities to subsequent (secondary) permittees and coordinate all BMPs at the construction site. Assignment and coordination can be done by name or by job title.

3.1.1. Registered engineer or landscape architect requirement

The narrative portion of the SWPPP may be prepared by an individual that has a working knowledge of erosion prevention and sediment controls, such as a Certified Professional in Erosion and Sediment Control (CPESC) or a person that successfully completed the "Level II Design Principles for Erosion Prevention and Sediment Control for Construction Sites" course. Plans and specifications for any building or structure, including the design of sediment basins or other sediment controls involving structural, hydraulic, hydrologic or other engineering calculations shall be prepared by a licensed professional engineer or landscape architect and

stamped and certified in accordance with the <u>Tennessee Code Annotated</u>, Title 62, Chapter 2 (see part 10 below) and the rules of the <u>Tennessee Board of Architectural and Engineering Examiners</u>. Engineering design of sediment basins and other sediment controls must be included in <u>SWPPPs</u> for construction sites involving drainage to an outfall totaling 10 or more acres (see subsection 3.5.3.3 below) or 5 or more acres if draining to an impaired or exceptional quality waters (see subsection 5.4.1 below).

3.1.2. Site Assessment

Quality assurance of erosion prevention and sediment controls shall be done by performing site assessment at a construction site. The site assessment shall be conducted at each outfall involving drainage totaling 10 or more acres (see subsection 3.5.3.3 below) or 5 or more acres if draining to an impaired or exceptional quality waters (see subsection 5.4.1 below), within a month of construction commencing at each portion of the site that drains the qualifying acreage of such portion of the site. The site assessment shall be performed by individuals with following qualifications:

- a licensed professional engineer or landscape architect;
- a Certified Professional in Erosion and Sediment Control (CPESC) or
- a person that successfully completed the "<u>Level II Design Principles for Erosion</u> Prevention and Sediment Control for Construction Sites" course.

As a minimum, site assessment should be performed to verify the installation, functionality and performance of the EPSC measures described in the SWPPP. The site assessment should be performed with the inspector (as defined in part 10 below – Definitions), and should include a review and update (if applicable) of the SWPPP. Modifications of plans and specifications for any building or structure, including the design of sediment basins or other sediment controls involving structural, hydraulic, hydrologic or other engineering calculations shall be prepared by a licensed professional engineer or landscape architect and stamped and certified in accordance with the Tennessee Code Annotated, Title 62, Chapter 2 (see part 10 below) and the rules of the Tennessee Board of Architectural and Engineering Examiners.

The site assessment findings shall be documented and the documentation kept with the SWPPP at the site. At a minimum, the documentation shall include information included in the inspection form provided in Appendix C of this permit. The documentation must contain the printed name and signature of the individual performing the site assessment and the following certification:

"I certify under penalty of law that this report and all attachments are, to the best of my knowledge and belief, true, accurate, and complete. I am aware that there are significant penalties for submitting false information, including the possibility of fine and imprisonment for knowing violations."

The site assessment can take the place of one of the twice weekly inspections requirement from subsection 3.5.8.2 below.

The division may require additional site assessment(s) to be performed if site inspection by division's personnel reveals site conditions that have potential of causing pollution to the waters of the state.

3.2. SWPPP Preparation and Compliance

3.2.1. Existing site

Operator(s) of an existing site presently permitted under the division's previous construction general permit shall maintain full compliance with the current SWPPP. The current SWPPP should be modified, if necessary, to meet requirements of this new general permit, and the SWPPP changes implemented no later than 12 months following the new permit effective date (Error! Reference source not found.), excluding the buffer zone requirements as stated in section 4.1.2 below. The permittee shall make the updated SWPPP available for the division's review upon request.

3.2.2. New site

For construction stormwater discharges not authorized under an NPDES permit as of the effective date of this permit, a SWPPP that meets the requirements of subpart 3.5 below of this permit shall be prepared and submitted along with the NOI and an appropriate fee for coverage under this permit.

3.3. Signature Requirements, Plan Review and Making Plans Available

3.3.1. Signature Requirements for a SWPPP

The SWPPP shall be signed by the operator(s) in accordance with subpart 7.7 below, and if applicable, certified according to requirements in section 3.1.1 above. All signatures must be original. A SWPPP that does not bear an original signature will be deemed incomplete. The division recommends that signatures be in blue ink.

3.3.2. <u>SWPPP Review</u>

The permittee shall make updated plans and inspection reports available upon request to the director, local agency approving erosion prevention and sediment control plan, grading plans, land disturbance plans, or stormwater management plans, or the operator of an MS4.

3.3.3. Making plans available

A copy of the SWPPP shall be retained on-site at the location which generates the stormwater discharge in accordance with part 6 below of this permit. If the site is inactive or does not have an onsite location adequate to store the SWPPP, the location of the SWPPP, along with a contact phone number, shall be posted on-site. If the SWPPP is located offsite, reasonable local access to the plan, during normal working hours, must be provided.

3.4. Keeping Plans Current

3.4.1. **SWPPP** modifications

The permittee must modify and update the SWPPP if any of the following are met:

- a) whenever there is a change in the scope of the project, which would be expected to have a significant effect on the discharge of pollutants to the waters of the state and which has not otherwise been addressed in the SWPPP. If applicable, the SWPPP must be modified or updated whenever there is a change in chemical treatment methods, including the use of different treatment chemical, different dosage or application rate, or different area of application;
- b) whenever inspections or investigations by site operators, local, state or federal officials indicate the SWPPP is proving ineffective in eliminating or significantly minimizing pollutants from sources identified under section 3.5.2 below of this permit, or is otherwise not achieving the general objectives of controlling pollutants in stormwater discharges associated with construction activity. Where local, state or federal officials determine that the SWPPP is ineffective in eliminating or significantly minimizing pollutant sources, a copy of any correspondence to that effect must be retained in the SWPPP:
- c) to identify any new operator (typically contractor and/or subcontractor) as needed to reflect operational or design control that will implement a measure of the SWPPP (see subparts 2.1 and 2.2 above for further description of which operators must be identified);
 and
- d) to include measures necessary to prevent a negative impact to legally protected state or federally listed fauna or flora (or species proposed for such protection – see subpart 1.3 above). Amendments to the SWPPP may be reviewed by the division, a local MS4, the EPA or an authorized regulatory agency; and
- e) a TMDL is developed for the receiving waters for a pollutant of concern (siltation and/or habitat alteration).

3.5. Components of the SWPPP

The SWPPP shall include the following items, as described in sections 3.5.1 to 3.5.10 below: site description, description of stormwater runoff controls, erosion prevention and sediment controls, stormwater management, description of other items needing control, approved local government sediment and erosion control requirements, maintenance, inspections, pollution prevention measures for non-stormwater discharges, and documentation of permit eligibility related to Total Maximum Daily Loads (TMDL). The SWPPP must:

- a) identify all potential sources of pollution which are likely to affect the quality of stormwater discharges from the construction site;
- b) describe practices to be used to reduce pollutants in stormwater discharges from the construction site; and
- c) assure compliance with the terms and conditions of this permit.

3.5.1. <u>Site description</u>

Each plan shall provide a description of pollutant sources and other information as indicated below:

- a) a description of all construction activities at the site (not just grading and street construction);
- b) the intended sequence of major activities which disturb soils for major portions of the site (e.g., grubbing, excavation, grading, utilities and infrastructure installation, etc.);
- c) estimates of the total area of the site and the total area that is expected to be disturbed by excavation, grading, filling, or other construction activities;
- d) a description of the topography of the site including an estimation of the percent slope and the variation in percent slope found on the site; such estimation should be on a basis of a drainage area serving each outfall, rather than an entire project;
- e) any data describing the soil (data may be referenced or summarized) and how the soil type will dictate the needed control measures and how the soil may affect the expected quality of runoff from the site;
- f) an estimate of the runoff coefficient of the site after construction activities are completed and how the runoff will be handled to prevent erosion at the permanent outfall and receiving stream, as well as the estimate of the percentage of impervious area before and after construction:
- g) an erosion prevention and sediment control plan of the site with the proposed construction area clearly outlined. The plan should indicate the boundaries of the permitted area, drainage patterns and approximate slopes anticipated after major grading activities, areas of soil disturbance, an outline of areas which are not to be disturbed, the location of major structural and nonstructural controls identified in the SWPPP, the location of areas where stabilization practices are expected to occur, surface waters including wetlands, sinkholes, and careful identification on the site plan of outfall points intended for coverage under the general permit for stormwater discharges from the site. The erosion control plan must meet requirements stated in section 3.5.2 below;
- h) a description of any discharge associated with industrial activity other than construction stormwater that originates on site and the location of that activity and its permit number;
- identification of any stream or wetland on or adjacent to the project, a description of any anticipated alteration of these waters and the permit number or the tracking number of the <u>Aquatic Resources Alteration Permit</u> (ARAP) or Section 401 Certification issued for the alteration;
- j) the name of the receiving water(s), and approximate size and location of affected wetland acreage at the site;
- k) if applicable, clearly identify and outline the buffer zones established to protect waters of the state located within the boundaries of the project;
- some construction projects, such as residential or commercial subdivisions and/or developments or industrial parks are subdivided. Subdivided lots are sometimes sold to new owners prior to completion of construction. The site-wide developer/owner must describe EPSC measures implemented at those lots. Once the property is sold, the new operator must obtain coverage under this permit;
- m) for projects of more than 50 acres, the construction phases must be described (see subsection 3.5.3.1 below); and
- n) if only a portion of the total acreage of the construction site is to be disturbed, then the protections employed to limit the disturbance must be discussed, i.e., caution fence, stream side buffer zones, etc. Limits of disturbance shall be clearly marked in the

SWPPP and areas to be undisturbed clearly marked in the field before construction activities begin.

3.5.2. <u>Description of stormwater runoff controls</u>

The SWPPP shall include a description of appropriate erosion prevention and sediment controls and other Best Management Practices (BMPs) that will be implemented at the construction site. The SWPPP must clearly describe each major activity which disturbs soils for major portions of the site (e.g., grubbing, excavation, grading, utilities and infrastructure installation, etc.):

- a) appropriate control measures and the general timing for the measures to be implemented during construction activities; and
- b) which permittee is responsible for implementation of which controls.

The SWPPP must include erosion prevention and sediment control (EPSC) plans showing the approximate location of each control measure along with a description of the timing during the construction process for implementing each measure (e.g., prior to the start of earth disturbance, as the slopes are altered and after major grading is finished). The different stages of construction (initial/major grading, installation of infrastructure, final contours, etc.) and the erosion preventions and sediment control measures that will be utilized during each stage should be depicted on multiple plan sheets (see paragraphs below). Half sheets are acceptable. One sheet showing all EPSCs that will be used during the life of the multi-phase project implementing different EPSC controls at each stage will not be considered complete.

For site disturbances less than 5 acres, at least two separate EPSC plan sheets shall be developed. At least two stages shall be identified, with associated EPSC measures addressed. The plan stages shall be addressed separately in plan sheets, with each stage reflecting the conditions and EPSC measures necessary to manage stormwater runoff, erosion and sediment during the initial land disturbance (initial grading) and the conditions and EPSC measures necessary to manage stormwater, erosion and sediment at final grading.

For site disturbances more than 5 acres, at least 3 separate EPSC plan sheets shall be developed. Three stages shall be identified. The first plan sheet should reflect the conditions and EPSC measures necessary to manage stormwater runoff, during the initial land disturbance (initial grading). The second plan sheet shall reflect the conditions and the EPSC measures necessary to manage stormwater runoff from interim land disturbance activities. The third plan sheet shall reflect the conditions and EPSC measures necessary to manage stormwater runoff, erosion and sediment at final grading.

The description and implementation of controls shall address the following minimum components, as described in sections 3.5.3, 3.5.4 and 3.5.5 below. Additional controls may be necessary to comply with section 5.3.2 below.

3.5.3. <u>Erosion prevention and sediment controls</u>

3.5.3.1. General criteria and requirements

a) The construction-phase erosion prevention controls shall be designed to eliminate (or minimize if complete elimination is not possible) the dislodging and suspension of soil in

- water. Sediment controls shall be designed to retain mobilized sediment on site to the maximum extent practicable.
- b) The design, inspection and maintenance of Best Management Practices (BMPs) described in SWPPP must be prepared in accordance with good engineering practices and, at a minimum, shall be consistent with the requirements and recommendations contained in the current edition of the Tennessee Erosion and Sediment Control Handbook. In addition, all control measures must be properly selected, installed, and maintained in accordance with the manufacturer's specifications (where applicable). All control measures selected must be able to slow runoff so that rill and gully formation is prevented. When steep slopes and/or fine particle soils are present at the site, additional physical or chemical treatment of stormwater runoff may be required. Proposed physical and/or chemical treatment must be researched and applied according to the manufacturer's guidelines and fully described in the SWPPP. If periodic inspections or other information indicates a control has been used inappropriately, or incorrectly, the permittee must replace or modify the control for relevant site situations.
- c) If permanent or temporary vegetation is to be used as a control measure, then the timing of the planting of the vegetation cover must be discussed in the SWPPP. Planning for planting cover vegetation during winter months or dry months should be avoided.
- d) If sediment escapes the permitted area, off-site accumulations of sediment that have not reached a stream must be removed at a frequency sufficient to minimize offsite impacts (e.g., fugitive sediment that has escaped the construction site and has collected in a street must be removed so that it is not subsequently washed into storm sewers and streams by the next rain and/or so that it does not pose a safety hazard to users of public streets). Permittees shall not initiate remediation/restoration of a stream without consulting the division first. This permit does not authorize access to private property. Arrangements concerning removal of sediment on adjoining property must be settled by the permittee with the adjoining landowner.
- e) Sediment should be removed from sediment traps, silt fences, sedimentation ponds, and other sediment controls as recommended in the <u>Tennessee Erosion and Sediment Control Handbook</u>, and must be removed when design capacity has been reduced by 50%.
- f) Litter, construction debris, and construction chemicals exposed to stormwater shall be picked up prior to anticipated storm events or before being carried off of the site by wind (e.g., forecasted by local weather reports), or otherwise prevented from becoming a pollutant source for stormwater discharges (e.g., screening outfalls, daily pick-up, etc.). After use, materials used for erosion prevention and sediment control (such as silt fence) should be removed or otherwise prevented from becoming a pollutant source for stormwater discharges.
- g) Erodible material storage areas (including but not limited to overburden and stockpiles of soil etc.) and borrow pits used primarily for the permitted project and which are contiguous to the site are considered a part of the site and shall be identified on the NOI, addressed in the SWPPP and included in the fee calculation. TDOT projects shall be addressed in the Waste and Borrow Manual per the Statewide Stormwater Management Plan (SSWMP).
- h) Pre-construction vegetative ground cover shall not be destroyed, removed or disturbed more than 15 days prior to grading or earth moving unless the area is seeded and/or mulched or other temporary cover is installed.
- i) Clearing and grubbing must be held to the minimum necessary for grading and equipment operation. Existing vegetation at the site should be preserved to the maximum extent practicable.

- j) Construction must be sequenced to minimize the exposure time of graded or denuded areas.
- k) Construction phasing is required on all projects regardless of size as a major practice for minimizing erosion and limiting sedimentation. Construction must be phased to keep the total disturbed area less than 50 acres at any one time. Areas of the completed phase must be stabilized within 15 days (see subsection 3.5.3.2 below). No more than 50 acres of active soil disturbance is allowed at any time during the construction project. This includes off-site borrow or disposal areas that meet the conditions of section 1.2.2 above of this general permit.

The 50 acre limitation does not apply to linear construction projects (such as roadway, pipeline, and other infrastructure construction activities) if the following conditions are met:

- Where no one area of active soil disturbance is greater than 50 acres and the various areas of disturbance have distinct receiving waters; or
- Where contiguous disturbances amount to greater than 50 acres, but no one distinct water is receiving run off from more than 50 disturbed acres; or
- With the department's written concurrence, where more than 50 acres of disturbance is to occur and where one receiving water will receive run-off from more than 50 acres; or
- Where no one area of active soil disturbance is greater than 50 acres and the various areas of disturbance are more than 5 miles apart.

In order for a linear project to take advantage of the 50 acre rule exemption outlined in this paragraph, the contractor shall conduct monthly site assessments as described in section 3.1.2 above until the site is permanently stabilized.

- Erosion prevention and sediment control measures must be in place and functional before earth moving operations begin, and must be constructed and maintained throughout the construction period. Temporary measures may be removed at the beginning of the workday, but must be replaced at the end of the workday.
- m) The following records shall be maintained on or near site: the dates when major grading activities occur; the dates when construction activities temporarily or permanently cease on a portion of the site; the dates when stabilization measures are initiated; inspection records and rainfall records.
- n) Off-site vehicle tracking of sediments and the generation of dust shall be minimized. A stabilized construction access (a point of entrance/exit to a construction site) shall be described and implemented, as needed, to reduce the tracking of mud and dirt onto public roads by construction vehicles.
- o) Permittees shall maintain a rain gauge and daily rainfall records at the site, or use a reference site for a record of daily amount of precipitation.

3.5.3.2. Stabilization practices

The SWPPP shall include a description of interim and permanent stabilization practices, including site-specific scheduling of the implementation of the practices. Site plans should ensure that existing vegetation is preserved where attainable and that disturbed portions of the site are stabilized. Site plans should comply with buffer zone requirements (see sections 4.1.2

and 5.4.2 below), if applicable, in which construction activities, borrow and/or fill are prohibited. Stabilization practices may include: temporary seeding, permanent seeding, mulching, geotextiles, sod stabilization, vegetative buffer strips, protection of trees, preservation of mature vegetation, and other appropriate measures. Use of impervious surfaces for final stabilization in lieu of a permanent vegetative cover should be avoided where practicable. No stabilization, erosion prevention and sediment control measures are to be installed in a stream without obtaining a Section 404 permit and an <u>Aquatic Resources Alteration Permit</u> (ARAP), if such permits are required and appropriate.

Stabilization measures shall be initiated as soon as possible in portions of the site where construction activities have temporarily or permanently ceased. Temporary or permanent soil stabilization at the construction site (or a phase of the project) must be completed no later than 15 days after the construction activity in that portion of the site has temporarily or permanently ceased. In the following situations, temporary stabilization measures are not required:

- a) where the initiation of stabilization measures is precluded by snow cover or frozen ground conditions or adverse soggy ground conditions, stabilization measures shall be initiated as soon as practicable; or
- b) where construction activity on a portion of the site is temporarily ceased, and earth disturbing activities will be resumed within 15 days.

Steep slopes shall be temporarily stabilized not later than 7 days after construction activity on the slope has temporarily or permanently ceased.

Permanent stabilization with perennial vegetation (using native herbaceous and woody plants where practicable) or other permanently stable, non-eroding surface shall replace any temporary measures as soon as practicable. Unpacked gravel containing fines (silt and clay sized particles) or crusher runs will not be considered a non-eroding surface.

3.5.3.3. Structural practices

The SWPPP shall include a description of structural practices to divert flows from exposed soils, store flows or otherwise limit runoff and discharge of pollutants from exposed areas of the site. Such practices may include silt fences, earth dikes, drainage swales, sediment traps, check dams, subsurface drains, pipe slope drains, level spreaders, storm drain inlet protection, rock outlet protection, reinforced soil retaining systems, gabions, and temporary or permanent sediment basins. Structural controls shall not be placed in streams or wetlands except as authorized by a section 404 permit and/or Aquatic Resources Alteration Permit (ARAP).

Erosion prevention and sediment control measures must be prepared in accordance with good engineering practices and the latest edition of the <u>Tennessee Erosion and Sediment Control Handbook</u>. In addition, erosion prevention and sediment controls shall be designed to minimize erosion and maximize sediment removal resulting from a 2-year, 24-hour storm (the design storm – see part 10 below: "2-year and 5-year design storm depths and intensities"), as a minimum, either from total rainfall in the designated period or the equivalent intensity as specified on the following website http://hdsc.nws.noaa.gov/hdsc/pfds/orb/tn pfds.html. When clay and other fine particle soils are present at the construction site, chemical treatment may be used to minimize amount of sediment being discharged.

For an on-site outfall which receives drainage from 10 or more acres, a minimum sediment basin volume that will provide treatment for a calculated volume of runoff from a 2 year, 24 hour storm and runoff from each acre drained, or equivalent control measures as specified in the Tennessee Erosion and Sediment Control Handbook, shall be provided until final stabilization of the site. A drainage area of 10 or more acres includes both disturbed and undisturbed portions of the site or areas adjacent to the site, all draining through the common outfall. Where an equivalent control measure is substituted for a sediment retention basin, the equivalency must be justified to the division. Runoff from any undisturbed acreage should be diverted around the disturbed area and the sediment basin. Diverted runoff can be omitted from the volume calculation. Sediment storage expected from the disturbed areas must be included.

All calculations of drainage areas, runoff coefficients and basin volumes must be provided in the SWPPP. The discharge structure from a sediment basin must be designed to retain sediment during the lower flows. Muddy water to be pumped from excavation and work areas must be held in settling basins or filtered or chemically treated prior to its discharge into surface waters. Water must be discharged through a pipe, well-grassed or lined channel or other equivalent means so that the discharge does not cause erosion and sedimentation. Discharged water must not cause an objectionable color contrast with the receiving stream.

3.5.4. Stormwater management

The SWPPP shall include a description of any measures that will be installed during the construction process to control pollutants in stormwater discharges that will occur <u>after</u> construction operations have been completed.

For projects discharging to waters considered impaired by sediment or habitat alteration due to in-channel erosion, the SWPPP shall include a description of measures that will be installed during the construction process to control pollutants and any increase in the volume of stormwater discharges that will occur after construction operations have been completed. For steep slope sites, the SWPPP shall also include a description of measures that will be installed to dissipate the volume and energy of the stormwater runoff to pre-development levels.

This permit only addresses the installation of stormwater management measures, and not the ultimate operation and maintenance of such structures after the construction activities have been completed, the site has undergone final stabilization, and the permit coverage has been terminated. Permittees are only responsible for the installation and maintenance of stormwater management measures prior to final stabilization of the site, and are not responsible for maintenance after stormwater discharges associated with construction activity have been eliminated from the site. All permittees are encouraged to limit the amount of post construction runoff, if not required by local building regulations or local MS4 program requirements, in order to minimize in-stream channel erosion in the receiving stream.

Construction stormwater runoff management practices may include: stormwater detention structures (including ponds with a permanent pool); stormwater retention structures; flow attenuation by use of open vegetated swales and natural depressions; infiltration of runoff onsite; and sequential systems (which combine several practices).

Velocity dissipation devices shall be placed at discharge locations and along the length of any outfall channel to provide a non-erosive velocity flow from the structure to the receiving stream so that the natural physical and biological characteristics and functions of the stream are

maintained and protected (e.g., there should be no significant changes in the hydrological regime of the receiving water). The SWPPP shall include an explanation of the technical basis used to select the velocity dissipation devices to control pollution where flows exceed pre-development levels. The Tennessee Erosion and Sediment Control Handbook provides measures that can be incorporated into the design or implemented on site to decrease erosive velocities. An Aquatic Resources Alteration Permit (ARAP) may be required if such velocity dissipation devices installed would alter the receiving stream and/or its banks.

3.5.5. Other items needing control

- a) No solid materials, including building materials, shall be placed in waters of the state, except as authorized by a section 404 permit and/or <u>Aquatic Resources Alteration Permit</u> (ARAP)(see part 9 below).
- b) For installation of any waste disposal systems on site, or sanitary sewer or septic system, the SWPPP shall identify these systems and provide for the necessary EPSC controls. Permittees must also comply with applicable state and/or local waste disposal, sanitary sewer or septic system regulations for such systems to the extent these are located within the permitted area.
- c) The SWPPP shall include a description of construction and waste materials expected to be stored on-site. The SWPPP shall also include a description of controls used to reduce pollutants from materials stored on site, including storage practices to minimize exposure of the materials to stormwater, and spill prevention and response.
- d) A description of stormwater sources from areas other than construction and a description of controls and measures that will be implemented at those sites.
- e) A description of measures necessary to prevent "taking" of legally protected state or federal listed threatened or endangered aquatic fauna and/or critical habitat (if applicable). The permittee must describe and implement such measures to maintain eligibility for coverage under this permit.

3.5.6. Approved local government sediment and erosion control requirements

Permittees must comply with any additional erosion prevention, sediment controls and stormwater management measures required by a local municipality or permitted MS4 program.

3.5.7. Maintenance

The SWPPP shall describe procedures to ensure that vegetation, erosion and sediment control measures, buffer zones, and other protective measures identified in the site plan are kept in good and effective operating condition. Maintenance needs identified in inspections or by other means shall be accomplished before the next storm event, but in no case more than 7 days after the need is identified.

3.5.8. <u>Inspections</u>

3.5.8.1. Inspector training and certification

Inspectors performing the required twice weekly inspections must have an active certification by completing the "<u>Fundamentals of Erosion Prevention and Sediment Control Level I</u>" course. A copy of the certification or training record for inspector certification should be kept on site.

3.5.8.2. Schedule of inspections

- a) Inspections described in paragraphs b, c and d below, shall be performed at least twice every calendar week. Inspections shall be performed at least 72 hours apart. Where sites or portion(s) of construction sites have been temporarily stabilized, or runoff is unlikely due to winter conditions (e.g., site covered with snow or ice) or due to extreme drought, such inspection only has to be conducted once per month until thawing or precipitation results in runoff or construction activity resumes. Inspection requirements do not apply to definable areas that have been finally stabilized, as described in subpart 3.1 above. Written notification of the intent to change the inspection frequency and the justification for such request must be submitted to the local Environmental Field Office, or the division's Nashville Central Office for projects of the Tennessee Department of Transportation (TDOT) and the Tennessee Valley Authority (TVA). Should the division discover that monthly inspections of the site are not appropriate due to insufficient stabilization measures or otherwise, twice weekly inspections shall resume. The division may inspect the site to confirm or deny the notification to conduct monthly inspections.
- b) Qualified personnel, as defined in section 3.5.8.1 above (provided by the permittee or cooperatively by multiple permittees) shall inspect disturbed areas of the construction site that have not been finally stabilized, areas used for storage of materials that are exposed to precipitation, structural control measures, locations where vehicles enter or exit the site, and each outfall.
- c) Disturbed areas and areas used for storage of materials that are exposed to precipitation shall be inspected for evidence of, or the potential for, pollutants entering the site's drainage system. Erosion prevention and sediment control measures shall be observed to ensure that they are operating correctly.
- d) Outfall points (where discharges leave the site and/or enter waters of the state) shall be inspected to determine whether erosion prevention and sediment control measures are effective in preventing significant impacts to receiving waters. Where discharge locations are inaccessible, nearby downstream locations shall be inspected. Locations where vehicles enter or exit the site shall be inspected for evidence of offsite sediment tracking.
- e) Based on the results of the inspection, any inadequate control measures or control measures in disrepair shall be replaced or modified, or repaired as necessary, before the next rain event, but in no case more than 7 days after the need is identified.
- f) Based on the results of the inspection, the site description identified in the SWPPP in accordance with section 3.5.1 above and pollution prevention measures identified in the SWPPP in accordance with section 3.5.2 above shall be revised as appropriate, but in no case later than 7 days following the inspection. Such modifications shall provide for timely implementation of any changes to the SWPPP, but in no case later than 14 days following the inspection.
- g) All inspections shall be documented on the Construction Stormwater Inspection Certification form provided in Appendix C of this permit for all construction sites. An alternative inspection form may be used as long as the form contents and the inspection certification language are, at a minimum, equivalent to the division's form (Appendix C) and the permittee has obtained a written approval from the division to use the alternative form. Inspection documentation will be maintained on site and made available to the division upon request. Inspection reports must be submitted to the division within 10 days of the request. If the division requests the Construction Stormwater Inspection Certification form to be submitted, the submitted form must contain the printed name and

- signature of the trained certified inspector and the person who meets the signatory requirements of section 7.7.2 below of this permit.
- h) Trained certified inspectors shall complete inspection documentation to the best of their ability. Falsifying inspection records or other documentation or failure to complete inspection documentation shall result in a violation of this permit and any other applicable acts or rules.
- i) Subsequent operator(s) (primary permittees) who have obtained coverage under this permit should conduct twice weekly inspections, unless their portion(s) of the site has been temporarily stabilized, or runoff is unlikely due to winter conditions or due to extreme drought as stated in paragraph a) above. The primary permittee (such as a developer) is no longer required to conduct inspections of portions of the site that are covered by a subsequent primary permittee (such as a home builder).

3.5.9. Pollution prevention measures for non-stormwater discharges

Sources of non-stormwater listed in section 1.2.3 above of this permit that are combined with stormwater discharges associated with construction activity must be identified in the SWPPP. The plan shall identify and ensure the implementation of appropriate pollution prevention measures for the non-stormwater component(s) of the discharge. Any non-stormwater must be discharged through stable discharge structures. Estimated volume of the non-stormwater component(s) of the discharge must be included in the design of all impacted control measures.

3.5.10. Documentation of permit eligibility related to Total Maximum Daily Loads (TMDL)

The SWPPP must include documentation supporting a determination of permit eligibility with regard to waters that have an approved TMDL for a pollutant of concern, including:

- a) identification of whether the discharge is identified, either specifically or generally, in an approved TMDL and any associated wasteload allocations, site-specific requirements, and assumptions identified for the construction stormwater discharge;
- b) summaries of consultation with the division on consistency of SWPPP conditions with the approved TMDL, and
- c) measures taken to ensure that the discharge of TMDL identified pollutants from the site is consistent with the assumptions and requirements of the approved TMDL, including any specific wasteload allocation that has been established that would apply to the construction stormwater discharge.

4. CONSTRUCTION AND DEVELOPMENT EFFLUENT GUIDELINES

4.1. Non-Numeric Effluent Limitations

Any point source authorized by this general permit must achieve, at a minimum, the effluent limitations representing the degree of effluent reduction attainable by application of best practicable control technology (BPT) currently available and is described in sections 4.1.1 through 4.1.7 below.

4.1.1. Erosion Prevention and Sediment Controls

Design, install and maintain effective erosion prevention and sediment controls to minimize the discharge of pollutants. At a minimum, such controls must be designed, installed and maintained to:

- (1) Control stormwater volume and velocity within the site to minimize soil erosion;
- (2) Control stormwater discharges, including both peak flow rates and total stormwater volume, to minimize erosion at outlets and to minimize downstream channel and streambank erosion;
- (3) Minimize the amount of soil exposed during construction activity;
- (4) Minimize the disturbance of steep slopes;
- (5) Eliminate (or minimize if complete elimination is not possible) sediment discharges from the site. The design, installation and maintenance of erosion prevention and sediment controls must address factors such as the design storm (see sub-section 3.5.3.3 above) and soil characteristics, including the range of soil particle sizes expected to be present on the site;
- (6) Provide and maintain natural buffers around surface waters, direct stormwater to vegetated areas to increase sediment removal and maximize stormwater infiltration, unless infeasible (see section 4.1.2 below); and
- (7) Minimize soil compaction and, unless infeasible, preserve topsoil.

4.1.2. Buffer zone requirements

Buffer zone requirements in this section apply to all streams adjacent to construction sites, with an exception for streams designated as impaired or Exceptional Tennessee waters (see section 5.4.2 below). A 30-foot natural riparian buffer zone adjacent to all streams at the construction site shall be preserved, to the maximum extent practicable, during construction activities at the site. The water quality buffer zone is required to protect waters of the state (e.g., perennial and intermittent streams, rivers, lakes, wetlands) located within or immediately adjacent to the boundaries of the project, as identified using methodology from Standard Operating Procedures for Hydrologic Determinations (see rules to implement a certification program for Qualified Hydrologic Professionals, TN Rules Chapter 0400-40-17). Buffer zones are not primary sediment control measures and should not be relied on as such. Rehabilitation and enhancement of a natural buffer zone is allowed, if necessary, for improvement of its effectiveness of protection of the waters of the state. The buffer zone requirement only applies to new construction sites, as described in section 2.4.2 above.

The riparian buffer zone should be preserved between the top of stream bank and the disturbed construction area. The 30-feet criterion for the width of the buffer zone can be established on an average width basis at a project, as long as the minimum width of the buffer zone is more than 15 feet at any measured location.

Every attempt should be made for construction activities not to take place within the buffer zone. BMPs providing equivalent protection to a receiving stream as a natural riparian zone may be used at a construction site. Such equivalent BMPs shall be designed to be as effective in protecting the receiving stream from effects of stormwater runoff as a natural riparian zone. A justification for use and a design of equivalent BMPs shall be included in the SWPPP. Such equivalent BMPs are expected to be routinely used at construction projects typically located adjacent to surface waters. These projects include, but are not limited to: sewer line construction,

roadway construction, utility line or equipment installation, greenway construction, construction of a permanent outfall or a velocity dissipating structure, etc.

This requirement does not apply to any valid <u>Aquatic Resources Alteration Permit</u> (ARAP), or equivalent permits issued by federal authorities. Additional <u>buffer zone</u> requirements may be established by the local <u>MS4</u> program.

4.1.2.1. Buffer zone exemption based on existing uses

Buffer zones as described in section 4.1.2 above shall not be required to portions of the buffer where certain land uses exist and are to remain in place according to the following:

- A use shall be considered existing if it was present within the buffer zone as of the date of
 the Notice of Intent for coverage under the CGP. Existing uses shall include, but not be
 limited to, buildings, parking lots, roadways, utility lines and on-site sanitary sewage
 systems. Only the portion of the buffer zone that contains the footprint of the existing land
 use is exempt from buffer zones. Activities necessary to maintain uses are allowed provided
 that no additional vegetation is removed from the buffer zone.
- 2. If an area with an existing land use is proposed to be converted to another use or the impervious surfaces located within the buffer area are being removed buffer zone requirements shall apply.

4.1.2.2. Pre-Approved Sites

Construction activity at sites that have been pre-approved before February 1, 2010, are exempt from the buffer requirements of section 4.1.2 above. Evidence of pre-approval for highway projects shall be a final right-of-way plan and for other construction projects, the final design drawings with attached dated, written approval by the local, state or federal agency with authority to approve such design drawings for construction.

4.1.3. <u>Soil stabilization</u>

Stabilization of disturbed areas must, at a minimum, be initiated immediately whenever any clearing, grading, excavating or other earth disturbing activities have temporarily or permanently ceased on any portion of the site, and will not resume for a period exceeding 14 calendar days. Soil stabilization (temporary or permanent) of those of disturbed areas must be completed as soon as possible, but not later than 14 days after the construction activity in that portion of the site has temporarily or permanently ceased. In arid, semiarid, and drought-stricken areas where initiating vegetative stabilization measures immediately is infeasible, alternative stabilization measures (such as, but not limited to: properly anchored mulch, soil binders, matting) must be employed.

4.1.4. Dewatering

Discharges from dewatering activities, including discharges from dewatering of trenches and excavations, are prohibited unless managed by appropriate controls. Appropriate controls include, but are not limited to: weir tank, dewatering tank, gravity bag filter, sand media particulate filter, pressurized bag filter, cartridge filter or other control units providing the level of treatment necessary to comply with permit requirements.

4.1.5. Pollution prevention measures

The permittee must design, install, implement, and maintain effective pollution prevention measures to minimize the discharge of pollutants. At a minimum, such measures must be designed, installed, implemented and maintained to:

- (1) Minimize the discharge of pollutants from equipment and vehicle washing, wheel wash water, and other wash waters. Wash waters must be treated in a sediment basin or alternative control that provides equivalent or better treatment prior to discharge;
- (2) Minimize the exposure of building materials, building products, construction wastes, trash, landscape materials, fertilizers, pesticides, herbicides, detergents, sanitary waste and other materials present on the site to precipitation and to stormwater; and
- (3) Minimize the discharge of pollutants from spills and leaks and implement chemical spill and leak prevention and response procedures.

4.1.6. Prohibited discharges

The following discharges are prohibited:

- (1) Wastewater from washout of concrete, unless managed by an appropriate control;
- (2) Wastewater from washout and cleanout of stucco, paint, form release oils, curing compounds and other construction materials;
- (3) Fuels, oils, or other pollutants used in vehicle and equipment operation and maintenance; and
- (4) Soaps or solvents used in vehicle and equipment washing.

4.1.7. <u>Surface outlets</u>

When discharging from basins and impoundments, utilize outlet structures that only withdraw water from near the surface of the basin or impoundment, unless infeasible.

5. SPECIAL CONDITIONS, MANAGEMENT PRACTICES, AND OTHER NON-NUMERIC LIMITATIONS

5.1. Releases in Excess of Reportable Quantities

The discharge of hazardous substances or oil in the stormwater discharge(s) from a facility shall be prevented or minimized in accordance with the applicable stormwater pollution prevention plan for the facility. This permit does not relieve the permittee of the reporting requirements of 40 CFR 117 and 40 CFR 302. Where a release containing a hazardous substance in an amount

equal to or in excess of a reportable quantity established under either 40 CFR 117 or 40 CFR 302 occurs during a 24 hour period:

- a) the permittee is required to notify the National Response Center (NRC) (800-424-8802) and the Tennessee Emergency Management Agency (emergencies: 800-262-3300; non-emergencies: 800-262-3400) in accordance with the requirements of 40 CFR 117 or 40 CFR 302 as soon as he or she has knowledge of the discharge;
- b) the permittee shall submit, within 14 days of knowledge of the release, a written description of: the release (including the type and estimate of the amount of material released), the date that such release occurred, the circumstances leading to the release, what actions were taken to mitigate effects of the release, and steps to be taken to minimize the chance of future occurrences, to the appropriate Environmental Field Office (see subpart 2.8 above); and
- c) the SWPPP required under part 3 above of this permit must be updated within 14 days of knowledge of the release: to provide a description of the release, the circumstances leading to the release, and the date of the release. This can be accomplished by including a copy of a written description of the release as described in the paragraph b) above. In addition, the SWPPP must be reviewed to identify measures to prevent the reoccurrence of such releases and to respond to such releases, and the plan must be modified where appropriate.

5.2. Spills

This permit does not authorize the discharge of hazardous substances or oil resulting from an onsite spill.

5.3. Discharge Compliance with State Water Quality Standards

5.3.1. <u>Violation of Water Quality Standards</u>

This permit does not authorize stormwater or other discharges that would result in a violation of a state water quality standard (the TDEC Rules, Chapters 1200-4-3, 1200-4-4). Such discharges constitute a violation of this permit.

Where a discharge is already authorized under this permit and the division determines the discharge to cause or contribute to the violation of applicable state water quality standards, the division will notify the operator of such violation(s). The permittee shall take all necessary actions to ensure future discharges do not cause or contribute to the violation of a water quality standard and shall document these actions in the SWPPP.

5.3.2. Discharge quality

- a) The construction activity shall be carried out in such a manner that will prevent violations of water quality criteria as stated in the TDEC Rules, <u>Chapter 1200-4-3-.03</u>. This includes but is not limited to the prevention of any discharge that causes a condition in which visible solids, bottom deposits, or turbidity impairs the usefulness of waters of the state for any of the uses designated for that water body by TDEC Rules, <u>Chapter 1200-4-4</u>. Construction activity carried out in the manner required by this permit shall be considered compliance with the TDEC Rules, <u>Chapter 1200-4-3-.03</u>.
- b) There shall be no distinctly visible floating scum, oil or other matter contained in the stormwater discharge.
- c) The stormwater discharge must not cause an objectionable color contrast in the receiving stream.
- d) The stormwater discharge must result in no materials in concentrations sufficient to be hazardous or otherwise detrimental to humans, livestock, wildlife, plant life, or fish and aquatic life in the receiving stream. This provision includes species covered under subpart 1.3 above.

5.4. Discharges into Impaired or Exceptional Tennessee Waters

5.4.1. Additional SWPPP/BMP Requirements for discharges into impaired or exceptional TN Waters

Discharges that would add loadings of a pollutant that is identified as causing or contributing to an impairment of a water body on the list of impaired waters, or which would cause degradation to waters designated by TDEC as Exceptional Tennessee waters are <u>not</u> authorized by this permit (see subpart 1.3 above). To be eligible to obtain and maintain coverage under this permit, the operator must satisfy, at a minimum, the following additional requirements for discharges into waters impaired by siltation (or discharges upstream of such waters and because of the proximity to the impaired segment and the nature of the discharge is likely to contribute pollutants of concern in amounts measurable in the impaired segment that may affect the impaired waters) and for discharges to waters identified by TDEC as Exceptional Tennessee waters (or discharges upstream of such waters and because of the proximity to the exceptional segment and the nature of the discharge is likely to contribute pollutants of concern in amounts measurable in the exceptional segment that may affect the Exceptional Tennessee waters):

- a) The SWPPP must certify that erosion prevention and sediment controls used at the site are designed to control storm runoff generated by a 5-year, 24-hour storm event (the design storm see part 10 below: "2-year and 5-year design storm depths and intensities"), as a minimum, either from total rainfall in the designated period or the equivalent intensity as specified on the following website http://hdsc.nws.noaa.gov/hdsc/pfds/orb/tn_pfds.html. When clay and other fine particle soils are found on sites, additional physical or chemical treatment of stormwater runoff may be used.
- b) The SWPPP must be prepared by a person who, at a minimum, has completed the department's <u>Level II Design Principles for Erosion Prevention and Sediment Control for Construction Sites</u> course. This requirement goes in effect 24 months following the new permit effective date. A copy of the certification or training record for inspector certification should be included with the SWPPP.

- c) The permittee shall perform inspections described in section 3.5.8 above at least twice every calendar week. Inspections shall be performed at least 72 hours apart.
- d) The permittee must certify on the form provided in Appendix C of this permit whether or not all planned and designed erosion prevention and sediment controls are installed and in working order. The form must contain the printed name and signature of the inspector and the certification must be executed by a person who meets the signatory requirements of section 7.7.2 below of this permit. The record of inspections must be kept at the construction site with a copy of the SWPPP. For record retention requirements, see part 6 below
- e) In the event the division finds that a discharger is complying with the SWPPP, but contributing to the impairment of receiving stream, then the discharger will be notified by the director in writing that the discharge is no longer eligible for coverage under the general permit. The permittee may update the SWPPP and implement the necessary changes designed to eliminate further impairment of the receiving stream. If the permittee does not implement the SWPPP changes within 7 days of receipt of notification, the permittee will be notified in writing that continued discharges must be covered by an individual permit (see subpart 7.12 below). To obtain the individual permit, the operator must file an individual permit application (EPA Forms 1 and 2F). The project must be stabilized immediately until the SWPPP is updated and the individual permit is issued. Only discharges from earth disturbing activities necessary for stabilization are authorized to continue until the individual permit is issued.
- f) For an on-site outfall in a drainage area of a total of 5 or more acres, a minimum temporary (or permanent) sediment basin volume that will provide treatment for a calculated volume of runoff from a 5 year, 24 hour storm and runoff from each acre drained, or equivalent control measures as specified in the Tennessee Erosion and Sediment Control Handbook, shall be provided until final stabilization of the site. A drainage area of 5 or more acres includes both disturbed and undisturbed portions of the site or areas adjacent to the site, all draining through the common outfall. Where an equivalent control measure is substituted for a sediment retention basin, the equivalency must be justified. Runoff from any undisturbed acreage should be diverted around the disturbed area and the sediment basin and, if so, can be omitted from the volume calculation. Sediment storage expected from the disturbed areas must be included and a marker installed signifying a cleanout need.
- g) The director may require revisions to the SWPPP necessary to prevent a negative impact to legally protected state or federally listed aquatic fauna, their habitat, or the receiving waters.

5.4.2. <u>Buffer zone requirements for discharges into impaired or exceptional TN waters</u>

For sites that contain and/or are adjacent to a receiving stream designated as impaired or Exceptional Tennessee waters a 60-foot natural riparian buffer zone adjacent to the receiving stream shall be preserved, to the maximum extent practicable, during construction activities at the site. The water quality buffer zone is required to protect waters of the state (e.g., perennial and intermittent streams, rivers, lakes, wetlands) located within or immediately adjacent to the boundaries of the project, as identified using methodology from Standard Operating Procedures for Hydrologic Determinations (see rules to implement a certification program for Qualified Hydrologic Professionals , TN Rules Chapter 0400-40-17). Buffer zones are not primary sediment control measures and should not be relied on as such. Rehabilitation and enhancement of a natural buffer zone is allowed, if necessary, for improvement of its effectiveness of

protection of the waters of the state. The buffer zone requirement only applies to new construction sites, as described in section 2.4.2 above.

The natural buffer zone should be established between the top of stream bank and the disturbed construction area. The 60-feet criterion for the width of the buffer zone can be established on an average width basis at a project, as long as the minimum width of the buffer zone is more than 30 feet at any measured location.

Every attempt should be made for construction activities not to take place within the buffer zone. BMPs providing equivalent protection to a receiving stream as a natural riparian zone may be used at a construction site. Such equivalent BMPs shall be designed to be as effective in protecting the receiving stream from effects of stormwater runoff as a natural buffer zone. A justification for use and a design of equivalent BMPs shall be included in the SWPPP. Such equivalent BMPs are expected to be routinely used at construction projects typically located adjacent to surface waters. These projects include, but are not limited to: sewer line construction, roadway construction, utility line or equipment installation, greenway construction, construction of a permanent outfall or a velocity dissipating structure, etc.

This requirement does not apply to an area that is being altered under the authorization of a valid Aquatic Resources Alteration Permit (ARAP), or equivalent permits issued by federal authorities. Additional natural buffer zone requirements may be established by the local MS4 program.

5.4.2.1. Buffer zone exemption based on existing uses

Buffer zones as described in section 5.4.2 above shall not be required to portions of the buffer where certain land uses exist and are to remain in place according to the following:

- 1. A use shall be considered existing if it was present within the buffer zone as of the date of the Notice of Intent for coverage under the CGP. Existing uses shall include, but not be limited to, buildings, parking lots, roadways, utility lines and on-site sanitary sewage systems. Only the portion of the buffer zone that contains the footprint of the existing land use is exempt from buffer zones. Activities necessary to maintain uses are allowed provided that no additional vegetation is removed from the buffer zone.
- 2. If an area with an existing land use is proposed to be converted to another use or the impervious surfaces located within the buffer area are being removed buffer zone requirements shall apply.

5.4.3. Pre-Approved sites

Construction activity at sites that have been pre-approved before June 16, 2005, are exempt from the design storm requirements of section 5.4.1 a) and e) above and the buffer requirements of section 5.4.2 above. Evidence of pre-approval for highway projects shall be a final right-of-way plan and for other construction projects, the final design drawings with attached dated, written approval by the local, state or federal agency with authority to approve such design drawings for construction.

6. RETENTION, ACCESSIBILITY AND SUBMISSION OF RECORDS

6.1. Documents

The permittee shall retain copies of stormwater pollution prevention plans and all reports required by this permit, and records of all data used to complete the NOI and the NOT to be covered by this permit, for a period of at least three years from the date the notice of termination is submitted. This period may be extended by written request of the director.

6.2. Accessibility and Retention of Records

The permittee shall retain a copy of the SWPPP required by this permit (including a copy of the permit) at the construction site (or other local location accessible to the director and the public) from the date construction commences to the date of termination of permit coverage. Permittees with day-to-day operational control over pollution prevention plan implementation shall have a copy of the SWPPP available at a central location onsite for the use of all operators and those identified as having responsibilities under the plan whenever they are on the construction site. Once coverage is terminated, the permittee shall maintain a copy of all records for a period of three years.

6.2.1. Posting information at the construction site

The permittee shall post a notice near the main entrance of the construction site accessible to the public with the following information:

- a) a copy of the NOC with the NPDES permit tracking number for the construction project;
- b) name, company name, E-mail address (if available), telephone number and address of the project site owner/operator or a local contact person;
- c) a brief description of the project; and
- d) the location of the SWPPP (see section 3.3.3 above).

The notice must be maintained in a legible condition. If posting this information near a main entrance is infeasible due to safety concerns, or not accessible to the public, the notice shall be posted in a local public building. If the construction project is a linear construction project (e.g., pipeline, highway, etc.), the notice must be placed in a publicly accessible location near where construction is actively underway and moved as necessary. This permit does not provide the public with any right to trespass on a construction site for any reason, including inspection of a site. This permit does not require that permittees allow members of the public access to a construction site.

The permittee shall also retain following items/information in an appropriate location on-site:

- a) a rain gauge;
- b) a copy of twice weekly inspection reports;
- c) a documentation of quality assurance site assessments, if applicable (see section 3.1.2 above); and
- d) a copy of the site inspector's <u>Fundamentals of Erosion Prevention and Sediment Control</u> Level 1 certification.

6.3. Electronic Submission of NOIs, NOTs and Reports

If the division notifies dischargers (directly by mail or E-mail, by public notice, or by making information available on the world wide web) of electronic forms or other report options that become available at a later date (e.g., electronic submission of forms), the operators may take advantage of those options to satisfy the NOI, NOT and other report notification requirements.

7. STANDARD PERMIT CONDITIONS

7.1. Duty to Comply

7.1.1. Permittee's duty to comply

The permittee must comply with all conditions of this permit. Any permit noncompliance constitutes a violation of the Tennessee Water Quality Control Act (TWQCA) and is grounds for enforcement action; for permit termination, revocation and reissuance, or modification; or for denial of a permit renewal application.

7.1.2. Penalties for violations of permit conditions

Pursuant to <u>T.C.A.</u> § 69-3-115 of The Tennessee Water Quality Control Act of 1977, as amended:

- a) any person who violates an effluent standard or limitation or a water quality standard established under this part (T.C.A. § 69-3-101, et. seq.); violates the terms or conditions of this permit; fails to complete a filing requirement; fails to allow or perform an entry, inspection, monitoring or reporting requirement; violates a final determination or order of the board, panel or commissioner; or violates any other provision of this part or any rule or regulation promulgated by the board, is subject to a civil penalty of up to ten thousand dollars (\$10,000) per day for each day during which the act or omission continues or occurs;
- b) any person unlawfully polluting the waters of the state or violating or failing, neglecting, or refusing to comply with any of the provisions of this part (T.C.A. § 69-3-101, et. seq.) commits a Class C misdemeanor. Each day upon which such violation occurs constitutes a separate offense;
- c) any person who willfully and knowingly falsifies any records, information, plans, specifications, or other data required by the board or the commissioner, or who willfully and knowingly pollutes the waters of the state, or willfully fails, neglects or refuses to comply with any of the provisions of this part (T.C.A. § 69-3-101, et. seq.) commits a Class E felony and shall be punished by a fine of not more than twenty-five thousand dollars (\$25,000) or incarceration, or both.

7.1.3. <u>Civil and criminal liability</u>

Nothing in this permit shall be construed to relieve the discharger from civil or criminal penalties for noncompliance. Notwithstanding this permit, the discharger shall remain liable for any damages sustained by the State of Tennessee, including but not limited to fish kills and losses of aquatic life and/or wildlife, as a result of the discharge to any surface or subsurface waters. Additionally, notwithstanding this permit, it shall be the responsibility of the discharger to

conduct stormwater discharge activities in a manner such that public or private nuisances or health hazards will not be created. Furthermore, nothing in this permit shall be construed to preclude the State of Tennessee from any legal action or relieve the discharger from any responsibilities, liabilities, or penalties established pursuant to any applicable state law or the Federal Water Pollution Control Act.

7.1.4. Liability under state law

Nothing in this permit shall be construed to preclude the institution of any legal action or relieve the permittee from any responsibilities, liabilities, or penalties established pursuant to any applicable local, state or federal law.

7.2. Continuation of the Expired General Permit

Permittees shall maintain coverage under this general permit until a new general permit is issued. Permittees who choose not to maintain coverage under the expired general permit, or are required to obtain an individual permit, must submit an application (U.S. EPA NPDES Forms 1 and 2F and any other applicable forms) at least 180 days prior to expiration of this general permit. Permittees who are eligible and choose to be covered by the new general permit must submit an NOI by the date specified in that permit. Facilities that have not obtained coverage under this permit by the permit expiration date cannot become authorized to discharge under the continued permit.

Operator(s) of an existing site permitted under the division's 2005 construction general permit shall maintain full compliance with the existing SWPPP. The existing SWPPP should be modified, if necessary, to meet requirements of this new general permit, and the SWPPP changes implemented no later than 12 months following the new permit effective date. The permittee shall make the updated SWPPP available for the division's review upon request.

7.3. Need to Halt or Reduce Activity Not a Defense

It shall not be a defense for a permittee in an enforcement action that it would have been necessary to halt or reduce the permitted activity in order to maintain compliance with the conditions of this permit.

7.4. Duty to Mitigate

The permittee shall take all reasonable steps to minimize or prevent any discharge in violation of this permit that has a reasonable likelihood of adversely affecting human health or the environment.

7.5. Duty to Provide Information

The permittee shall furnish to the division or an authorized representative of the division, within a time specified by the division, any information that the division may request to determine compliance with this permit or other information relevant to the protection of the waters of the state. The permittee shall also furnish to the division, upon request, copies of records required to be kept by this permit.

7.6. Other Information

When the permittee becomes aware that he or she failed to submit any relevant facts or submitted incorrect information in the Notice of Intent or in any other report to the director, he or she shall promptly submit such facts or information.

7.7. Signatory Requirements

All Notices of Intent (NOIs), stormwater pollution prevention plans (SWPPPs), requests for termination of permit coverage (NOTs), Construction Stormwater Inspection Certifications, Construction Stormwater Monitoring Report forms, reports, certifications or information either submitted to the director or the operator of a large or medium municipal separate storm sewer system and/or any other information either submitted to the division, or that this permit requires be maintained by the permittee, shall be signed as described in sections 7.7.1 and 7.7.2 below and dated.

7.7.1. Signatory requirements for a Notice of Intent (NOI)³

NOI shall be signed as follows:

- a) For a corporation, by a responsible corporate officer. For the purpose of this section, a responsible corporate officer means:
 - (i) a president, secretary, treasurer, or vice-president of the corporation in charge of a principal business function, or any other person who performs similar policy or decision-making functions for the corporation, or
 - (ii) the manager of one or more manufacturing, production, or operating facilities, provided, the manager is authorized to make management decisions which govern the operation of the regulated site including having the explicit or implicit duty of making major capital investment recommendations, and initiating and directing other comprehensive measures to assure long term environmental compliance with environmental laws and regulations; the manager can ensure that the necessary systems are established or actions taken to gather complete and accurate information for permit application requirements; and where authority to sign documents has been assigned or delegated to the manager in accordance with corporate procedures.

NOTE: The division does not require specific assignments or delegations of authority to responsible corporate officers. The division will presume that these responsible corporate officers have the requisite authority to sign permit applications unless the corporation has notified the director to the contrary. Corporate procedures governing authority to sign permit applications may provide for assignment or delegation to applicable corporate positions rather than to specific individuals.

b) For a partnership or sole proprietorship, by a general partner or the proprietor, respectively.

³ As specified in 40 CFR 122.22(a)(1)-(3) [48 FR 14153, Apr. 1, 1983, as amended at 48 FR 39619, Sept. 1, 1983; 49 FR 38047, Sept. 29, 1984; 50 FR 6941, Feb. 19, 1985; 55 FR 48063, Nov. 16, 1990; 65 FR 30907, May 15, 2000]

- c) For a municipality, state, federal, or other public agency, by either a principal executive officer or ranking elected official. For purposes of this section, a principal executive officer of a Federal agency includes:
 - (i) the chief executive officer of the agency, or
 - (ii) a senior executive officer having responsibility for the overall operations of a principal geographic unit of the agency (e.g., Regional Administrators of EPA).

7.7.2. Signatory requirements for reports and other items

SWPPPs, Construction Stormwater Inspection Certification forms, reports, certifications or other information submittals required by the permit and other information requested by the division, including but not limited to Notice of Violation responses, shall be signed by a person described in section 7.7.1 above, or by a duly authorized representative of that person.

7.7.3. <u>Duly authorized representative</u>

For a purpose of satisfying signatory requirements for reports (see section 7.7.2 above), a person is a duly authorized representative only if:

- a) the authorization is made in writing by a person described in section 7.7.1 above;
- b) the authorization specifies either an individual or a position having responsibility for the overall operation of the regulated site or activity such as the position of plant manager, superintendent, position of equivalent responsibility, or an individual or position having overall responsibility for environmental matters for the company; a duly authorized representative may thus be either a named individual or any individual occupying a named position and,
- c) the written authorization is submitted to the director or an appropriate EFO (see section 2.8 above). The written authorization shall be a written document including the name of the newly authorized person and the contact information (title, mailing address, phone number, fax number and E-mail address) for the authorized person. The written authorization shall be signed by the newly authorized person accepting responsibility and by the person described in section 7.7.1 above delegating the authority.

7.7.4. Changes to authorization

If an authorization under sections 7.7.1 above or 7.7.3 above is no longer accurate because a different individual or position has responsibility as the primary or secondary permittee, but the company name (permittee name) remains the same, a new NOI and SWPPP certification shall be submitted to an appropriate EFO (see section 2.8 above) and signed by the new party who meets signatory authority satisfying the requirements of sections 7.7.1 above or 7.7.3 above . The NOI shall include the new individual's information (title, mailing address, phone number, fax number and E-mail address), the existing tracking number and the project name.

7.7.5. Signatory requirements for primary permittees

Primary permittees required to sign an NOI and SWPPP because they meet the definition of an operator (see subpart 2.2 above) shall sign the following certification statement on the NOI and SWPPP:

"I certify under penalty of law that this document and all attachments were prepared under my direction or supervision in accordance with a system designed to assure that qualified personnel properly gather and evaluate the information submitted. Based on my inquiry of the person or persons who manage the system, or those persons directly responsible for gathering the information, the information submitted is, to the best of my knowledge and belief, true, accurate, and complete. I am aware that there are significant penalties for submitting false information, including the possibility of fine and imprisonment for knowing violations."

7.7.6. Signatory requirements for secondary permittees

Secondary permittees (typically construction contractors) required to sign an NOI and SWPPP because they meet the definition of an operator but who are not primarily responsible for preparing an NOI and SWPPP, shall sign the following certification statement on the NOI and SWPPP:

"I certify under penalty of law that I have reviewed this document, any attachments, and the SWPPP referenced above. Based on my inquiry of the construction site owner/developer identified above and/or my inquiry of the person directly responsible for assembling this NOI and SWPPP, I believe the information submitted is accurate. I am aware that this NOI, if approved, makes the above-described construction activity subject to NPDES permit number TNR100000, and that certain of my activities onsite are thereby regulated. I am aware that there are significant penalties, including the possibility of fine and imprisonment for knowing violations, and for failure to comply with these permit requirements."

7.8. Penalties for Falsification of Reports

Knowingly making any false statement on any report or form required by this permit may result in the imposition of criminal penalties as provided for in <u>Section 309 of the Clean Water Act</u> and in <u>T.C.A. §69-3-115</u> of the Tennessee Water Quality Control Act.

7.9. Oil and Hazardous Substance Liability

Nothing in this permit shall be construed to preclude the institution of any legal action or relieve the permittee from any responsibilities, liabilities, or penalties to which the permittee is or may be subject to Section 311 of the Clean Water Act or Section 106 of the Comprehensive Environmental Response, Compensation and Liability Act of 1980 (CERCLA).

7.10. Property Rights

The issuance of this permit does not convey any property rights of any sort, nor any exclusive privileges, nor does it authorize any injury to private property nor any invasion of personal rights, nor any infringement of federal, state or local laws or regulations. The issuance of this permit does not authorize trespassing or discharges of stormwater or non-stormwater across private property.

7.11. Severability

The provisions of this permit are severable, and if any provision of this permit, or the application of any provision of this permit to any circumstance, is held invalid, the application of such provision to other circumstances, and the remainder of this permit shall not be affected thereby.

7.12. Requiring an Individual Permit

7.12.1. Director can require a site to obtain an individual permit

The director may require any person authorized by this permit to apply for and/or obtain an individual NPDES permit in order to obtain adequate protection of designated uses of a receiving stream. Any interested person may petition the director in writing to take action under this paragraph, but must include in their petition the justification for such an action. Where the director requires a discharger authorized to discharge under this permit to apply for an individual NPDES permit, the director shall notify the discharger in writing that an individual permit application is required. This notification will include a brief statement of the reasons for this decision, an application form, a statement setting a deadline for the discharger to file the application, and a statement that coverage under this general permit shall terminate upon the effective date of an individual NPDES permit or denial of coverage under an individual permit. The notification may require stabilization of the site and suspend coverage under this general permit until the individual permit is issued. Individual permit applications shall be submitted to the appropriate Environmental Field Office of the division as indicated in subpart 2.8 above of this permit. The director may grant additional time to submit the application upon request of the applicant. If a discharger fails to submit in a timely manner an individual NPDES permit application as required by the director under this paragraph, then the applicability of this permit to the discharger will be terminated at the end of the day specified by the director for application submittal.

If the decision to require an individual NPDES permit precedes the issuance of coverage under this general permit, earth disturbing activities cannot begin until the individual permit is issued.

7.12.2. Permittee may request individual permit instead of coverage under this general permit

Any discharger authorized by this permit may request to be excluded from the coverage of this permit by applying for an individual permit. Any discharger that knowingly cannot abide by the terms and conditions of this permit must apply for an individual permit. In such cases, the permittee shall submit an individual application in accordance with the requirements of 40 CFR 122.26(c)(1)(ii), with reasons supporting the request, to the appropriate division's Environmental Field Office. The request may be granted by issuance of an individual permit, or alternative general permit, if the reasons cited by the permittee are adequate to support the request.

7.12.3. <u>Individual permit terminates general permit</u>

When an individual NPDES permit is issued to a discharger otherwise subject to this permit, or the discharger is authorized to discharge under an alternative NPDES general permit, the applicability of this permit to the discharger is terminated on the effective date of the individual permit or the date of authorization of coverage under the alternative general permit, whichever the case may be. When an individual NPDES permit is denied to an owner or operator otherwise subject to this permit, or the owner or operator is denied for coverage under an alternative NPDES general permit, the applicability of this permit to the individual NPDES permittee is terminated on the date of such denial, unless otherwise specified by the director. Coverage under the Tennessee Multi-Sector General Permit for the Discharge of Stormwater from an Industrial Activity (TMSP) will not be considered as an alternative general permit under this section without being specified by the director.

7.13. Other, Non-Stormwater, Program Requirements

No condition of this permit shall release the permittee from any responsibility or requirements under other environmental statutes or regulations.

7.14. Proper Operation and Maintenance

The permittee shall at all times properly operate and maintain all facilities and systems of treatment and control (and related equipment) which are installed or used by the permittee to achieve compliance with the conditions of this permit and with the requirements of stormwater pollution prevention plans.

Proper operation and maintenance also includes adequate laboratory quality assurance and quality control procedures. Proper operation and maintenance requires the operation of backup or auxiliary facilities or similar systems, installed by a permittee, when determined by the permittee or the division to be necessary to achieve compliance with the conditions of the permit.

7.15. Inspection and Entry

The permittee shall allow authorized representatives of the Environmental Protection Agency, the director or an authorized representative of the commissioner of TDEC, or, in the case of a construction site which discharges through a municipal separate storm sewer, an authorized representative of the MS4 receiving the discharge, upon the presentation of credentials and other documents as may be required by law:

- a) to enter upon the permittee's premises where a regulated facility or activity is located or conducted or where records must be kept under the conditions of this permit;
- b) to have access to and copy at reasonable times, any records that must be kept under the conditions of this permit; and
- c) to inspect any facilities or equipment (including monitoring and control equipment).

7.16. Permit Actions

This permit may be issued, modified, revoked, reissued or terminated for cause in accordance with this permit and the applicable requirements of <u>T.C.A.</u> § 69-3-108. The filing of a request by the permittee for a permit modification, revocation and reissuance, or termination, or a notification of planned changes or anticipated noncompliance does not stay any permit condition.

8.1.1. Termination of builder and contractor coverage

8. REQUIREMENTS FOR TERMINATION OF COVERAGE

8.1. Termination of Developer and Builder Coverage

8.1.1. <u>Termination process for primary permittees</u>

Primary permittees wishing to terminate coverage under this permit must submit a completed notice of termination (NOT) form, provided in Appendix B of this permit (or copy thereof). Primary permittees who abandon the site and fail to submit the NOT will be in violation of this permit. Signs notifying the public of the construction activity shall be in place until the NOT form has been submitted. Primary permittees may terminate permit coverage only if the conditions described in items 1, 2 or 3 below occur at the site:

- 1. All earth-disturbing activities at the site are completed and, if applicable, construction support activities permitted under section 1.2.2 above, and the following requirements are met:
 - (a) For any areas that
 - were disturbed during construction,
 - are not covered over by permanent structures, and
 - over which the permittee had control during the construction activities the requirements for final vegetative or non-vegetative stabilization described in subsection 3.5.3.2 above are met:
 - (b) The permittee has removed and properly disposed of all construction materials, waste and waste handling devices, and have removed all equipment and vehicles that were used during construction, unless intended for long-term use following termination of permit coverage;
 - (c) The permittee has removed all stormwater controls that were installed and maintained during construction, except those that are intended for long-term use following termination of permit coverage;

- (d) The permittee has removed all potential pollutants and pollutant-generating activities associated with construction, unless needed for long-term use following termination of permit coverage; and
- (e) The permittee must identify who is responsible for ongoing maintenance of any stormwater controls left on the site for long-term use following termination of permit coverage; or
- 2. The permittee has transferred control of all areas of the site for which he is responsible (including, but not limited to, infrastructure, common areas, stormwater drainage structures, sediment control basin, etc.) under this permit to another operator, and that operator has submitted an NOI and obtained coverage under this permit; or
- 3. The permittee obtains coverage under an individual or alternative general NPDES permit.

8.1.2. NOT review

The division will review NOTs for completeness and accuracy and, when necessary, investigate the proposed site for which the NOT was submitted. Upon completing the NOT review, the division will:

- 1) prepare and transmit a notification that a NOT form was received;
- 2) notify the applicant of needed changes to their NOT submittal; or
- 3) deny a request for termination of coverage under this general permit.

The division retains the right to deny termination of coverage under this general permit upon receipt of the NOT. If the local Environmental Field Office has information indicating that the permit coverage is not eligible for termination, written notification will be provided that permit coverage has not been terminated. The notification will include a summary of existing deficiencies. When the site meets the termination criteria, the NOT should be re-submitted.

If any permittee files for bankruptcy or the site is foreclosed on by the lender, the permittee should notify the division of the situation so that the division may assess the site to determine if permit coverage should be obtained by any other person or whether other action is needed.

8.2. Termination of Builder and Contractor Coverage

8.2.1. <u>Termination process for secondary permittees</u>

Secondary permittees (builders/contractors) must request termination of coverage under this permit by submitting an NOT when they are no longer an operator at the construction site. Secondary permittees receive coverage under this permit, but are not normally mailed a Notice of Coverage. Consequently, the division may, but is not required to, notify secondary permittees that their notice of termination has been received. If the division has reason to believe that the secondary permittee's NOT should not have been submitted, the division will deny the secondary permittee's NOT in writing, with specific reasons as to why the NOT should not have been submitted.

8.3. NOT certification

The NOT and the following certification must be signed in accordance with subpart 7.7 above (Signatory Requirements) of this permit:

"I certify under penalty of law that either: (a) all stormwater discharges associated with construction activity from the portion of the identified facility where I was an operator have ceased or have been eliminated or (b) I am no longer an operator at the construction site. I understand that by submitting this notice of termination, I am no longer authorized to discharge stormwater associated with construction activity under this general permit, and that discharging pollutants in stormwater associated with construction activity to waters of the United States is unlawful under the Clean Water Act where the discharge is not authorized by a NPDES permit. I also understand that the submittal of this notice of termination does not release an operator from liability for any violations of this permit or the Clean Water Act."

8.4. Where to Submit a Notice of Termination (NOT)?

The NOT shall be submitted to the Environmental Field Office (EFO) which issued the NOC to the primary permittee. A list of counties and the corresponding EFOs is provided in subpart 2.8 above. The appropriate permit tracking number must be clearly printed on the form.

9. Aquatic Resource Alteration Permits (ARAP)

Alterations to channels or waterbodies (stream, wetland and/or other waters of the state) that are contained on, traverse through or are adjacent to the construction site, may require an Aquatic Resources Alteration Permit (ARAP) (http://www.tn.gov/environment/permits/arap.shtml). It is the responsibility of the developer to provide a determination of the water's status⁴. This determination must be conducted using methodology from Standard Operating Procedures for Hydrologic Determinations (see rules to implement a certification program for Qualified Hydrologic Professionals , TN Rules Chapter 0400-40-17). The permittee can make an assumption that streams/wetlands are present at the site in order to expedite the permit process. In some cases, issuance of coverage under the CGP may be delayed or withheld if the appropriate ARAP has not been obtained. At a minimum, any delay in obtaining an ARAP for water body alteration associated with the proposed project must be adequately addressed in the SWPPP prior to issuance of an NOC. Failure to obtain an ARAP prior to any actual alteration may result in enforcement action for the unauthorized alteration.

10. **DEFINITIONS**

"2-year and 5-year design storm depths and intensities" The estimated design rainfall amounts, for any return period interval (i.e., 2-yr, 5-yr, 25-yr, etc.) in terms of either 24-hour depths or intensities for any duration, can be found by accessing the following NOAA National Weather Service Atlas 14 data for Tennessee:

⁴ The EPA considers inventorying a site's natural features is a technique called fingerprinting. More info can be found in EPA's document - EPA's Developing Your SWPPP – A Guide for Construction Sites (EPA-833-R-06-004 May 2007)

http://hdsc.nws.noaa.gov/hdsc/pfds/orb/tn pfds.html. Other data sources may be acceptable with prior written approval by TDEC Water Pollution Control.

"Best Management Practices" ("BMPs") means schedules of activities, prohibitions of practices, maintenance procedures, and other management practices to prevent or reduce the discharge of pollutants to waters of the state. BMPs also include treatment requirements, operating procedures, and practices to control plant site runoff, spillage or leaks, sludge or waste disposal, or drainage from raw material storage.

"Borrow Pit" is an excavation from which erodible material (typically soil) is removed to be fill for another site. There is no processing or separation of erodible material conducted at the site. Given the nature of activity and pollutants present at such excavation, a borrow pit is considered a construction activity for the purpose of this permit.

"Buffer Zone" is a strip of dense undisturbed perennial native vegetation, either original or reestablished, that borders streams and rivers, ponds and lakes, wetlands, and seeps. Buffer zones
are established for the purposes of slowing water runoff, enhancing water infiltration, and
minimizing the risk of any potential nutrients or pollutants from leaving the upland area and
reaching surface waters. Buffer zones are most effective when stormwater runoff is flowing into
and through the buffer zone as shallow sheet flow, rather than in concentrated form such as in
channels, gullies, or wet weather conveyances. Therefore, it is critical that the design of any
development include management practices, to the maximum extent practical, that will result in
stormwater runoff flowing into and through the buffer zone as shallow sheet flow. Buffer zones
are established for the primary purpose of protecting water quality and maintaining a healthy
aquatic ecosystem in receiving waters.

"Clearing" in the definition of discharges associated with construction activity, typically refers to removal of vegetation and disturbance of soil prior to grading or excavation in anticipation of construction activities. Clearing may also refer to wide area land disturbance in anticipation of non-construction activities; for instance, clearing forested land in order to convert forestland to pasture for wildlife management purposes. Clearing, grading and excavation do not refer to clearing of vegetation along existing or new roadways, highways, dams or power lines for sight distance or other maintenance and/or safety concerns, or cold planing, milling, and/or removal of concrete and/or bituminous asphalt roadway pavement surfaces. The clearing of land for agricultural purposes is exempt from federal stormwater NPDES permitting in accordance with Section 401(1)(1) of the 1987 Water Quality Act and state stormwater NPDES permitting in accordance with the Tennessee Water Quality Control Act of 1977 (T.C.A. 69-3-101 et seq.).

"Commencement of construction" The initial disturbance of soils associated with clearing, grading, or excavating activities or other construction activities.

"Common plan of development or sale" is broadly defined as any announcement or documentation (including a sign, public notice or hearing, sales pitch, advertisement, drawing, permit application, zoning request, computer design, etc.) or physical demarcation (including boundary signs, lot stakes, surveyor markings, etc.) indicating construction activities may occur on a specific plot. A common plan of development or sale identifies a situation in which multiple areas of disturbance are occurring on contiguous areas. This applies because the activities may take place at different times, on different schedules, by different operators.

- "Control measure" As used in this permit, refers to any Best Management Practice (BMP) or other method used to prevent or reduce the discharge of pollutants to waters of the state.
- "CWA" means the Clean Water Act of 1977 or the Federal Water Pollution Control Act (33 U.S.C. 1251, et seq.)
- "Department" means the Department of Environment and Conservation.
- "Director" means the director, or authorized representative, of the Division of Water Pollution Control of the State of Tennessee, Department of Environment and Conservation.
- "Discharge of stormwater associated with construction activity" As used in this permit, refers to stormwater point source discharges from areas where soil disturbing activities (e.g., clearing, grading, excavation, etc.), or construction materials or equipment storage or maintenance (e.g., earth fill piles, fueling, waste material etc.) are located.
- "**Division**" means the Division of Water Pollution Control of the State of Tennessee, Department of Environment and Conservation.
- "Final Stabilization" means that all soil disturbing activities at the site have been completed and one of the three following criteria is met:
 - a. A uniform (e.g., evenly distributed, without large bare areas) perennial vegetative cover with a uniform density of at least 70 percent of the (preferably) native vegetative cover for the area has been established on all unpaved areas and areas not covered by permanent structures, and all slopes and channels have been permanently stabilized against erosion, or
 - b. Equivalent permanent stabilization measures (such as the use of riprap; permanent geotextiles, hardened surface materials including concrete, asphalt, gabion baskets, or Reno mattresses) have been employed, or
 - c. For construction projects on land used for agricultural or silvicultural purposes, final stabilization may be accomplished by returning the disturbed land to its preconstruction agricultural or silvicultural use.
- "Exceptional Tennessee waters" are surface waters of the State of Tennessee that satisfy characteristics of exceptional Tennessee waters as listed Chapter 1200-4-3-.06 of the official compilation Rules and Regulations of the State of Tennessee. Characteristics include waters designated by the Water Quality Control Board as Outstanding National Resource Waters (ONRW); waters that provide habitat for ecologically significant populations of certain aquatic or semi-aquatic plants or animals; waters that provide specialized recreational opportunities; waters that possess outstanding scenic or geologic values; or waters where existing conditions are better than water quality standards.
- "Impaired waters" (unavailable conditions waters) means any segment of surface waters that has been identified by the division as failing to support one or more classified uses. For the purpose of this permit, pollutants of concern include, but are not limited to: siltation (silt/sediment) and habitat alterations. Based on the most recent assessment information available

to staff, the division will notify applicants and permittees if their discharge is into, or is affecting, impaired waters. Resources to be used in making this determination include biennial compilations of impaired waters, databases of assessment information, updated <u>GIS</u> coverages (http://tnmap.tn.gov/wpc/), and the results of recent field surveys. <u>GIS</u> coverages of the streams and lakes not meeting water quality standards, plus the biennial list of impaired waters, can be found at http://tn.gov/environment/wpc.

"Improved sinkhole" is a natural surface depression that has been altered in order to direct fluids into the hole opening. Improved sinkhole is a type of injection well regulated under the Underground Injection Control (UIC) program. Underground injection constitutes an intentional disposal of waste waters in natural depressions, open fractures, and crevices (such as those commonly associated with weathering of limestone).

"Inspector" An inspector is a person that has successfully completed (has a valid certification from) the "Fundamentals of Erosion Prevention and Sediment Control Level I" course or equivalent course. An inspector performs and documents the required inspections, paying particular attention to time-sensitive permit requirements such as stabilization and maintenance activities. An inspector may also have the following responsibilities:

- a) oversee the requirements of other construction-related permits, such as <u>Aquatic</u> <u>Resources Alteration Permit</u> (ARAP) or Corps of Engineers permit for construction activities in or around waters of the state;
- b) update field SWPPPs;
- c) conduct pre-construction inspection to verify that undisturbed areas have been properly marked and initial measures have been installed; and
- d) inform the permit holder of activities that may be necessary to gain or remain in compliance with the CGP and other environmental permits.

"Linear Project" – is a land disturbing activity as conducted by an underground/overhead utility or highway department, including but not limited to any cable line or wire for the transmission of electrical energy; any conveyance pipeline for transportation of gaseous or liquid substance; any cable line or wire for communications; or any other energy resource transmission ROW or utility infrastructure, e.g., roads and highways. Activities include the construction and installation of these utilities within a corridor. Linear project activities also include the construction of access roads, staging areas, and borrow/spoil sites associated with the linear project. Land disturbance specific to the development of a residential and/or commercial subdivision or high-rise structures is not considered a linear project.

"Monthly" refers to calendar months.

"Municipal Separate Storm Sewer System" or "MS4" is defined at 40 CFR §122.26(b)(8) to mean a conveyance or system of conveyances (including roads with drainage systems, municipal streets, catch basins, curbs, gutters, ditches, manmade channels, or storm drains):

1. Owned and operated by a state, city, town, borough, county, parish, district, association, or other public body (created by or pursuant to state law) having jurisdiction over disposal of sewage, industrial wastes, stormwater, or other wastes, including special districts under state law such as a sewer district, flood control district or drainage district, or similar entity, or an Indian tribe or an authorized Indian tribal organization, or a designated and approved management agency under section 208 of the CWA that discharges to waters of the United States;

- 2. Designed or used for collecting or conveying stormwater;
- 3. Which is not a combined sewer; and
- 4. Which is not part of a Publicly Owned Treatment Works (POTW) as defined at 40 CFR §122.2.

"NOI" means notice of intent to be covered by this permit (see part 2 above of this permit.)

"NOT" means notice of termination (see part 8 above of this permit).

"Operator" for the purpose of this permit and in the context of stormwater associated with construction activity, means any person associated with a construction project that meets either of the following two criteria:

- a) This person has operational or design control over construction plans and specifications, including the ability to make modifications to those plans and specifications. This person is typically the owner or developer of the project or a portion of the project, and is considered the primary permittee; or
- b) This person has day-to-day operational control of those activities at a project which are necessary to ensure compliance with a SWPPP for the site or other permit conditions.
 This person is typically a contractor or a commercial builder who is hired by the primary permittee, and is considered a secondary permittee.

It is anticipated that at different phases of a construction project, different types of parties may satisfy the definition of "operator."

"Point source" means any discernible, confined, and discrete conveyance, including but not limited to, any pipe, ditch, channel, tunnel, conduit, well, discrete fissure, container, rolling stock, concentrated animal feeding operation, landfill leachate collection system, vessel or other floating craft from which pollutants are or may be discharged. This term does not include introduction of pollutants from non point-source agricultural and silvicultural activities, including stormwater runoff from orchards, cultivated crops, pastures, range lands, and forest lands or return flows from irrigated agriculture or agricultural stormwater runoff.

"Qualifying State, Tribal, or local erosion and sediment control program" is one that includes, as defined in 40 CFR 122.44(s):

- (i) Requirements for construction site operators to implement appropriate erosion and sediment control best management practices;
- (ii) Requirements for construction site operators to control waste such as discarded building materials, concrete truck washout, chemicals, litter, and sanitary waste at the construction site that may cause adverse impacts to water quality;
- (iii) Requirements for construction site operators to develop and implement a stormwater pollution prevention plan. (A stormwater pollution prevention plan includes site descriptions, descriptions of appropriate control measures, copies of approved State, Tribal or local requirements, maintenance procedures, inspection procedures, and identification of non-stormwater discharges); and
- (iv) Requirements to submit a site plan for review that incorporates consideration of potential water quality impacts.

- "Quality Assurance Site Assessment" means documented site inspection to verify the functionality and performance of the SWPPP and for determining if construction, operation and maintenance accurately comply with permit requirements, as presented in the narrative, engineering specifications; maps, plans and drawings; and details for erosion prevention, sediment control and stormwater management.
- "Registered Engineer" and "Registered Landscape Architect" An engineer or landscape architect certified and registered by the <u>State Board of Architectural and Engineer Examiners</u> pursuant to <u>Section 62-202</u>, <u>Tennessee Code Annotated</u>, to practice in Tennessee.
- **"Runoff coefficient"** means the fraction of total rainfall that will appear at the conveyance as runoff. Runoff coefficient is also defined as the ratio of the amount of water that is NOT absorbed by the surface to the total amount of water that falls during a rainstorm.
- "Sediment" means solid material, both inorganic (mineral) and organic, that is in suspension, is being transported, or has been moved from the site of origin by wind, water, gravity, or ice as a product of erosion.
- "Sediment basin" A temporary basin consisting of an embankment constructed across a wet weather conveyance, or an excavation that creates a basin or by a combination of both. A sediment basin typically consists of a forebay cell, dam, impoundment, permanent pool, primary spillway, secondary or emergency spillway, and surface dewatering device. The size and shape of the basin depends on the location, size of drainage area, incoming runoff volume and peak flow, soil type and particle size, land cover, and receiving stream classification (i.e., impaired, HQ, or unimpaired).
- "Sedimentation" means the action or process of forming or depositing sediment.
- "Significant contributor of pollutants to waters of the state" means any discharge containing pollutants that are reasonably expected to cause or contribute to an impairment of receiving stream water quality or designated uses.
- "Soil" means the unconsolidated mineral and organic material on the immediate surface of the earth that serves as a natural medium for the growth of plants.
- "Steep Slope" A natural or created slope of 35% grade or greater. Designers of sites with steep slopes must pay attention to stormwater management in the SWPPP to engineer runoff non-erosively around or over a steep slope. In addition, site managers should focus on erosion prevention on the slope(s) and stabilize the slope(s) as soon as practicable to prevent slope failure and/or sediment discharges from the project.
- "Stormwater" means rainfall runoff, snow melt runoff, and surface runoff and drainage.
- "Stormwater associated with industrial activity" is defined at 40 CFR 122.26(b)(14) and incorporated here by reference. Most relevant to this permit is 40 CFR 122.26(b)(14)(x), which relates to construction activity including clearing, grading, filling and excavation activities (including borrow pits containing erodible material). Disturbance of soil for the purpose of crop production is exempted from permit requirements, but stormwater discharges from agriculture-

related activities which involve construction of structures (e.g., barn construction, road construction, pond construction, etc.) are considered associated with industrial activity. Maintenance performed to maintain the original line and grade, hydraulic capacity, or original purpose of the facility, e.g. re-clearing, minor excavation performed around an existing structure necessary for maintenance or repair, and repaving of an existing road, is not considered a construction activity for the purpose of this permit.

"Stormwater discharge-related activities" include: activities which cause, contribute to, or result in point source stormwater pollutant discharges, including but not limited to: excavation, site development, grading and other surface disturbance activities; and measures to control stormwater including the siting, construction and operation of best management practices (BMPs) to control, reduce or prevent stormwater pollution.

"Stormwater Pollution Prevention Plan" (SWPPP): A written plan required by this permit that includes site map(s), an identification of construction/contractor activities that could cause pollutants in the stormwater, and a description of measures or practices to control these pollutants. It must be prepared and approved before construction begins. In order to effectively reduce erosion and sedimentation impacts, Best Management Practices (BMPs) must be designed, installed, and maintained during land disturbing activities. The SWPPP should be prepared in accordance with the Tennessee Erosion and Sediment Control Handbook. The handbook is designed to provide information to planners, developers, engineers, and contractors on the proper selection, installation, and maintenance of BMPs. The handbook is intended for use during the design and construction of projects that require erosion and sediment controls to protect waters of the state. It also aids in the development of SWPPPs and other reports, plans, or specifications required when participating in Tennessee's water quality regulations.

"Take" of an endangered species means to harass, harm, pursue, hunt, shoot, wound, kill, trap, capture or collect, or attempt to engage in any such conduct.

"Temporary stabilization" is achieved when vegetation and/or a non-erodible surface have been established on the area of disturbance and construction activity has temporarily ceased. Under certain conditions, temporary stabilization is required when construction activities temporarily cease. However, if future construction activity is planned, permit coverage continues.

"Total maximum daily load" (TMDL) The sum of the individual wasteload allocations for point sources and load allocations for nonpoint sources and natural background (40 CFR 130.2(I)). TMDL is a study that: quantifies the amount of a pollutant in a stream, identifies the sources of the pollutant, and recommends regulatory or other actions that may need to be taken in order for the stream to cease being polluted. Some of the actions that might be taken are:

- 1.) Re-allocation of limits on the sources of pollutants documented as impacting streams. It might be necessary to lower the amount of pollutants being discharged under NPDES permits or to require the installation of other control measures, if necessary, to ensure that water quality standards will be met.
- 2.) For sources over which the division does not have regulatory authority, such as ordinary agricultural or forestry activities, provide information and technical assistance to other state and federal agencies that work directly with these groups to install appropriate Best Management Practices (BMPs).

Even for impacted streams, TMDL development is not considered appropriate for all bodies of water: if enforcement has already been taken and a compliance schedule has been developed; or if best management practices have already been installed for non-regulated activities, the TMDL is considered not applicable. In cases involving pollution sources in other states, the recommendation may be that another state or EPA perform the TMDL . TMDLs can also be described by the following equation:

TMDL = sum of non point sources (LA)+ sum of point sources (WLA)+ margin of safety

A list of completed TMDLs that have been approved by EPA cab found at our web site: http://tn.gov/environment/wpc/tmdl/approved.shtml

"Turbidity" is the cloudiness or haziness of a fluid caused by individual particles (suspended solids) that are generally invisible to the naked eye, similar to smoke in air.

"Waters" or "waters of the state" means any and all water, public or private, on or beneath the surface of the ground, which are contained within, flow through, or border upon Tennessee or any portion thereof except those bodies of water confined to and retained within the limits of private property in single ownership which do not combine or effect a junction with natural surface or underground waters.

"Waste site" is an area where material from a construction site is disposed of. When the material is erodible, such as soil, the site must be treated as a construction site.

"Wet weather conveyances" are man-made or natural watercourses, including natural watercourses that have been modified by channelization that flow only in direct response to precipitation runoff in their immediate locality; whose channels are at all times above the ground water table; that are not suitable for drinking water supplies; and in which hydrological and biological analyses indicate that, under normal weather conditions, due to naturally occurring ephemeral or low flow there is not sufficient water to support fish or multiple populations of obligate lotic aquatic organisms whose life cycle includes an aquatic phage of at least two months. (Rules and Regulations of the State of Tennessee, Chapter 1200-4-3-.04(3)).

11. LIST OF ACRONYMS

ONRW

ARAP	Aquatic Resource Alteration Permit
BMP	Best Management Practice
CERCLA	Comprehensive Environmental Response, Compensation and Liability Act
CGP	Construction General Permit
CWA	Clean Water Act
EFO	Environmental Field Office
EPA	(U.S.) Environmental Protection Agency
EPSC	Erosion Prevention and Sediment Control
MS4	Municipal Separate Storm Sewer System
NOC	Notice of Coverage
NOI	Notice of Intent
NOT	Notice of Termination
NPDES	National Pollutant Discharge Elimination System

Outstanding National Resource Waters

POTW Publicly Owned Treatment Works SWPPP Stormwater Pollution Prevention Plan

TDEC Tennessee Department of Environment and Conservation

TDOT Tennessee Department of Transportation

TMDL Total Maximum Daily Load

TMSP Tennessee Multi-Sector General Permit for the Discharge of Stormwater from an

Industrial Activity

TVA Tennessee Valley Authority

TWQCA Tennessee Water Quality Control Act
UIC Underground Injection Control
USGS United States Geological Survey

(End of body of permit; appendices follow.)

APPENDIX A – Notice of Intent (NOI) Form (next page)



TENNESSEE DEPARTMENT OF ENVIRONMENT AND CONSERVATION

Division of Water Pollution Control 6th Floor Annex, L&C Tower, 401 Church Street, Nashville, Tennessee 37243 1-888-891-8332 (TDEC)

Notice of Intent (NOI) for General NPDES Permit for Stormwater Discharges from Construction Activities (TNR100000)

Site or Project Name:				NPDES Tracking	g Number:	TNR
Street Address or		Construction Sta	rt Date:			
Location:				Estimated End D	ate:	
Site				Latitude (dd.ddd	d):	
Description:				Longitude (-dd.d	ddd):	
County(ies):		MS4		Acres Disturbed:		
		Jurisdiction:	,	Total Acres:		
	ow dotted or solid blue lines [ite and may be impacted, attac		on or adjacent to the report.	ne construction site	?	
If an Aquatic Resource Alte	ration Permit has been obtain	ed for this site, what is	the permit number?	ARAP Numbe	r:	
Receiving waters:						
Attach the SWPPP with the	NOI SW	VPPP Attached	Attach a site location map	Map Attac	hed	
Name of Site Owner or Deplans and specifications)	eveloper (Site-Wide Permitte	e): (person, company,	or legal entity that h	as operational or d	esign contr	ol over construction
Site Owner or Developer Co	ontact Name: (individual responsa	onsible for site)	Title or Position: (the party who sign	s the certif	ication below):
Mailing Address:			City:		State:	Zip:
Phone:	Fax:)	E-mail:			
Optional Contact:			Title or Position:			
Mailing Address:			City: State:		State:	Zip:
Phone:	Fax:)	E-mail:	,		
Owner or Developer Certi	fication: (must be signed by p	president, vice-presiden	nt or equivalent, or ra	anking elected offic	cial) (Prima	ary Permittee)
qualified personnel properly garesponsible for gathering the in	nat this document and all attachment ther and evaluate the information formation, the information submitting false information, including	submitted. Based on my itted is, to the best of my k	inquiry of the person or mowledge and belief, t	r persons who manag rue, accurate, and co	ge the system	n, or those persons directly
Owner or Developer Name:			Signature:	_	Da	ate:
Contractor(s) Certification	n: (must be signed by presider	nt, vice-president or equ	uivalent, or ranking	elected official) (S	econdary P	ermittee)
I certify under penalty of law that I have reviewed this document, any attachments, and the SWPPP referenced above. Based on my inquiry of the construction site owner/developer identified above and/or my inquiry of the person directly responsible for assembling this NOI and SWPPP, I believe the information submitted is accurate. I am aware that this NOI, if approved, makes the above-described construction activity subject to NPDES permit number TNR100000, and that certain of my activities onsite are thereby regulated. I am aware that there are significant penalties, including the possibility of fine and imprisonment for knowing violations, and for failure to comply with these permit requirements.						
Primary contractor name and address: (print or type)			Signature: Date:		ate:	
Other contractor name and address: (print or type)		Signature:		Da	ate:	
Other contractor name and	address: (print or type)		Signature:		Da	ate:
OFFICIAL STATE USI	E ONLY		I .			
Received Date:		ield Office:	Permit Number TNR		Exception	nal TN Water:
Fee(s):	T & E Aquatic Flora and Fauna:		Impaired Receiving Stre	eam:	Notice of	f Coverage Date:

CN-0940 (Rev. 4-11) (Instructions on reverse) RDAs 2399 and 2400

CONSTRUCTION ACTIVITY – STORMWATER DISCHARGES NOTICE OF INTENT (NOI) - INSTRUCTIONS

Notice of Intent (NOI) for General NPDES Permit for Stormwater Discharges from Construction Activities (TNR100000)

<u>Purpose of this form</u> A completed notice of intent (NOI) must be submitted to obtain coverage under the Tennessee General NPDES Permit for Discharges of Stormwater Associated with Construction Activity (permit). **Requesting coverage under this permit means that an applicant has obtained and examined a copy of this permit, and thereby acknowledges applicant's claim of ability to be in compliance with permit terms and conditions. This permit is required for stormwater discharge(s) from construction activities including clearing, grading, filling and excavating (including borrow pits) of one or more acres of land. This form should be submitted at least 30 days prior to the commencement of land disturbing activities, or no later than 48 hours prior to when a new operator assumes operational control over site specifications or commences work at the site.**

<u>Permit fee</u> (see table below) must accompany the NOI and is based on total acreage to be disturbed by an entire project, including any associated construction support activities (e.g. equipment staging yards, material storage areas, excavated material disposal areas, borrow or waste sites). There is no fee for sites less than 1 acre.

Acres Disturbed	= or > 150 acres	= or > 50 < 150 acres	= or $>$ 5 $<$ 50 acres	= or > 1 < 5 acres
Fee	\$7,500	\$4,000	\$1,000	\$250

Who must submit the NOI form? Per Section 2 of the permit, all site operators must submit an NOI form. "Operator" for the purpose of this permit and in the context of stormwater associated with construction activity means any person associated with a construction project who meets either or both of the following two criteria: (1) The person has operational or design control over construction plans and specifications, including the ability to make modifications to those plans and specifications. This person is typically the owner or developer of the project or a portion of the project (e.g. subsequent builder), or the person that is the current land owner of the construction site. This person is considered the primary permittee; or (2) The person has day-to-day operational control of those activities at a project which are necessary to ensure compliance with a SWPPP for the site or other permit conditions. This person is typically a contractor or a commercial builder who is hired by the primary permittee, and is considered a secondary permittee.

Owners, developers and all contractors that meet the definition of the operator in subsection 2.2 of the permit shall apply for permit coverage on the same NOI, insofar as possible. After permit coverage has been granted to the primary permittee, any subsequent NOI submittals must include the site's previously assigned permit tracking number and the project name. The comprehensive site-specific SWPPP shall be prepared in accordance with the requirements of part 3 of the permit and must be submitted with the NOI unless the NOI being submitted is to only add a contractor (secondary permittee) to an existing coverage.

<u>Notice of Coverage</u> The division will review the NOI for completeness and accuracy and prepare a notice of coverage (NOC). Stormwater discharge from the construction site is authorized as of the effective date of the NOC.

<u>Complete the form</u> Type or print clearly, using ink and not markers or pencil. Answer each item or enter "NA," for not applicable, if a particular item does not fit the circumstances or characteristics of your construction site or activity. If you need additional space, attach a separate piece of paper to the NOI form. **The NOI will be considered incomplete without a permit fee, a map, and the SWPPP.**

Describe and locate the project Use the legal or official name of the construction site. If a construction site lacks street name or route number, give the most accurate geographic information available to describe the location (reference to adjacent highways, roads and structures; e.g. intersection of state highways 70 and 100). Latitude and longitude (expressed in decimal degrees) of the center of the site can be located on USGS quadrangle maps. The quadrangle maps can be obtained at the USGS World Wide Web site: http://www.usgs.gov/; latitude and longitude information can be found at numerous other web sites. Attach a copy of a portion of a 7.5 minute quad map, showing location of site, with boundaries at least one mile outside the site boundaries. Provide estimated starting date of clearing activities and completion date of the project, and an estimate of the number of acres of the site on which soil will be disturbed, including borrow areas, fill areas, stockpiles and the total acres. For linear projects, give location at each end of the construction area.

Give name of the receiving waters Trace the route of stormwater runoff from the construction site and determine the name of the river(s), stream(s), creek(s), wetland(s), lake(s) or any other water course(s) into which the stormwater runoff drains. Note that the receiving water course may or may not be located on the construction site. If the first water body receiving construction site runoff is unnamed ("unnamed tributary"), determine the name of the water body that the unnamed tributary enters.

ARAP permit may be required If your work will disturb or cause alterations of a stream or wetland, you must obtain an appropriate Aquatic Resource Alteration Permit (ARAP). If you have a question about the ARAP program or permits, contact your local Environmental Field Office (EFO).

<u>Submitting the form and obtaining more information</u> Note that this form must be signed by the company President, Vice-President, or a ranking elected official in the case of a municipality, for details see subpart 2.5. For more information, contact your local EFO at the toll-free number 1-888-891-8332 (TDEC). Submit the completed NOI form (keep a copy for your records) to the appropriate EFO for the county(ies) where the construction activity is located, addressed to **Attention: Stormwater NOI Processing**.

EFO	Street Address	Zip Code	EFO	Street Address	Zip Code
Memphis	8383 Wolf Lake Drive, Bartlett	38133-4119	Cookeville	1221 South Willow Ave.	38506
Jackson	1625 Hollywood Drive	38305-4316	Chattanooga	540 McCallie Avenue STE 550	37402-2013
Nashville	711 R S Gass Boulevard	37243	Knoxville	3711 Middlebrook Pike	37921
Columbia	1421 Hampshire Pike	38401	Johnson City	2305 Silverdale Road	37601

$\label{eq:appendix} \textbf{APPENDIX B} - \textbf{Notice of Termination (NOT) Form}$

(next page)



Columbia

1421 Hampshire Pike

TENNESSEE DEPARTMENT OF ENVIRONMENT AND CONSERVATION (TDEC)

Division of Water Pollution Control (WPC) 6th Floor Annex, L&C Tower, 401 Church Street, Nashville, Tennessee 37243 1-888-891-TDEC (8332)

Notice of Termination (NOT) for General NPDES Permit for Stormwater Discharges from Construction Activities (CGP)

This form is required to be submitted when requesting termination of coverage from the CGP. The purpose of this form is to notify the TDEC that either all stormwater discharges associated with construction activity from the portion of the identified facility where you, as an operator, have ceased or have been eliminated; or you are no longer an operator at the construction site. Submission of this form shall in no way relieve the permittee of permit obligations required prior to submission of this form. Please submit this form to the local WPC Environmental Field Office (EFO) address (see table below). For more information, contact your local EFO at the toll-free number 1-888-891-8332 (TDEC).

Type or print clearly, using ink and not markers or pencil.

Site or Project	Name:		NPDES To Number: 7			
Street Address or Location: County(ies):						
Name of Permi	ttee Requesting Termination of Covera	nge:				
Permittee Conta	act Name		Title or Position:			
Mailing Addres	s:		City:		State:	Zip:
Phone:			E-mail:			
Check the rea	nson(s) for termination of permit co	verage:	1			
	er discharge associated with construction e cover OR has equivalent measures such					permanent
You are n	o longer the operator at the construction	site (i.e., termin	ation of site-wide, p	primary or secondary	permittee coverag	ge).
I certify under facility where I by submitting t general permit, under the Clean termination doe For the purpose the portion of the measures have be discharges associated.	and Signature: (must be signed by penalty of law that either: (a) all storms was an operator have ceased or have been his notice of termination, I am no long and that discharging pollutants in storm and Water Act where the discharge is not as not release an operator from liability for softhis certification, elimination of storm the construction site where the operator have been removed, and/or the site or portions octated with construction activities from the the portion of the construction site where (print or type):	vater discharges on eliminated or er authorized to hwater associate authorized by any violations nwater discharged control have to the site have e identified site	s associated with cor (b) I am no longer to discharge stormwed with construction a NPDES permit. To of this permit or the gest associated with coefficient obtained permit coefficient are authorized	onstruction activity from an operator at the converge associated with an activity to waters of also understand that is Clean Water Act. Construction activity in ed, the temporary erosyverage by subsequent	om the portion of the United State the submittal of the united State the submittal of the united State the submittal of the s	understand that vity under this tes is unlawful f this notice of urbed soils at control all stormwater
EFO	Street Address	Zip Code	EFO	Street Address		Zip Code
Memphis	8383 Wolf Lake Drive, Bartlett, TN	38133	Cookeville	1221 South Willow	Ave.	38506
Jackson	1625 Hollywood Drive	38305	Chattanooga	540 McCallie Aven	ue STE 550	37402
Nashville	711 R S Gass Boulevard	37243	Knoxville	3711 Middlebrook Pike		37921

CN-1175 (Rev. 4-11) RDAs 2399 and 2400

Johnson City

2305 Silverdale Road

37601

38401

APPENDIX C – Twice-Weekly Inspection Report Form (next page)



TENNESSEE DEPARTMENT OF ENVIRONMENT AND CONSERVATION (TDEC)

Division of Water Pollution Control (WPC) 6th Floor Annex, L&C Tower, 401 Church Street, Nashville, Tennessee 37243 1-888-891-8332 (TDEC)

General NPDES Permit for Stormwater Discharges from Construction Activities (CGP) CGP Inspection Worksheet for Twice-Weekly Inspections of Erosion Prevention and Sediment Controls

Site or	r Project Name:	NPDES Tracking Number: TNR				
Prima	ry Permittee Name:	Date of Inspection:				
Currer	nt approximate disturbed acreage: Has daily rainfall been documen Yes No	ted? Name of Inspector:				
Currer	nt weather/site conditions:	Inspector's TNEPSC Cert	ification N	umber:		
□ N	e check the box if the following items are on-site: otice of Coverage (NOC) Stormwater Pollution Preventi te contact information Rain Gage Off-site Refer	on Plan (SWPPP)	ly inspectio	n documer	ntation	
	Management Practices (BMPs):					
	ne Erosion Prevention and Sediment Controls (EPSCs) functionin	g correctly in the following locations:				
1.	Disturbed areas/material storage areas			□Yes	□No	
2.	Outfall points (or nearest accessible downstream point if an outfall	is inaccessible)		□Yes	□No	
3.	Construction ingress/egress points			□Yes	□No	
	If the answer is "No" for any of the above, please describe the problem and corrective actions to be taken. Otherwise, describe any pertinent observations:					
4.	Are (EPSCs) installed and maintained in the field per SWPPP? If "	No", describe below.		□Yes	□No	
Have site discharges caused an objectionable color contrast in the receiving stream (Permit section 5.3.2)?				□Yes	□No	
If "Yes", describe below the measures implemented to eliminate contrast. Have discharges from dewatering activities been managed by appropriate controls per Section 4.1.4 of the Permit? If				□Yes	□No	
7.	"No", describe below the measures to be implemented to achieve confidence of the construction activity at any location on-site has temporarily/perm per Section 3.5.3.2? If, "No", describe below each location and measures to be implemented to achieve of	anently ceased, was the area stabilized within	n 15 days	□Yes	□No	
8.	Are non-stormwater discharges (per Section 1.2.3) and housekeepin related debris litter, oils, fuels, building products, truck wash (per S "No", describe below the measures to be implemented to achieve of	ng measures such as storing chemicals, constitution 3.5.3.1 (f) and (g)) being properly ma		□Yes	□No	
9.	If a concrete washout facility is located on site, is it clearly identified describe below the measures to be implemented to achieve compliants.	ed on the project and maintained? If "No",	□ N/A	□Yes	□No	
10. Have all previous deficiencies been addressed? If not, describe the remaining deficiencies. Check if deficiencies/corrective measures have been reported on a previous form.				□Yes	□No	
Certif	ication and Signature (must be signed by the certified inspector and	the permittee per Sections 3.5.8.2 (g) and 7.	7.2 of the C	CGP)		
	fy under penalty of law that this report and all attachments are, to the ere are significant penalties for submitting false information, including					
	tor Name and Title (print or type):	Signature:	Date:		-	
Permit	ttee Name and Title (print or type):	Signature:	Date:			

CGP Inspection Worksheet for Twice-Weekly Inspections of Erosion Prevention and Sediment Controls

Purpose of this form/ Instructions

An inspection, as described in section 3.5.8.2.of the General Permit for Stormwater Discharges from Construction Activities ("Permit"), shall be performed at least twice every calendar week and documented on this form. Inspections shall be performed at least 72 hours apart. Where sites or portion(s) of construction sites have been temporarily stabilized, or runoff is unlikely due to winter conditions (e.g., site covered with snow or ice), such inspection only has to be conducted once per month until thawing results in runoff or construction activity resumes.

Inspectors performing the required twice weekly inspections must have an active certification by completing the "Fundamentals of Erosion Prevention and Sediment Control Level I" course. (http://www.tnepsc.org/). A copy of the certification or training record for inspector certification should be kept on site.

Qualified personnel, as defined in section 3.5.8.1 of the Permit (provided by the permittee or cooperatively by multiple permittees) shall inspect disturbed areas of the construction site that have not been finally stabilized, areas used for storage of materials that are exposed to precipitation, structural control measures, locations where vehicles enter or exit the site, and each outfall.

Disturbed areas and areas used for storage of materials that are exposed to precipitation shall be inspected for evidence of, or the potential for, pollutants entering the site's drainage system. Erosion prevention and sediment control measures shall be observed to ensure that they are operating correctly.

Outfall points (where discharges leave the site and/or enter waters of the state) shall be inspected to determine whether erosion prevention and sediment control measures are effective in preventing significant impacts to receiving waters. Where discharge locations are inaccessible, nearby downstream locations shall be inspected. Locations where vehicles enter or exit the site shall be inspected for evidence of offsite sediment tracking.

Based on the results of the inspection, any inadequate control measures or control measures in disrepair shall be replaced or modified, or repaired as necessary, before the next rain event if possible, but in no case more than 7 days after the need is identified.

Based on the results of the inspection, the site description identified in the SWPPP in accordance with section 3.5.1 of the Permit and pollution prevention measures identified in the SWPPP in accordance with section 3.5.2 of the Permit, shall be revised as appropriate, but in no case later than 7 days following the inspection. Such modifications shall provide for timely implementation of any changes to the SWPPP, but in no case later than 14 days following the inspection.

All inspections shall be documented on this Construction Stormwater Inspection Certification form. Alternative inspection forms may be used as long as the form contents and the inspection certification language are, at a minimum, equivalent to the division's form and the permittee has obtained a written approval from the division to use the alternative form. Inspection documentation will be maintained on site and made available to the division upon request. Inspection reports must be submitted to the division within 10 days of the request. If the division requests the Construction Stormwater Inspection Certification form to be submitted, the submitted form must contain the printed name and signature of the trained certified inspector and the person who meets the signatory requirements of section 7.7.2 of the Permit.

Trained certified inspectors shall complete inspection documentation to the best of their ability. Falsifying inspection records or other documentation or failure to complete inspection documentation shall result in a violation of this permit and any other applicable acts or rules.

(This page intentionally left blank)

7. Environmental Permits





STATE OF TENNESSEE DEPARTMENT OF TRANSPORTATION

ENVIRONMENTAL DIVISION

SUITE 900, JAMES K. POLK BUILDING 505 DEADERICK STREET NASHVILLE, TENNESSEE 37243-1402 (615) 741-3655

JOHN C. SCHROER
COMMISSIONER

GOVERNOR

GOVERNOR

September 22, 2014

Mr. Jimmy Smith
Natural Resource Section
Tennessee Department of Environment and Conservation
11th Floor William R. Snodgrass Tennessee Tower
312 Rosa L. Parks Avenue
Nashville, Tennessee 37243

Subject: Project # 67020-1214-94

PIN 115690.00 State Route 293

Bridge Over Branch LM 5.34

Overton County

Dear Mr. Smith:

The Tennessee Department of Transportation is proposing to replace State Route 293 Bridge at LM 5.34 over branch (Unnamed Creek) in Rickman, Overton County. The project involves the replacing the existing bridge with a 3-barrel 14 ft. x 9 ft. culvert and the roadway consists of two (2)- 12 ft. wide travel lanes, two (2)- 8 ft. wide shoulders. Also included within the project scope are the crossing/impact of one (1) stream and the impact of two (2) wetlands. There are three utilities going to be relocated within this scope are Town of Livingston Gas, Twin Lakes Telephone, and West Overton Water. The total proposed length of roadway construction and improvements equals 0.118 miles. In accordance with T.C.A. 69-3-108(b), this office is submitting form CN-1091 identifying where permits may be needed.

The primary purpose of the proposed project is to replace the existing bridge because the sufficiency rating is 48.3, which is below standards. The present bridge is not currently up to road design standard RD01-TS-2, based on present and projected Annual Average Daily Traffic (AADT).

Efforts were made during the planning and design phases of this project to avoid impacts to waters of the U.S. and waters of the State to the extent practicable, and to minimize impacts that were not avoidable. Mitigation for these impacts has been proposed on the project site, where practicable.

Mr. Jimmy Smith: September 22, 2014 Page 2

In a letter dated December 18, 2012, the United States Fish and Wildlife Service (USFWS) concluded, they concurred with TDOT's determination of "not likely to adversely affect" for the Indiana bat due to marginal habitat in the project area. USFWS is also unaware of any federally listed or proposed species that would be impacted by the project. They did make a recommendation that erosion and sediment control plan be prepared in accordance with National Pollutant Discharge Elimination System (NPDES) permitting program guidelines prior to initiation of any construction activity.

A search of the TDEC Division of Natural Areas, endangered species database, was conducted on May 21, 2012 and updated on September 18, 2014. This database search identified one (1) listed species within one mile and three (3) listed species within four miles of the proposed site. The identified species are not considered potentially present within the right-of-way and proposed (Best Management Practices) BMPs are sufficient to protect the species:

An email was sent from TDOT Ecology section to the Tennessee Wildlife Resource Agency (TWRA) on December 7, 2012, requesting information on species that may be present in the vicinity of the proposed project. In a response email dated December 10, 2012 (enclosed), TWRA stated that the BMP's would be sufficient to protect species under TWRA authority.

TDOT historian has conducted a survey to identify any resources either listed in or potentially eligible in the National Register of Historic Places. TDOT has worked with the State Historic Preservation Office (SHPO) on this survey to determine if any resources are eligible. TDOT archaeology survey has been conducted to identify potential sites within project area that meets SHPO Guidelines for Archaeological Resource Management Studies. TDOT did not find any archaeological sites within the project site.

In a coordination letter dated February 7, 2013, the SHPO stated that the area of potential effect for the subject project contains no architectural resources eligible for listing in the National Register of Historic Places. In a coordination letter dated February 19, 2013, the SHPO found TDOT's report meets Tennessee SHPO Standards and Guideline for Archaeological Resource Management Studies. TDOT has complied with section 106 of the National Historic Preservation Act.

In addition to the impacts referenced above, we are requesting that the Tennessee Department of Environment and Conservation and the Corps of Engineers include approval for all proposed outfall structures (ditches, pipes, etc.) associated with the proposed project in your permits.

It is the opinion of this office that all other aspects of the project not specifically mentioned in this letter meet the criteria for the General Permit for Wet Weather Conveyances. Please refer to the enclosed Form G for more information.

By copy of this letter, we are also requesting that the TDEC and Corps of Engineers please include approval of a potential temporary stream crossing in your permits. Temporary crossings will be located within right-of-way or easements. Copies of TDOT Standard Drawings EC-STR-25 (Temporary Road Stabilization and Temporary Culvert Crossing), EC-STR-30 (Instream Diversion without traffic), EC-STR-30A (Instream Diversion with traffic) are enclosed for your information and use.

Mr. Jimmy Smith: September 19, 2014 Page 3

This project is currently scheduled for the December 5, 2014 letting. We would greatly appreciate your initial review and request for additional information needed within 15 days of receipt of our application; and issuance of the permits as soon as possible.

If you have any questions or we can be of further assistance please contact me at (615) 253-0021 or Andrew Wisniewski at (615) 253-2545.

Sincerely,

Khalid Ahmed

Senior Transportation Project Specialist,

Environmental Permits Section

Enclosures

JLH: KMA: APW

CC:

Mr. Jimmy Smith, TDEC

Ms. Tammy Turley, USACE, Nashville District

ec:

Region 2

Ms. Jeanene Woodruff, TDEC

Mr. Ken Flynn, Region 2 Construction Office

Mr. Wesley Hughen, Region 2 Project Development

Mr. Jay Norris, HQ (Region 2) Construction Office

Mr. Tommy Paul, Region 2 Environmental Coordinator

Mr. Rob Howard, Region 2 Ecology Section

Mr. Hugh (Chip) Hannah, TDOT Compliance

Ms. Jennifer Stover, TDOT Compliance

Mr. John Hewitt, Natural Resources Office

Permit File

	WETLAND SUMMARY TABLE:											
	Ţ	ocation Info	ormation_			<u>lmp</u>	act Descriptio	<u>on</u>		<u>Mitigation</u>	<u>Description</u>	<u>Comments</u>
Location #	Feature Name	Latitude	Longitude	Stationing	Brief Impact Description	Impact Acreage to Waters of the US (ac.)	Notification	Temporary Wetland Impact Area (ac.)	Permanent Wetland Impact Area (ac.)	Wetland Debit (ac.)	Wetland Mitigation Bank Name	Location-Specific Miscellaneous Comments
1	WTL-1	36.2652°	-85.3795°	39+03-39+41	Partial Fill	0.067	N	0.000	0.067	N/A	N/A	Impact is about 0.1 acres , therefor mitigation is not proposed
1	WTL-2	36.2653°	-85.3798°	38+00-38+70	Fill	0.061	N	0.000	0.061	N/A	N/A	-
-	-	xx.xxxx°	XX.XXXX°	=	-	-	-	-	-	-	=	-
-	-	xx.xxxx°	xx.xxxx°	-	-	-	-	-	-	-	-	- -
-	-	xx.xxxx°	xx.xxxx°	-	-	-	-	-	-	-	-	-
					Project Totals:	0.128	-	0.000	0.128	0.00	-	-

FEATURE IMPACT TABLE:	Location #1 / WTL-1 and WTL-2
Location Information	
Location #	Location #1
Feature Name:	WTL-1 and WTL-2
Latitude:	36.2653°
Longitude:	-85.3798°
Stationing:	Sta. 38+00-39+41± (SR 293)
FEMA Floodplain Designation (if Zone AE, please enclose No-Rise Certification):	Zone X
Permits Required - TDEC:	ARAP: Meets the General ARAP criteria for the Construction and Removal of Minor Road Crossings. Will only cause de minimis degradation to water quality.
Permits Required - Corps:	<u>Pre-Construction Notification- Nationwide #14:</u> impacts wetlands or special aquatic site; therefore, Pre-Construction Notification is required.
Permits Required - TVA:	N/A
CN-1091 Section 6: Project Description	
6.1: Narrative description of project scope	Replace existing bridge
6.2: USGS Topographic Map	Please see enclosed
6.3: Resource photographs	Please refer to photographs 5,6,7 10,12,13, and 14 in the enclosed Environmental Boundaries Report
6.4: Existing feature characteristics	WTL-1 0.13 acre of wetland WTL-2 0.061 acre of wetland
	Please refer to the enclosed Environmental Boundaries Report for wetland characteristics WTL-1
6.5: Proposed feature characteristics	Partial fill of wetland due to bridge replacement project and new utility installation. Utilities include a telephone line (Twin Lakes Telephone) and water line (West Overton Water Company) Total permanent impact = 0.067 acre WTL-2 Fill wetland due to bridge replacement project and a new utility installation (Town of Livingston Gas) Total permanent impact = .061 acre Please refer to the enclosed Environmental Boundaries Report for more
	information
* Impact acreage to waters of the US (acres):	
6.6: Wetland delineation documentation	Please refer to the enclosed Environmental Boundaries Report
6.7: Water resource hydrologic and jurisdictional determination documentation	Please refer to the enclosed Environmental Boundaries Report
CN-1091 Section 7: Project Rationale	
Description of the need for the proposed activity	Please refer to the enclosed cover letter for project rationale
CN-1091 Section 8: Technical Information	
8.1: Detailed plans, specifications, etc. included for present conditions and proposed activity	Please see enclosed
8.2: Sequencing of events and construction methods for proposed activity and compensatory mitigation	 EPSC measures will be installed. Please refer to the enclosed EPSC sheets (9-9D). For the construction method at this location, please refer to the enclosed present layout (4), proposed layout (4B), profile (4C), and culvert cross section (8).
* Proposed impact mitigation:	MITIGATION NOT REQUIRED N/A
8.3: Depiction and narrative of EPSC measures	Please refer to the enclosed plan set, sheets 9-9D , for the EPSC plan sheets
CN-1091 Section 9: Water Resources Degradation (select one)	
My activity, as proposed, will not cause measurable degradation to water quality	
My activity, as proposed, will only cause de minimis degradation to water quality	х

My activity, as proposed, will cause more than de minimis degradation to water quality (i	1
selected, must complete Sections 10 and 11 below)	
Unsure / need more information	
CN-1091 Section 10: Detailed Alternative Analysis	
10.1: Analysis of reasonable alternatives	N/A
10.2: Discussion of social and economic consequences	N/A
10.3: Demonstration that degradation from alternative will not violate WQ criteria	N/A
CN-1091 Section 11: Compensatory Mitigation	
11.1: Detailed discussion of proposed compensatory mitigation	THE ACTIVITY WILL ONLY CAUSE DE MINIMIS DEGRADATION N/A
11.2: Description of how compensatory mitig. will result in no net loss of resource value	N/A
11.3: Detailed monitoring plan	N/A
11.4: Long-term protection measures for compensatory mitigation site	N/A

FEATURE IMPACT TABLE:	Location #1 / STR-1 (Unnamed Creek)
Location Information	
Location #	Location #1
Feature Name:	STR-1 (Unnamed Creek)
Latitude:	36.2653°
Longitude:	-85.3798°
Stationing:	Sta. 39+32 ± (SR 293)
FEMA Floodplain Designation (if Zone AE, please enclose No-Rise Certification):	Zone X
Permits Required - TDEC:	ARAP: Meets the General ARAP criteria for the Construction and Removal of Minor Road Crossings. Will only cause de minimis degradation to water quality.
Permits Required - Corps:	Pre-Construction Notification- Nationwide #14: Impacts are proposed to wetlands or special aquatic site; therefore, Pre- Construction Notification is required.
Permits Required - TVA:	N/A
CN-1091 Section 6: Project Description	
6.1: Narrative description of project scope	Replace existing bridge with 3-14'X9' box bridge
6.2: USGS Topographic Map	Please see enclosed
6.3: Resource photographs	Please refer to photographs 3,4,8, and 9 in the enclosed Environmental Boundaries Report
6.4: Existing feature characteristics	Existing structure: 21' x 40' single span bridge Existing open stream: 51 ft Total Existing Length: 72 ft Please refer to the enclosed Environmental Boundaries Report for stream characteristics
6.5: Proposed feature characteristics	Proposed structure: 52 ft of 3 @ 14' x 9' box culvert Proposed open stream: 20 ft Total proposed length: 72 ft
* Impact acreage to waters of the US (acres):	0.031
6.6: Wetland delineation documentation	attached
6.7: Water resource hydrologic and jurisdictional determination documentation	attached
CN-1091 Section 7: Project Rationale	
Description of the need for the proposed activity.	Please refer to the enclosed cover letter for project rationale
CN-1091 Section 8: Technical Information	i rease refer to the enclosed cover letter for project rationale
8.1: Detailed plans, specifications, etc. included for present conditions and proposed activity	Please see enclosed plans
8.2: Sequencing of events and construction methods for proposed activity and compensatory mitigation	 EPSC measures will be installed. Please refer to the enclosed EPSC sheets (9 9D). For the construction method at this location, please refer to the enclosed present layout (4), proposed layout (4B), and profile (4C), and culvert cross section (8).
* Proposed impact mitigation:	MITIGATION NOT REQUIRED N/A
8.3: Depiction and narrative of EPSC measures	Please refer to the enclosed plan set, sheets 9-9D, for the EPSC plan sheets
CN-1091 Section 9: Water Resources Degradation (select one)	
My activity, as proposed, will not cause measurable degradation to water quality	
My activity, as proposed, will only cause de minimis degradation to water quality	Х
My activity, as proposed, will cause more than de minimis degradation to water quality (in selected, must complete Sections 10 and 11 below)	
Unsure / need more information	
CN-1091 Section 10: Detailed Alternative Analysis	
10.1: Analysis of reasonable alternatives	N/A
10.2: Discussion of social and economic consequences	N/A
10.2. Discussion of social and economic consequences 10.3: Demonstration that degradation from alternative will not violate WQ criteria	N/A
CN-1091 Section 11: Compensatory Mitigation	
11.1: Detailed discussion of proposed compensatory mitigation	THE ACTIVITY WILL ONLY CAUSE DE MINIMIS DEGRADATION N/A
11.2: Description of how compensatory mitig. will result in no net loss of resource value	N/A
11.3: Detailed monitoring plan	N/A N/A
11.4: Long-term protection measures for compensatory mitigation site	IN/A

FEATURE IMPACT TABLE:	Location #1 / STR-1
<u>Location Information</u>	
Location #	Location #1
Feature Name:	STR-1
Latitude:	36.2653°
Longitude:	-85.3798°
Stationing:	Sta. 37+00-43+00± (SR 293)
FEMA Floodplain Designation (if Zone AE, please enclose No-Rise Certification):	Zone X
Permits Required - TDEC:	ARAP: Meets the General ARAP criteria for the Utility Line Crossings. Will only cause de minimis degradation to water quality.
Permits Required - Corps:	Pre-Construction Notification- Nationwide #12:
Permits Required - TVA:	N/A
CN-1091 Section 6: Project Description	
6.1: Narrative description of project scope	Relocate three utilities, Town of Livingston Gas, Twin Lakes Telephone, and West Overton Water.
6.2: USGS Topographic Map	Please see enclosed
6.3: Resource photographs	Please refer to photographs 3,4,8, and 9 in the enclosed Environmental
o.s. nessarce protographs	Boundaries Report
	Town of Livingston Gas
	Crosses STR-1 on southwest side of bridge
	Twin Lakes Telephone
6.4: Existing feature characteristics	Crosses STR-1 on the northeast side of bridge
	West Overton Water
	Crosses STR-1 on northeast side of bridge. Please refer to the enclosed Environmental Boundaries Report for stream
	characteristics
	Town of Livingston Gas
	Moving gas line farther to southeast to 5' inside R.O.W. Existing line to be
	retired in place.
	Twin Lakes Telephone
	Moving lines slightly to the northeast, inside of water line
6.5: Proposed feature characteristics	West Overton Water
	Moving farther to the northeast to 3' inside R.O.W and outside of telephone
	line. Existing line to be retired in place.
	Please refer to the enclosed Environmental Boundaries Report for stream
	characteristics
* Impact acreage to waters of the US (acres):	
6.6: Wetland delineation documentation	N/A
6.7: Water resource hydrologic and jurisdictional determination documentation	N/A
CN-1091 Section 7: Project Rationale	
Description of the need for the proposed activity	Please refer to the enclosed cover letter for project rationale
CN-1091 Section 8: Technical Information	
8.1: Detailed plans, specifications, etc. included for present conditions and proposed activity	Please see enclosed
9.2: Sequencing of events and construction methods for presented activity, and	1. EPSC measures will be installed. Please refer to the enclosed EPSC sheets (9
8.2: Sequencing of events and construction methods for proposed activity and	9D).
compensatory mitigation	
* Proposed impact mitigation:	MITIGATION NOT REQUIRED N/A
8.3: Depiction and narrative of EPSC measures	Please refer to the enclosed plan set, sheets 9-9D , for the EPSC plan sheets
CN-1091 Section 9: Water Resources Degradation (select one)	
My activity, as proposed, will not cause measurable degradation to water quality	
My activity, as proposed, will only cause de minimis degradation to water quality	х
My activity, as proposed, will cause more than de minimis degradation to water quality (i	
selected, must complete Sections 10 and 11 below) Unsure / need more information	
CN-1091 Section 10: Detailed Alternative Analysis	
10.1: Analysis of reasonable alternatives	N/A
20.2.7 maryolo of reasonable afternatives	ייניון

10.2: Discussion of social and economic consequences	N/A
10.3: Demonstration that degradation from alternative will not violate WQ criteria	N/A
CN-1091 Section 11: Compensatory Mitigation	
	THE ACTIVITY WILL ONLY CAUSE DE MINIMIS DEGRADATION N/A
11.2: Description of how compensatory mitig. will result in no net loss of resource value	N/A
11.3: Detailed monitoring plan	N/A
11.4: Long-term protection measures for compensatory mitigation site	N/A



STATE OF TENNESSEE DEPARTMENT OF ENVIRONMENT AND CONSERVATION DIVISION OF WATER RESOURCES

William R. Snodgrass - Tennessee Tower 312 Rosa L. Parks Avenue, 11th Floor Nashville, Tennessee 37243-1102

October 24, 2014

Mr. Andrew Wisniewski Graduate Transportation Associate Tennessee Department of Transportation 505 Deaderick St., Suite 900 Nashville, TN 37243

Subject:

General Permits for Minor Alterations to Wetlands, Utility Line Crossings, and Construction and Removal of Minor Road Crossings

File # NRS14.262, NRS14.262A, NRS14.262B

Tennessee Department of Transportation (TDOT), Project #67020-1214-94 PIN #115690.00

State Route 293 Replace Bridge at LM 5.34 Over Unnamed Creek,

Rickman, Overton County, Tennessee

Dear Mr. Wisniewski:

We have reviewed your proposal to replace the State Route 293 bridge by widening current roadway to 52 feet over stream crossing and fill 0.128 cumulative acres of wetlands to accomodate the installation of the new bridge with a 3-14 ft. x 9 ft. barrel culvert and the relocation of adjacent utility lines using directional boring.. The attached Notice of Coverage authorizes the work as proposed.

This activity is governed by the following three permits; *Minor Alterations to Wetlands, Utility Line Crossings, and Construction and Removal of Minor Road Crossings.* The work must be accomplished in conformance with accepted plans and information submitted in support of application NRS14.262 and the limitations and conditions set forth in the general permit. It is the responsibility of the permittee to ensure that all contractors involved with this project have read and understand the permit conditions before the project begins.

The General Permit for Minor Alterations to Wetlands shall not adversely affect the functions and classified use support of other waters of the State. This permit has specific limits to the amount of wetlands that can be altered. It can not be used in incremental means to combine with other projects to alter larger areas of wetlands. In addition, adequate erosion controls must be installed prior to construction and maintained during construction of the project. All disturbed areas must be re-vegetated or otherwise stabilized upon completion of construction.

The General Permit for Utility Line Crossings Please note that construction activities must be accomplished in a manner that prevents erosion and stabilizes both the streambed and stream bank, if disturbed. Fill activities shall be separated from flowing waters and all contours must be returned to preproject conditions. In addition, adequate erosion controls must be installed prior to construction and maintained during construction of the project. All disturbed areas must be revegetated or otherwise stabilized upon completion of construction. Please make the necessary provisions for these circumstances.

Annual Maintenance and Coverage Termination

Effective July 1, 2014, permit fees for Aquatic Resource Alteration General Permits have been revised. Annual maintenance fees are now required for projects that exceed one year of coverage. For every subsequent year coverage is maintained, the applicant will be assessed this fee, due upon receipt of invoice. Please note that this maintenance fee does not grant the right to extend coverage past the expiration date of the General Permit itself.

Permittees wishing to terminate coverage must submit a completed notice of termination (NOT) form, which is available on the division's webpage at http://www.tn.gov/environment/permits/arap.shtml. The division will review the NOT for completeness and accuracy and, when necessary, investigate the proposed site for which the NOT was submitted. A complete NOT should include photodocumentation of the finished project area. The division will notify the applicant that either the NOT form was received and accepted, or that the permit coverage is not eligible for termination (due to existing deficiencies) and has not been terminated.

Because these three General Permits expires on June 30, 2015 (less than one year after NRS14.262 notice of coverage issuance), the proposed activity covered under this NOC will not be subject to an annual maintenance fee. Authorization under this NOC cannot be extended beyond the expiration date. If all work is not completed on or before June 30, 2015 it is the applicants responsibility to apply for additional coverage.

Thank you for your time and consideration. If you have any questions please contact the permit coordinator, Ms. Caitlin Elam, by e-mail at *Caitlin.Elam@tn.gov* or by phone at (615) 532-0359.

Sincerely,

Jimmy R. Smith

Manager, Natural Resources Unit

Encl:

NOC and copy of general permit

CC: DWR, Cookeville Environmental Field Office

U.S. Army Corps of Engineers, Nashville Regulatory Branch

Mr. Khalid Ahmed, Roadway Specialist 3, Tennessee Department of Transportation

Environmental.NPDES.TDOT@tn.gov

File copy



Under the Aquatic Resource Alteration

General Permit for Minor Alterations to Wetlands

Tennessee Department of Environment and Conservation Division of Water Resources William R. Snodgrass – Tennessee Tower 312 Rosa L. Parks Avenue, 11th Floor Nashville, Tennessee 37243

ARAP - NRS14.262

Under authority of the Tennessee Water Quality Control Act of 1977 (TWQCA, T.C.A. 69-3-101 et seq.) the Division of Water Resources has determined the activity described below would not violate applicable water quality standards.

This activity is governed by the *General Permit for Minor Alterations to Wetlands* (effective July 1, 2010) issued pursuant to the TWQCA. The work must be accomplished in conformance with accepted plans, specifications, data and other information submitted in support of application NRS14.262 and the terms and conditions set forth in the general permit.

PERMITTEE:

Tennessee Department of Transportation (TDOT)

AUTHORIZED WORK:

Replace State Route 293 span bridge by permanently filling 0.128

cumulative acres of two separate wetlands to accomodate the

installation of new culverted bridge.

LOCATION:

State Route 293 at LM 5.34, Overton County

Latitude: 36.2653

Longitude: -85.3798

WATERBODY NAME:

Unnamed tributary to Spring Creek

EFFECTIVE DATE: 24-OCT-14

EXPIRATION DATE: 30-JUN-15

This does not preclude requirements of other federal, state or local laws. In particular, work shall not commence until the applicant has received the federal §404 permit from the U. S. Army Corps of Engineers, a §26a permit from the Tennessee Valley Authority or authorization under a Tennessee NPDES Storm Water Construction Permit where necessary. This permit may also serve as a §401 water quality certification (pursuant to 40 C.F.R. §121.2). The planned activity was reviewed and the division has reasonable assurance that the activity will be conducted in a manner that will not violate applicable water quality standards (T.C.A. § 69-3-101 et seq. or of § 301, 302, 303, 306 or 307 of *The Clean Water Act*).

The state of Tennessee may modify, suspend or revoke this authorization or seek modification or revocation should the state determine that the activity results in more than an insignificant violation of applicable water quality standards or violation of the TWQCA. Failure to comply with permit terms may result in penalty in accordance with T.C.A. §69-3-115.



Under the Aquatic Resource Alteration

General Permit for Utility Line Crossings

Tennessee Department of Environment and Conservation Division of Water Resources William R. Snodgrass – Tennessee Tower 312 Rosa L. Parks Avenue, 11th Floor Nashville, Tennessee 37243

ARAP - NRS14.262A

Under authority of the Tennessee Water Quality Control Act of 1977 (TWQCA, T.C.A. 69-3-101 <u>et seq.</u>) the Division of Water Resources has determined the activity described below would not violate applicable water quality standards.

This activity is governed by the *General Permit for Utility Line Crossings* (effective July 1, 2010) issued pursuant to the TWQCA. The work must be accomplished in conformance with accepted plans, specifications, data and other information submitted in support of application NRS14.262A and the terms and conditions set forth in the general permit.

PERMITTEE:

Tennessee Department of Transportation (TDOT)

AUTHORIZED WORK:

Replace SR 293 bridge by relocating three adjacent utility lines using directional boring underneath an unnamed tributary to Spring Creek. The utility lines to be relocated include the existing above ground telephone line, underground gas line, and underground water line.

LOCATION:

State Route 293 at LM 5.34, Overton County

Latitude: 36.2653

Longitude: -85.3798

WATERBODY NAME:

Unnamed tributary to Spring Creek

EFFECTIVE DATE: 24-OCT-14

EXPIRATION DATE: 30-JUN-15

This does not preclude requirements of other Federal, State or Local laws. In particular, work shall not commence until the applicant has received the Federal §404 permit from the U. S. Army Corps of Engineers, a §26a permit from the Tennessee Valley Authority or authorization under a Tennessee NPDES Storm Water Construction Permit where necessary. This permit may also serve as a §401 water quality certification (pursuant to 40 C.F.R. §121.2). The planned activity was reviewed and the division has reasonable assurance that the activity will be conducted in a manner that will not violate applicable water quality standards (T.C.A. § 69-3-101 et seq. or of § 301, 302, 303, 306 or 307 of *The Clean Water Act*).

The state of Tennessee may modify, suspend or revoke this authorization or seek modification or revocation should the state determine that the activity results in more than an insignificant violation of applicable water quality standards or violation of the TWQCA. Failure to comply with permit terms may result in penalty in accordance with T.C.A. §69-3-115.



Under the Aquatic Resource Alteration

General Permit for Construction and Removal of Minor Road Crossings

Tennessee Department of Environment and Conservation Division of Water Resources William R. Snodgrass – Tennessee Tower 312 Rosa L. Parks Avenue, 11th Floor Nashville, Tennessee 37243

ARAP - NRS14.262B

Under authority of the Tennessee Water Quality Control Act of 1977 (TWQCA, T.C.A. 69-3-101 et seq.) the Division of Water Resources has determined the activity described below would not violate applicable water quality standards.

This activity is governed by the *General Permit for Construction and Removal of Minor Road Crossings* (effective July 1, 2010) issued pursuant to the TWQCA. The work must be accomplished in conformance with accepted plans, specifications, data and other information submitted in support of application NRS14.262B and the terms and conditions set forth in the general permit.

PERMITTEE:

Tennessee Department of Transportation (TDOT)

AUTHORIZED WORK:

Replace SR 293 bridge by widening current roadway to 52 feet over stream crossing to accommodate the installation of 3-14 ft. x 9 ft. barrel

culvert.

LOCATION:

SR 293 at LM 5.34, Overton County

Latitude: 36.2653

Longitude: -85.3798

WATERBODY NAME:

Unnamed tributary to Spring Creek

EFFECTIVE DATE: 24-OCT-14

EXPIRATION DATE: 30-JUN-15

This does not preclude requirements of other federal, state or local laws. In particular, work shall not commence until the applicant has received the federal §404 permit from the U. S. Army Corps of Engineers, a §26a permit from the Tennessee Valley Authority or authorization under a Tennessee NPDES Storm Water Construction Permit where necessary. This permit may also serve as a §401 water quality certification (pursuant to 40 C.F.R. §121.2). The planned activity was reviewed and the division has reasonable assurance that the activity will be conducted in a manner that will not violate applicable water quality standards (T.C.A. § 69-3-101 et seq. or of § 301, 302, 303, 306 or 307 of *The Clean Water Act*).

The state of Tennessee may modify, suspend or revoke this authorization or seek modification or revocation should the state determine that the activity results in more than an insignificant violation of applicable water quality standards or violation of the TWQCA. Failure to comply with permit terms may result in penalty in accordance with T.C.A. §69-3-115.

8. Ecology Report





STATE OF TENNESSEE DEPARTMENT OF TRANSPORTATION

ENVIRONMENTAL DIVISION

SUITE 900, JAMES K. POLK BUILDING 505 DEADERICK STREET NASHVILLE, TENNESSEE 37243-1402 (615) 741-3655

JOHN C. SCHROER
COMMISSIONER

BILL HASLAM GOVERNOR

MEMORANDUM

To: Frank Rainear

TDOT Design Division

From: Christina Richards

Ecology Section

Date: 18 December 2012

Subject: Environmental Boundaries and mitigation design for: Overton County:

Bridge over Branch at L.M. 5.34; PE No. 67020-1214-94; PIN 115690.00

An ecological evaluation of the subject project has been conducted with the following results:

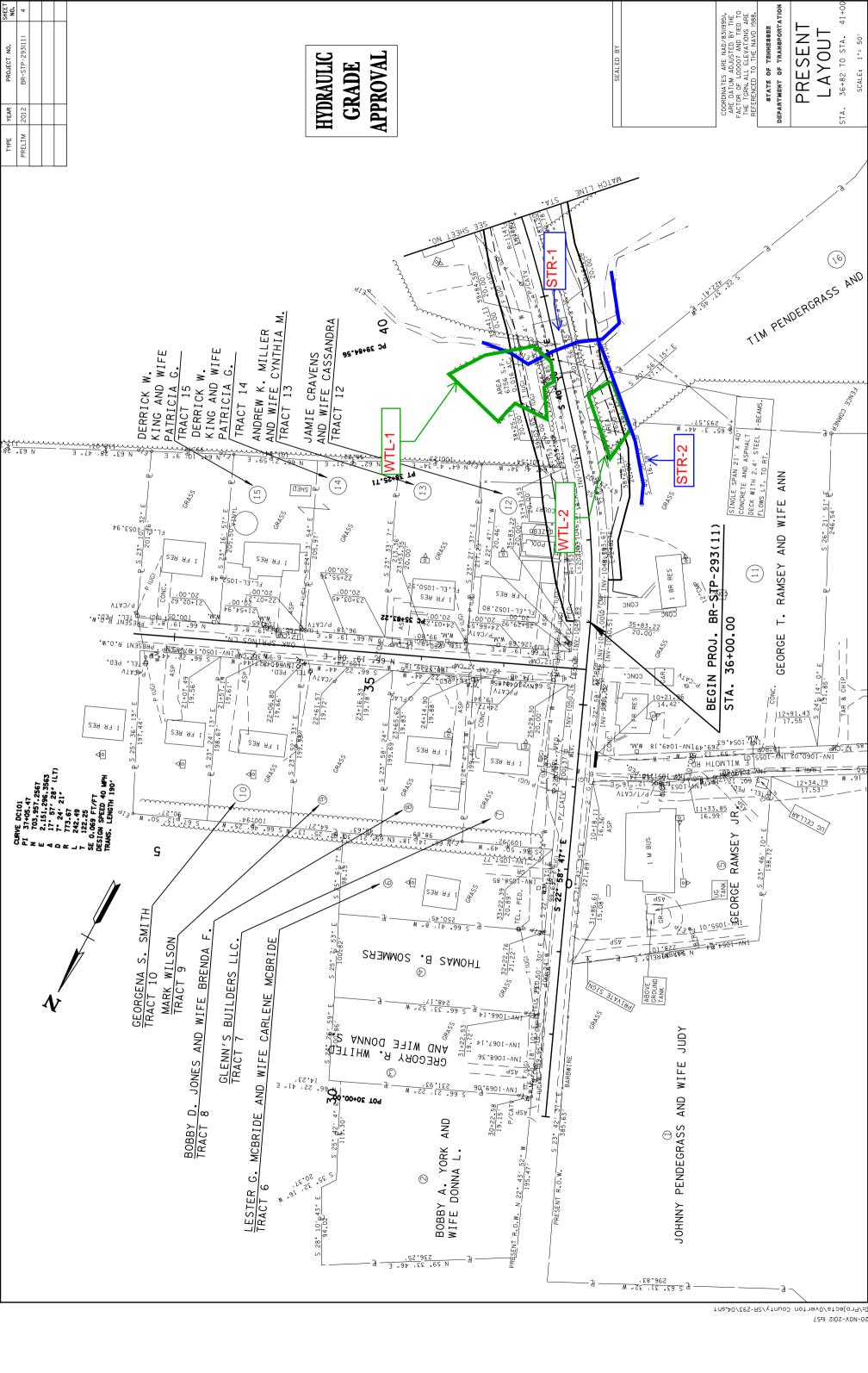
<u>x</u> Wetlands present: There are two (2) wetlands present within the project impact area. WTL-1 is adjacent to STR-1 and will be temporarily or permanently impacted. WTL-2 is inbetweent the toe of the slope for the road and STR-2. Calculate the amount of temporary and permanent impacts to allow for proper mitigation plans. Place orange fencing around edge of ROW to prevent further mitigation requirements. Please see the field data sheet for details of these wetlands.

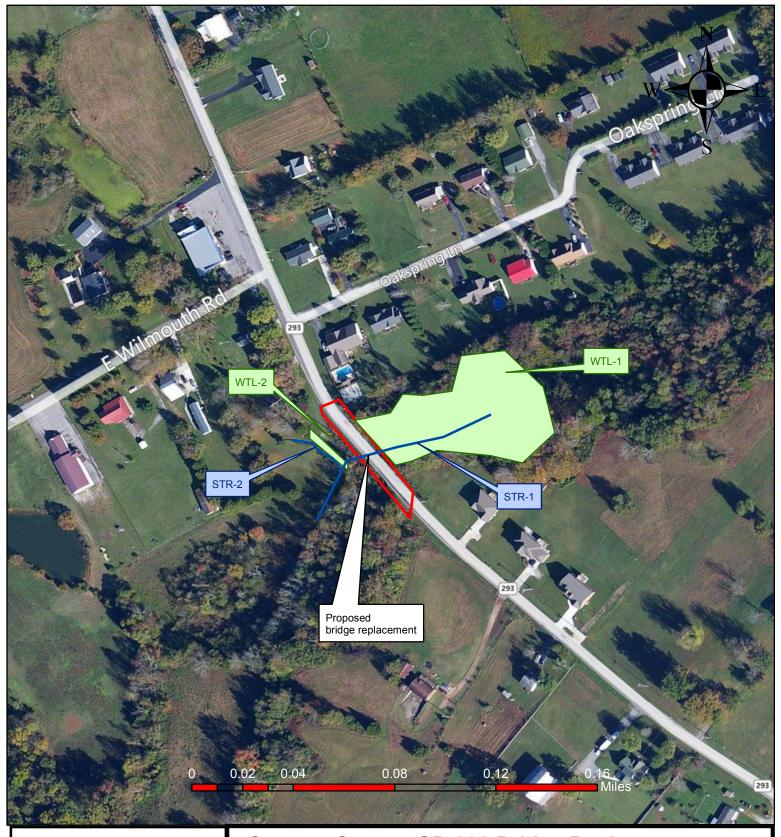
x Streams present: There are two streams present within the project impact area. STR-2 runs alongside WTL-2 and is parallel to the toe of slope. Place orange fencing along stream to prevent impacts and subsequent mitigation. Please see the field data sheets for details of these streams.

x Protected species identified within four miles: There is one listed species within one mile of and three (3) listed species within 4 miles of the project impact area. USFWS and TWRA have both stated the best management practices are sufficient to protect these species. Please see the species review form for a list and details of these species.

If you have any questions or comments please contact me at Christina.Richards@tn.gov or 615-253-8690. Thank you very much.

Copy: Permits: Memo, Photos, topo, field data sheets, mitigation plan, speices review form Project file: Memo, Photos, topo, field data sheets, mitigation plan, speices review form







Overton County, SR-293 Bridge Replacement over Branch at LM 5.34
6 August 2012
USGS Windle Quadrangle
P.E. 67020-0214-94
PIN 115690.00

Project: Overton SR-283 Bridge over Branch; PE 67020-0214-94; PIN 115690.00

Date of survey: 23 May 2012 Biologist: C. Richards Affiliation: TDOT

1-Station: from plans	n/a
2-Map label and name	STR-1
3-Latitude/Longitude	85°22'47.61"W 36°15'54.74"N
4-Potential impact	
1	Crossing
5-Feature description: what is it	D
	Perennial stream
blue-line on topo? (y/n)	No Yes
defined channel (y/n)	
straight or meandering channel bottom width	Meandering 6' – 10'
top of bank width	15' – 18'
bank height and slope ratio	13 – 18
avg. gradient of stream (%)	Low
substratum	Sand/silt – 90%; cobble – 10%
riffle/run/pool width of buffer zone	Run and pool no riffles Both banks about 40' to mowed grass
water flow	Yes
water flow water depth	6" – 3' (in pools)
water depth water width	3'-6'
general water quality	Marginal
OHWM indicators	Cut banks
groundwater connection	Yes
bank stability: LB, RB	Both banks moderately stable
bank stability. LB, KB	
dominant species: LB, RB	Salix nigra, acer rubrum, red cedar, hazel alder, sedges, Liquidambar styraciflua, and Platanus occidentalis
overhead canopy (%)	50%
benthos	Physa spp.
fish	Minnows
algae or other aquatic life	None
habitat assessment score	Marginal - 93
photo number (s)	8,9
rainfall information	No data available. Surrounding stations not reporting
6- HUC code & name (12-digit)	051301060207 - Spring Creek
7-Confirmed by:	
8-Mitigation	No_x : (include on Form J)
9-ETW	No_x Yes
10-303 (d) List	No. v
	Nox Yes: Habitat Siltation
11-Notes Estimate size (acres) of lake or pond if applicable; provide any pertinent information needed to better describe feature; indicate if hydrologic determination form completed	Stream runs through wetland on one side. It is over-widened at bridge crossing. Stream has not been assessed by TDEC. Stream needs a low flow channel to prevent over-widening of the stream. Use standard drawing STD-17-20.

HABITAT ASSESSMENT FIELD DATA SHEET—HIGH GRADIENT STREAMS

STREAM NAME STR-1	LOCATION Overton Co. SR-293 at L.M. 5.34			
SITE ID #_ REACH ID _	STREAM CLASS			
UTM N UTM E _	RIVER BASIN Roaring River			
STORET#	AGENCY TDOT			
INVESTIGATORS C. Richards				
FORM COMPLETED BY C. Richards		N FOR SURVEY Replacement		

	Habitat		Condition	Category			
	Parameter	Optimal	Suboptimal	Marginal	Poor		
	1. Epifaunal Substrate/ Available Cover	Greater than 70% of substrate favorable for epifaunal colonization and fish cover; mix of snags, submerged logs, undercut banks, cobble or other stable habitat and at stage to allow full colonization potential (i.e., logs/snags that are not new fall and not transient).	40-70% mix of stable habitat; well-suited for full colonization potential; adequate habitat for maintenance of populations; presence of additional substrate in the form of newfall, but not yet prepared for colonization (may rate at high end of scale).	availability less than desirable; substrate frequently disturbed or removed. additional substrate in the form of newfall, but not yet prepared for colonization (may rate at nigh end of scale).			
	SCORE 4	20 19 18 17 16	15 14 13 12 11	10 9 8 7 6	5 4 3 2 1 0		
sampling reach	2. Embeddedness	Gravel, cobble, and boulder particles are 0- 25% surrounded by fine sediment. Layering of cobble provides diversity of niche space.	Gravel, cobble, and boulder particles are 25- 50% surrounded by fine sediment.	Gravel, cobble, and boulder particles are 50- 75% surrounded by fine sediment.	Gravel, cobble, and boulder particles are more than 75% surrounded by fine sediment.		
ed ir	score 5	20 19 18 17 16	15 14 13 12 11	10 9 8 7 6	5 4 3 2 1 0		
Parameters to be evaluated in sampling reach	3. Velocity/Depth Regime	All four velocity/depth regimes present (slow-deep, slow-shallow, fast-deep, fast-shallow). (Slow is < 0.3 m/s, deep is > 0.5 m.)	Only 3 of the 4 regimes present (if fast-shallow is missing, score lower than if missing other regimes).	Only 2 of the 4 habitat regimes present (if fast-shallow or slow-shallow are missing, score low).	Dominated by 1 velocity/ depth regime (usually slow-deep).		
aram	SCORE 8	20 19 18 17 16	15 14 13 12 11	10 9 8 7 6	5 4 3 2 1 0		
P ₂	4. Sediment Deposition	Little or no enlargement of islands or point bars and less than 5% of the bottom affected by sediment deposition.	Some new increase in bar formation, mostly from gravel, sand or fine sediment; 5-30% of the bottom affected; slight deposition in pools.	Moderate deposition of new gravel, sand or fine sediment on old and new bars; 30-50% of the bottom affected; sediment deposits at obstructions, constrictions, and bends; moderate deposition of pools prevalent. Heavy deposits of material, increas development; modevelopment; m			
	SCORE 4	20 19 18 17 16	15 14 13 12 11	10 9 8 7 6	5 4 3 2 1 0		
	5. Channel Flow Status	Water reaches base of both lower banks, and minimal amount of channel substrate is exposed.	Water fills >75% of the available channel; or <25% of channel substrate is exposed.	Water fills 25-75% of the available channel, and/or riffle substrates are mostly exposed.	Very little water in channel and mostly present as standing pools.		
	SCORE 10	20 19 18 17 16	15 14 13 12 11	10 9 8 7 6	5 4 3 2 1 0		

HABITAT ASSESSMENT FIELD DATA SHEET—HIGH GRADIENT STREAMS

	Habitat		Condition	Category			
[Parameter	Optimal	Suboptimal	Marginal	Poor		
	6. Channel Alteration	Channelization or dredging absent or minimal; stream with normal pattern.	Some channelization present, usually in areas of bridge abutments; evidence of past channelization, i.e., dredging, (greater than past 20 yr) may be present, but recent channelization is not present.	Channelization may be extensive; embankments or shoring structures present on both banks; and 40 to 80% of stream reach channelized and disrupted.	Banks shored with gabion or cement; over 80% of the stream reach channelized and disrupted. Instream habitat greatly altered or removed entirely.		
	SCORE 18	20 19 18 17 16	15 14 13 12 11	10 9 8 7 6	5 4 3 2 1 0		
ng reach	7. Frequency of Riffles (or bends)	Occurrence of riffles relatively frequent; ratio of distance between riffles divided by width of the stream <7:1 (generally 5 to 7); variety of habitat is key. In streams where riffles are continuous, placement of boulders or other large, natural obstruction is important.	Occurrence of riffles infrequent; distance between riffles divided by the width of the stream is between 7 to 15.	Occasional riffle or bend; bottom contours provide some habitat; distance between riffles divided by the width of the stream is between 15 to 25.	Generally all flat water or shallow riffles; poor habitat; distance between riffles divided by the width of the stream is a ratio of >25.		
mpli	SCORE 5	20 19 18 17 16	15 14 13 12 11	10 9 8 7 6	5 4 3 2 1 0		
Parameters to be evaluated broader than sampling reach	8. Bank Stability (score each bank) Note: determine left or right side by facing downstream.	Banks stable; evidence of erosion or bank failure absent or minimal; little potential for future problems. <5% of bank affected.	Moderately stable; infrequent, small areas of erosion mostly healed over. 5-30% of bank in reach has areas of erosion.	equent, small areas of ion mostly healed r. 5-30% of bank in erosion potential during			
e As	SCORE ⁴ LB)	Left Bank 10 9	8 7 6	5 4 3	2 1 0		
to be	SCORE 5 RB)	Right Bank 10 9	8 7 6	5 4 3	2 1 0		
Parameters	9. Vegetative Protection (score each bank)	More than 90% of the streambank surfaces and immediate riparian zone covered by native vegetation, including trees, understory shrubs, or nonwoody macrophytes; vegetative disruption through grazing or mowing minimal or not evident; almost all plants allowed to grow naturally.	70-90% of the streambank surfaces covered by native vegetation, but one class of plants is not well-represented; disruption evident but not affecting full plant growth potential to any great extent; more than one-half of the potential plant stubble height remaining.	50-70% of the streambank surfaces covered by vegetation; disruption obvious; patches of bare soil or closely cropped vegetation common; less than one- half of the potential plant stubble height remaining.	Less than 50% of the streambank surfaces covered by vegetation; disruption of streambank vegetation is very high; vegetation has been removed to 5 centimeters or less in average stubble height.		
	SCORE 8 LB)	Left Bank 10 9	8 7 6	5 4 3	2 1 0		
	SCORE 8 RB)	Right Bank 10 9	8 7 6	5 4 3	2 1 0		
	10. Riparian Vegetative Zone Width (score each bank riparian zone)	Width of riparian zone >18 meters; human activities (i.e., parking lots, roadbeds, clear-cuts, lawns, or crops) have not impacted zone.	Width of riparian zone 12-18 meters; human activities have impacted zone only minimally.	Width of riparian zone 6- 12 meters; human activities have impacted zone a great deal.	Width of riparian zone <6 meters: little or no riparian vegetation due to human activities.		
	SCORE 7 LB)	Left Bank 10 9	8 7 6	5 4 3	2 1 0		
1	SCORE 7 RB)	Right Bank 10 9	8 7 6	5 4 3	2 1 0		

Total Score _ 93

Project: Overton SR-283 Bridge over Branch; PE 67020-0214-94; PIN 115690.00

Date of survey: 23 May 2012 Biologist: C. Richards Affiliation: TDOT

1 Station C	7/0
1-Station: from plans	n/a
2-Map label and name	STR-2
3-Latitude/Longitude	
4-Potential impact	Relocation
5-Feature description:	
what is it	Perennial stream
blue-line on topo? (y/n)	No
defined channel (y/n)	Yes
straight or meandering	Straight
channel bottom width	2'-3'
top of bank width	2'-3'
bank height and slope ratio	1' 1:1
avg. gradient of stream (%)	<1%
substratum	Sand/silt – 70%; cobble – 10%; boulders – 20%
riffle/run/pool	Riffle/run – no pools
width of buffer zone	LB – 50' to road; RB >100 but first 60' is mowed grass
water flow	Yes
water depth	1"-3"
water width	1'
general water quality	Marginal
OHWM indicators	None
groundwater connection	Yes
bank stability: LB, RB	Both banks are highly eroded
dominant species: LB, RB	RB – grass (mowed); LB – jewel weed, sweetgum, black willow, sedges
overhead canopy (%)	0% until junction with STR-1, then 40%
benthos	Physa, leeches
fish	None
algae or other aquatic life	None
habitat assessment score	57 - Marginal
photo number (s)	13, 14
rainfall information	No data available. Surrounding stations not reporting
6- HUC code & name	
(12-digit)	051301060207 - Spring Creek
7-Confirmed by:	
8-Mitigation	No_x : (include on Form J)
9-ETW	No_x Yes
10-303 (d) List	Nox Yes: Habitat Siltation
11-Notes Estimate size (acres) of lake or pond if applicable; provide any pertinent information needed to better describe feature; indicate if hydrologic determination form completed	Impacts are unknown due to no plans available. Place orange construction fencing around the edge of the stream to prevent impacts.

HABITAT ASSESSMENT FIELD DATA SHEET—HIGH GRADIENT STREAMS

STREAM NAME STR-2	LOCATION Overton Co. SR-293 at L.M. 5.34			
SITE ID #_ REACH ID _	STREAM CLASS			
UTM N UTM E _	RIVER BASIN Roaring River			
STORET#	AGENCY TDOT			
INVESTIGATORS C. Richards				
FORM COMPLETED BY C. Richards	DATE 5-23-12 REASON FOR SURVEY TIME 9:30 AM Bridge Replacement			

	Habitat		Condition	Category		
	Parameter	Optimal	Suboptimal	Marginal	Poor	
	1. Epifaunal Substrate/ Available Cover	Greater than 70% of substrate favorable for epifaunal colonization and fish cover; mix of snags, submerged logs, undercut banks, cobble or other stable habitat and at stage to allow full colonization potential (i.e., logs/snags that are not new fall and not transient).	40-70% mix of stable habitat; well-suited for full colonization potential; adequate habitat for maintenance of populations; presence of additional substrate in the form of newfall, but not yet prepared for colonization (may rate at high end of scale).	20-40% mix of stable habitat; habitat availability less than desirable; substrate frequently disturbed or removed.	Less than 20% stable habitat; lack of habitat is obvious; substrate unstable or lacking.	
	SCORE 6	20 19 18 17 16	15 14 13 12 11	10 9 8 7 6	5 4 3 2 1 0	
sampling reach	2. Embeddedness	Gravel, cobble, and boulder particles are 0- 25% surrounded by fine sediment. Layering of cobble provides diversity of niche space.	Gravel, cobble, and boulder particles are 25- 50% surrounded by fine sediment.	Gravel, cobble, and boulder particles are 50-75% surrounded by fine sediment.	Gravel, cobble, and boulder particles are more than 75% surrounded by fine sediment.	
ed in	score 4	20 19 18 17 16	15 14 13 12 11	10 9 8 7 6	5 4 3 2 1 0	
Parameters to be evaluated in sampling reach	3. Velocity/Depth Regime	All four velocity/depth regimes present (slow-deep, slow-shallow, fast-deep, fast-shallow). (Slow is < 0.3 m/s, deep is > 0.5 m.)	Only 3 of the 4 regimes present (if fast-shallow is missing, score lower than if missing other regimes).	Only 2 of the 4 habitat regimes present (if fast-shallow or slow-shallow are missing, score low).	Dominated by 1 velocity/ depth regime (usually slow-deep).	
arame	SCORE 4	20 19 18 17 16	15 14 13 12 11	10 9 8 7 6	5 4 3 2 1 0	
P ₂	4. Sediment Deposition	Little or no enlargement of islands or point bars and less than 5% of the bottom affected by sediment deposition.	Some new increase in bar formation, mostly from gravel, sand or fine sediment; 5-30% of the bottom affected; slight deposition in pools.	Moderate deposition of new gravel, sand or fine sediment on old and new bars; 30-50% of the bottom affected; sediment deposits at obstructions, constrictions, and bends; moderate deposition of pools prevalent. Heavy deposits of material, increase development; moderate development; moderate development; moderate deposition of deposition.		
	SCORE 3	20 19 18 17 16	15 14 13 12 11	10 9 8 7 6	5 4 3 2 1 0	
	5. Channel Flow Status	Water reaches base of both lower banks, and minimal amount of channel substrate is exposed.	Water fills >75% of the available channel; or <25% of channel substrate is exposed.	Water fills 25-75% of the available channel, and/or riffle substrates are mostly exposed.	Very little water in channel and mostly present as standing pools.	
	SCORE 9	20 19 18 17 16	15 14 13 12 11	10 9 8 7 6	5 4 3 2 1 0	

HABITAT ASSESSMENT FIELD DATA SHEET—HIGH GRADIENT STREAMS

	Habitat		Condition	Category		
	Parameter	Optimal	Suboptimal	Marginal	Poor	
	6. Channel Alteration	Channelization or dredging absent or minimal; stream with normal pattern.	Some channelization present, usually in areas of bridge abutments; evidence of past channelization, i.e., dredging, (greater than past 20 yr) may be present, but recent channelization is not present.	Channelization may be extensive; embankments or shoring structures present on both banks; and 40 to 80% of stream reach channelized and disrupted.	Banks shored with gabion or cement; over 80% of the stream reach channelized and disrupted. Instream habitat greatly altered or removed entirely.	
	score 9	20 19 18 17 16	15 14 13 12 11	10 9 8 7 6	5 4 3 2 1 0	
ng reach	7. Frequency of Riffles (or bends)	Occurrence of riffles relatively frequent; ratio of distance between riffles divided by width of the stream <7:1 (generally 5 to 7); variety of habitat is key. In streams where riffles are continuous, placement of boulders or other large, natural obstruction is important.	Occurrence of riffles infrequent; distance between riffles divided by the width of the stream is between 7 to 15.	Occasional riffle or bend; bottom contours provide some habitat; distance between riffles divided by the width of the stream is between 15 to 25.	Generally all flat water or shallow riffles; poor habitat; distance between riffles divided by the width of the stream is a ratio of >25.	
mpli	SCORE 3	20 19 18 17 16	15 14 13 12 11	10 9 8 7 6	5 4 3 2 1 0	
Parameters to be evaluated broader than sampling reach	8. Bank Stability (score each bank) Note: determine left or right side by facing downstream.	Banks stable; evidence of erosion or bank failure absent or minimal; little potential for future problems. <5% of bank affected.	Moderately stable; infrequent, small areas of erosion mostly healed over. 5-30% of bank in reach has areas of erosion.	Moderately unstable; 30-60% of bank in reach has areas of erosion; high erosion potential during floods.	Unstable; many eroded areas; "raw" areas frequent along straight sections and bends; obvious bank sloughing; 60-100% of bank has erosional scars.	
eva	SCORE ² LB)	Left Bank 10 9	8 7 6	5 4 3	2 1 0	
to be	SCORE 2 RB)	Right Bank 10 9	8 7 6	5 4 3	2 1 0	
Parameters	9. Vegetative Protection (score each bank)	More than 90% of the streambank surfaces and immediate riparian zone covered by native vegetation, including trees, understory shrubs, or nonwoody macrophytes; vegetative disruption through grazing or mowing minimal or not evident; almost all plants allowed to grow naturally.	70-90% of the streambank surfaces covered by native vegetation, but one class of plants is not well-represented; disruption evident but not affecting full plant growth potential to any great extent; more than one-half of the potential plant stubble height remaining.	50-70% of the streambank surfaces covered by vegetation; disruption obvious; patches of bare soil or closely cropped vegetation common; less than one- half of the potential plant stubble height remaining.	Less than 50% of the streambank surfaces covered by vegetation; disruption of streambank vegetation is very high; vegetation has been removed to 5 centimeters or less in average stubble height.	
	SCORE ⁷ LB)	Left Bank 10 9	8 7 6	5 4 3	2 1 0	
	SCORE 1 RB)	Right Bank 10 9	8 7 6	5 4 3	2 1 0	
	10. Riparian Vegetative Zone Width (score each bank riparian zone)	Width of riparian zone >18 meters; human activities (i.e., parking lots, roadbeds, clear-cuts, lawns, or crops) have not impacted zone.	Width of riparian zone 12-18 meters; human activities have impacted zone only minimally.	Width of riparian zone 6- 12 meters; human activities have impacted zone a great deal.	Width of riparian zone <6 meters: little or no riparian vegetation due to human activities.	
	SCORE ⁷ LB)	Left Bank 10 9	8 7 6	5 4 3	2 1 0	
1	SCORE 0 RB)	Right Bank 10 9	8 7 6	5 4 3	2 1 0	

Total Score_57

WETLAND DETERMINATION DATA FORM – Eastern Mountains and Piedmont

Project/Site: Overton Co. SR-283 Bridge over Branch at L.M	. 5.34 Map Label: WTL-1
P.E. and PIN: PE# 67020-0214-94; PIN 115690.00	Date: 23 May 2012 Station: n/a
Investigator(s): C. Richards	C 12 (code and name): 051301060207 - Spring Creek
Landform (hillslope, terrace, etc.): floodplain Local re	elief (concave, convex, none): CONCAVE Slope (%):
Subregion (LRR or MLRA): Lat: 85°22'47.87"W	
Soil Map Unit Name: Hamblen	NWI classification:
Are climatic / hydrologic conditions on the site typical for this time of year?	
Are Vegetation, Soil, or Hydrology significantly distr	
Are Vegetation, Soil, or Hydrology naturally probler	
SUMMARY OF FINDINGS – Attach site map showing sa	mpling point locations, transects, important features, etc.
Hydrophytic Vegetation Present? Yes ✓ No	In the Complet Area
Hydric Soil Present? Yes No	Is the Sampled Area within a Wetland? Yes No
Wetland Hydrology Present? Yes No	Within a Wetland:
Remarks:	
Photos: 5, 6, 7	Confirmation (by, date):
Buffer (ft.): 0' Approximate Size (ac.):>.5 acres	Mitigation (to be included in design): Yes
Portion Affected (permanent) (ac.): unknown	Notes: Mitigate for temporary impacts. Permanent impacts should be
Portion Affected (temporary) (ac.): unknown	mitigated with if >0.1 acres.
HYDROLOGY	
Wetland Hydrology Indicators:	Secondary Indicators (minimum of two required)
Primary Indicators (minimum of one is required; check all that apply)	Surface Soil Cracks (B6)
Surface Water (A1) True Aquatic Plants	· · ·
High Water Table (A2) Hydrogen Sulfide O	
	eres on Living Roots (C3) Moss Trim Lines (B16)
Water Marks (B1) Presence of Reduce	
Sediment Deposits (B2) Recent Iron Reduct	
Drift Deposits (B3) Thin Muck Surface	
Algal Mat or Crust (B4) Other (Explain in Re	· · · · · · · · · · · · · · · · · · ·
Iron Deposits (B5)	Geomorphic Position (D2)
Inundation Visible on Aerial Imagery (B7)	Shallow Aquitard (D3)
Water-Stained Leaves (B9)	Microtopographic Relief (D4)
Aquatic Fauna (B13)	FAC-Neutral Test (D5)
Field Observations:	
Surface Water Present? Yes No Depth (inches):	
Water Table Present? Yes No Depth (inches): 4"	
Saturation Present? Yes No Depth (inches): 0" (includes capillary fringe)	Wetland Hydrology Present? Yes No
Describe Recorded Data (stream gauge, monitoring well, aerial photos, p	revious inspections), if available:
Remarks:	

VEGETATION (Four Strata) – Use scientific names of plants.

, , , , , , , , , , , , , , , , , , ,	Absolute	Dominant		Dominance Test workshee		
tratum (Plot size:)		Species?	Status FACW	Number of Dominant Specie		
xinus pennsylvanica - Green ash	20	no		That Are OBL, FACW, or FA	AC:	_ (A)
x nigra - Black willow	40	yes	OBL	Total Number of Dominant		
amore - Plantanus occidentalis	30	yes	FACW-	Species Across All Strata:		_ (B)
				Percent of Dominant Specie	ie.	
				That Are OBL, FACW, or FA		_ (A/E
				Prevalence Index workshe		
				Total % Cover of:		
	00	= Total Cov	er	OBL species		
/Shrub Stratum (Plot size:)				FACW species		
x nigra - Black willow		yes	OBL	FAC species	_ x 3 =	
ntanus occidentalis - Sycamore	20	yes	FACW-	FACU species	_ x 4 =	
us serrulata - Hazel alder	20	yes	FACW+	UPL species	_ x 5 =	
				Column Totals:	_ (A)	(B
				Prevalence Index = B	'A =	
				Hydrophytic Vegetation In	dicators:	
				1 - Rapid Test for Hydro	phytic Vegetation	
				2 - Dominance Test is >	·50%	
				3 - Prevalence Index is	≤3.0 ¹	
	60			4 - Morphological Adapt	tations ¹ (Provide su	ıpporti
tratum (Plot size:)	00	= Total Cov	er	data in Remarks or o	on a separate shee	t)
ex scoparia - broom sedge	30	yes	FACW	Problematic Hydrophyti	c Vegetation¹ (Expl	ain)
ex squarrosa - squarrose sedge	30	yes	FACW			
atiens capensis - jewel weed	30	yes	FACW	¹ Indicators of hydric soil and	wetland hydrology	must
		<u>yes</u>	TACV	be present, unless disturbed	l or problematic.	
cus spp.				Definitions of Four Vegeta	tion Strata:	
				Tree – Woody plants, exclud	ding vinos 2 in /7/	6 om)
				more in diameter at breast h		
				height.		
				Sapling/Shrub – Woody pla	ante oveludina vinc	se loce
				than 3 in. DBH and greater t		
				Herb – All herbaceous (non- of size, and woody plants le		ardles
				or size, and woody plants to	33 triari 0.20 it taii.	
	90	= Total Cov	er	Woody vine – All woody vir	es greater than 3.2	28 ft in
Vine Stratum (Plot size:)				height.		
				Hydrophytic		
				Present? Yes	No	
ke: (Include phote numbers here or on a congrete i		= Total Cov	er			
ks: (Include photo numbers here or on a separate s			er	Hydrophytic Vegetation Present? Yes	/ No	_

Map Label: WTL-1

SOIL

Profile Desc	ription: (Describe	to the dep	th needed to docu	nent the i	ndicator	or confirm	the ab	sence of indicators.)
Depth	Matrix			x Features				
(inches)	Color (moist)	%	Color (moist)	%	Type ¹	Loc ²	Text	
0 - 12"	2.5YR 5/1	100	None				sandy	loam
					-			
	oncentration, D=Dep	etion, RM:	Reduced Matrix, M	S=Masked	Sand Gra	ains.	² Locati	on: PL=Pore Lining, M=Matrix.
Hydric Soil I			D 1 0 ((07)				Indicators for Problematic Hydric Soils ³ :
Histosol			Dark Surface		oo (CO) /N	II DA 147	140\	2 cm Muck (A10) (MLRA 147)
Black His	ipedon (A2)		Polyvalue Be Thin Dark Su				140)	Coast Prairie Redox (A16) (MLRA 147, 148)
· 	n Sulfide (A4)		Loamy Gleye		-	41, 140)		Piedmont Floodplain Soils (F19)
	Layers (A5)		Depleted Ma					(MLRA 136, 147)
2 cm Mu	ck (A10) (LRR N)		Redox Dark		6)			Red Parent Material (TF2)
	Below Dark Surface	e (A11)	Depleted Da					Very Shallow Dark Surface (TF12)
	rk Surface (A12)		Redox Depre					Other (Explain in Remarks)
	ucky Mineral (S1) (L	.RR N,	Iron-Mangan		es (F12) (LRR N,		
	147, 148) leyed Matrix (S4)		MLRA 13	•	MI RA 13	6 122)		³ Indicators of hydrophytic vegetation and
	edox (S5)		Piedmont Flo				18)	wetland hydrology must be present,
	Matrix (S6)			. С ц	oo (i. 10)	(,	unless disturbed or problematic.
	ayer (if observed):							·
Type: No	ne							
Depth (inc	ches):						Hydr	ic Soil Present? Yes No
Remarks:								
Wetland	is located in t	he floo	dplain for STF	R-1. It is	s very	large a	and go	oes far off of the property.
			•		,	J	J	,

WETLAND DETERMINATION DATA FORM - Eastern Mountains and Piedmont

Project/Site: Overton Co. SR-283 Bridge over Branch at	L.M. 5.34 Map Label: WTL-2
P.E. and PIN: PE# 67020-0214-94; PIN 115690.00	Date: 23 May 2012 Station: n/a
	HUC 12 (code and name): 051301060207 - Spring Creek
Landform (hillslope, terrace, etc.): floodplain Lo	ocal relief (concave, convex, none): CONCAVE Slope (%):
Subregion (LRR or MLRA): Lat: 85°22'49.1	1"W Long: <u>36°15'54.87"N Datum: NAD 83</u>
Soil Map Unit Name: Hamblen	NWI classification:
Are climatic / hydrologic conditions on the site typical for this time of y	
Are Vegetation, Soil, or Hydrology significantl	y disturbed? Are "Normal Circumstances" present? Yes ✓ No
Are Vegetation, Soil, or Hydrology naturally p	roblematic? (If needed, explain any answers in Remarks.)
SUMMARY OF FINDINGS – Attach site map showin	g sampling point locations, transects, important features, etc.
Hydrophytic Vegetation Present? Yes No	
Hydric Soil Present? Yes No	is the Sampled Area
Wetland Hydrology Present? Yes No	
Remarks:	
Photos:	Confirmation (by, date):
Buffer (ft.): 0' Approximate Size (ac.): >.5 acres	Mitigation (to be included in design): Yes
Portion Affected (permanent) (ac.): unknown	Notes: Mitigate for temporary impacts. Permanent impacts should be mitigated with if >0.1 acres.
Portion Affected (temporary) (ac.): unknown	miligated with it >0.1 acres.
HYDROLOGY	
Wetland Hydrology Indicators:	Secondary Indicators (minimum of two required)
Primary Indicators (minimum of one is required; check all that apply)	Surface Soil Cracks (B6)
Surface Water (A1) True Aquatic l	Plants (B14) Sparsely Vegetated Concave Surface (B8)
High Water Table (A2) Hydrogen Sul	
	cospheres on Living Roots (C3) Moss Trim Lines (B16)
	Reduced Iron (C4) Dry-Season Water Table (C2)
	eduction in Tilled Soils (C6)
Drift Deposits (B3) Thin Muck Su	-
Algal Mat or Crust (B4) Other (Explain	
Iron Deposits (B5)	Geomorphic Position (D2)
Inundation Visible on Aerial Imagery (B7)	Shallow Aquitard (D3)
Water-Stained Leaves (B9)	Microtopographic Relief (D4)
Aquatic Fauna (B13)	FAC-Neutral Test (D5)
Field Observations: Surface Water Present? Yes No Depth (inche)	c)·
Water Table Present? Yes No Depth (inche	
Saturation Present? Yes No Depth (inche	
(includes capillary fringe)	
Describe Recorded Data (stream gauge, monitoring well, aerial pho	tos, previous inspections), if available:
Remarks:	
No oxidized root channels.	
No oxidized foot charmers.	

VEGETATION (Four Strata) – Use scientific names of plants.

			Dominance Test worksheet:
% Cover	Species?	Status	Number of Dominant Species
		<u> </u>	That Are OBL, FACW, or FAC: (A)
40	yes	OBL	Total Number of Dominant
			Species Across All Strata: (B)
			Paraent of Dominant Species
			Percent of Dominant Species That Are OBL, FACW, or FAC: (A)
			Prevalence Index worksheet:
			Total % Cover of: Multiply by:
00	- Total Cov		OBL species x 1 =
	= Total Cov	ei	FACW species x 2 =
20	ves	OBL	FAC species x 3 =
	700		
			FACU species x 4 =
	yes	FACVV+	UPL species x 5 =
			Column Totals: (A) (I
			Prevalence Index = B/A =
			Hydrophytic Vegetation Indicators:
			1 - Rapid Test for Hydrophytic Vegetation
			2 - Dominance Test is >50%
			3 - Prevalence Index is ≤3.0 ¹
			4 - Morphological Adaptations ¹ (Provide support
60	= Total Cov	er	data in Remarks or on a separate sheet)
		E 4 0) 4 /	Problematic Hydrophytic Vegetation ¹ (Explain)
	yes		residinate riyarophytic vogotation (Explain)
	yes	FACW	1
	yes	FACW	¹ Indicators of hydric soil and wetland hydrology must be present, unless disturbed or problematic.
			· ·
	ves	OBI	Definitions of Four Vegetation Strata:
			Tree – Woody plants, excluding vines, 3 in. (7.6 cm)
			more in diameter at breast height (DBH), regardless
			height.
			Sapling/Shrub – Woody plants, excluding vines, les
			than 3 in. DBH and greater than 3.28 ft (1 m) tall.
			Herb – All herbaceous (non-woody) plants, regardles
			of size, and woody plants less than 3.28 ft tall.
0.0			Woody vine – All woody vines greater than 3.28 ft in
	= Total Cov	er	height.
			Hydrophytic
			Hydrophytic Vegetation
			Hydrophytic Vegetation Present? Yes ✓ No
	90 20 20 60 90 90 90 90	% Cover Species? 40 yes 90 = Total Cov 20 yes 60 = Total Cov yes yes yes yes	% Cover Species? Status

Map Label: WTL-2

SOIL

Profile Desc	cription: (Describe	to the dep	oth needed to docur	nent the i	ndicator	or confirn	the absence	of indicators.)
Depth	Matrix			x Features				
(inches)	Color (moist)	%	Color (moist)	%	Type ¹	Loc ²	Texture	<u>Remarks</u>
0 - 6"	2.5YR 3/2	100	None				sandy loam	first sample - hitting fill
0 - 10"	2.5YR 3/2	100	none					second sample
				·				
	-							
							-	
				·				
	-							
		etion, RM	=Reduced Matrix, MS	S=Masked	Sand Gra	ains.		L=Pore Lining, M=Matrix.
Hydric Soil				(0-)				ators for Problematic Hydric Soils ³ :
Histosol			Dark Surface		oo (CO) /N	II D A 447		cm Muck (A10) (MLRA 147)
	oipedon (A2) stic (A3)		Polyvalue Be Thin Dark Su				148) (Coast Prairie Redox (A16) (MLRA 147, 148)
	en Sulfide (A4)		Loamy Gleye			47, 140)	P	Piedmont Floodplain Soils (F19)
	d Layers (A5)		Depleted Ma	,	<i>'' ''</i>		<u> </u>	(MLRA 136, 147)
	ick (A10) (LRR N)		Redox Dark		6)		R	Red Parent Material (TF2)
	d Below Dark Surface	e (A11)	Depleted Dar				\	/ery Shallow Dark Surface (TF12)
	ark Surface (A12)		Redox Depre				c	Other (Explain in Remarks)
	lucky Mineral (S1) (L	RR N,	Iron-Mangan		es (F12) (_RR N,		
	A 147, 148)		MLRA 13		MI DA 40	0 400)	31	Parton of harden by Carra note Carra and
	Gleyed Matrix (S4) Redox (S5)		Umbric Surfa Piedmont Flo					licators of hydrophytic vegetation and vetland hydrology must be present,
	Matrix (S6)		Fledillont Fic	ouplain 3	0115 (1-19)	(IVILIXA 14		inless disturbed or problematic.
	Layer (if observed):							inicos distarbed or problematio.
Type: No								
Depth (in							Hvdric Soil	Present? Yes No _✓
Remarks:							1.,	
	is at the top o	f the re	nadway slone	Hit fill	mater	al aho	ut 6" dowr	n and not able to get a full
	is at the toe o	i iiie ic	bauway slope.	1 110 1111	mater	ai abu	ut o dowi	Tallu flot able to get a full
sample.								



Photo 1

Standing southeast of the bridge project looking northwest.



Photo 2

Standing northwest of the project looking southeast at the project area.



Photo3

Standing on the bridge looking downstream at the left descending bank.



Photo 4

Standing on the bridge looking downstream at the left descending bank.



Photo 5

Standing on the bridge looking upstream at WTL-1.



Photo 6

Standing upstream of the bridge looking at WTL-1.



Photo 7

Standing in WTL-1 looking at the wetland.



Photo 8

Standing on the upstream side of the bridge looking downstream.



Photo 9

Standing downstream of the bridge looking downstream where overwidened channel goes back to small channel.



Photo 10

Standing on the northwest side of the bridge looking north at the toe of slope and the edge of WTL-2.



Photo 11

Standing on the northwest side of the bridge looking south at the toe of the slope.



Photo 12

Standing on the northwest side of the bridge looking south at WTL-2.



Photo 13

Standing in STR-2 looking downstream at STR-2 and WTL-2 (on left hand side of stream in this picture).



Photo 14

Standing in STR-2 looking upstream at STR-2 and WTL-2 (on right side of stream in this picture).

Natural Resources Mitigation Sketches/Information

County: Overton Route: SR-293 LM: 5.34 PE No: 67020-0214-94 PIN: 115690.00

Project Description: SR-293 Replacement of Bridge over Branch at L.M. 5.34

Date of survey: 23 May 2012 Biologist: C. Richards **Affiliation: TDOT**

Station	Map label	Attachments: Marked-up plans sheet (A); notes (B); mitigation plan (C) attached	Calculate permanent & temporary wetland impacts & provide to Christina Richards and John Hewitt ("X")	Apply "standard" stream relocation configuration & instructions ("X")	Survey boundaries as flagged in field ("X")	General notes and/or specific changes requested
39+00L	WTL-1	B, C	X			WTL-1 is adjacent to STR-1 and will be temporarily and permanently impacted. Mitigate with the Coffee County Wetland Mitigation Bank at a ratio of 4:1. For temporary impacts please follow the standard temporary impact procedures attached to this form. No trees will need to be planted as this wetland is emergent in this area. Place orange fencing at edge of ROW to prevent further mitigation.
38+50R	WTL-2	A. B. C	Х			WTL-2 will be permanently filled and temporarily impacted. For temporary impacts please follow the standard temporary impact procedures attached to this form. Mitigate with the Coffee County Wetland Mitigation Bank at a ratio of 4:1. No trees will need to be planted as this wetland is emergent in this area. Place orange fencing at edge of ROW to prevent further mitigation.

Standard On-site Mitigation for Temporary Wetland Impact Areas

Apply these measures to all applicable temporary wetland impact areas listed in Form J. For temporary wetland impact areas, remove the top six to 12 inches of topsoil and stockpile it until construction is complete. Once construction activities are completed, restore all temporary wetland impact areas to pre-construction conditions. This includes removing haul roads (if applicable), restoring the site to the original (pre-construction) elevation and spreading stockpiled topsoil back over the wetland site. Place a note on the present and proposed layout sheets to protect wetland areas located beyond the limits of the fill slope and proposed right-of-way. Use the following tree specifications (leave item number blank):

Please place the following notes in the Special Notes section of the plans:

Topsoil is to be removed from all areas of temporary wetland impacts and stockpiled prior to construction.

Upon completion of construction activities, temporary haul roads are to be removed. Excavated material from the haul roads is to be disposed of as directed by the engineer.

Upon completion of construction activities, all temporary wetland impact areas are to be restored to pre-construction contours and the stockpiled wetland topsoil spread to restore these areas to pre-construction elevation.

9. Training Certifications



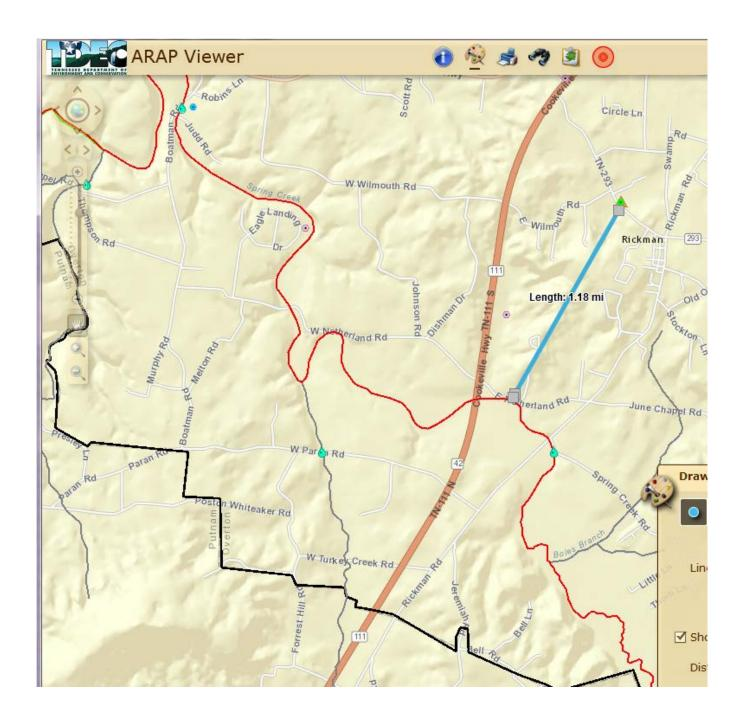
10. TMDL Information



TMDL Information <u>not</u> required for this project.



This project does not directly discharge to a 303(d) listed stream to siltation or habitat alteration and project is also over a mile away from 303(d) listed stream for Ecoli.



Andrew Wisniewski TDOT

SWPPP INDEX OF SHEETS

DESCRIPTION	SHT.
1. SWPPP REQUIREMENTS	S-1
2. SITE DESCRIPTION	
3. ORDER OF CONSTRUCTION ACTIVITIES	S-1
4. STREAM, OUTFALL, WETLAND, TMDL AND ECOLOGY INFORMA	ATIONS-1
5. EROSION PREVENTION AND SEDIMENT CONTROL (EPSC) MEA	ASURESS-2
6. CONSTRUCTION SUPPORT ACTIVITIES – BORROW AND WAST	E AREASS-2
7. MAINTENANCE AND INSPECTION	S-2
8. SITE ASSESSMENTS	S-3
9. STORMWATER MANAGEMENT	S-3
10. NON-STORMWATER DISCHARGES	S-3
11. SPILL PREVENTION, MANAGEMENT AND NOTIFICATION	S-3
12. RECORD-KEEPING	S-4
13. SITE WIDE/PRIMARY PERMITTEE CERTIFICATION	S-5
14. SECONDARY PERMITTEE (OPERATOR) CERTIFICATION	S-5
15. ENVIRONMENTAL PERMITS	S-5
16. OUTFALL TABLE	S-6

NOTE: CITATIONS IN PARENTHESIS INDICATE SECTIONS OF THE CURRENT CGP.

1. SWPPP REQUIREMENTS (3.0)

- 1.1. HAS THE SWPPP TEMPLATE BEEN PREPARED BY AN INDIVIDUAL THAT HAS THE FOLLOWING CERTIFICATIONS (3.1.1)? YES ☑ NO ☐ (CHECK ALL THAT APPLY BELOW)
 - 1.1.1.

 CERTIFIED PROFESSIONAL IN EROSION AND SEDIMENT CONTROL (CPESC); OR
 - 1.1.2.
 ☐ TDEC LEVEL II
- 1.2. DO THE EPSC PLANS INVOLVE STRUCTURAL DESIGN, HYDRAULIC, HYDROLOGIC OR OTHER ENGINEERING CALCULATIONS FOR EPSC STRUCTURAL MEASURES (SEDIMENT BASINS, ETC.)?(3.1.1)? YES ☐ NO ☒ IF YES, HAVE THE EPSC PLANS BEEN PREPARED, STAMPED AND CERTIFIED BY A LICENSED PROFESSIONAL ENGINEER OR LANDSCAPE ARCHITECT?
- 1.3. DO THE PROJECT STORMWATER OUTFALLS DIRECTLY DISCHARGE INTO THE FOLLOWING (5.4.1)? YES ☐ NO ☒ (CHECK ALL THAT APPLY BELOW)
 - 1.3.1. IMPAIRED WATERS (303d FOR SILTATION OR HABITAT ALTERATION)
 - 1.3.2. KNOWN EXCEPTIONAL TENNESSEE WATERS
 - IF YES TO SECTION 1.3, HAVE THE EPSC PLANS BEEN PREPARED BY AN INDIVIDUAL WHO HAS COMPLETED TDEC LEVEL II? (5.4.1.b)
 - ☐YES ☐ NO ☐ N/A (MAY 23, 2013 CGP EXEMPTION); AND
 - IF YES TO SECTION 1.3, HAS THE SWPPP TEMPLATE BEEN PREPARED BY AN INDIVIDUAL WHO HAS COMPLETED TDEC LEVEL II? (5.4.1.b)
 - ☐YES ☐ NO ☐ N/A (MAY 23, 2013 CGP EXEMPTION)

2. SITE DESCRIPTION (3.5.1)

- 2.1. PROJECT LIMITS (3.5.1.g): REFER TO TITLE SHEET
- 2.2. PROJECT DESCRIPTION (3.5.1.a):

TITLE: SR-293, REPLACE BRIDGE OVER BRANCH @ LM 5.34 COUNTY: OVERTON

PIN: 115690.00

- 2.3. SITE MAP(S) (3.5.1.g): REFER TO TITLE SHEET
- 2.4. DESCRIPTION OF EXISTING SITE TOPOGRAPHY (3.5.1.d): REFER TO EXISTING CONTOURS SHEET(S) <u>9 and 9A</u>, DRAINAGE MAP SHEET(S) <u>7 AND 7A</u>, USGS QUAD MAP, AND THE OUTFALL TABLE IN SECTION 4.2.3 BELOW.
- 2.5. MAJOR SOIL DISTURBING ACTIVITIES (3.5.1.b) (CHECK ALL THAT APPLY):
 - 2.5.1.

 CLEARING AND GRUBBING
 - 2.5.2. X EXCAVATION
 - 2.5.3.

 CUTTING AND FILLING

 - 2.5.5. X UTILITIES
 - 2.5.6. OTHER (DESCRIBE): _
- 2.6. TOTAL PROJECT AREA (3.5.1.c): 1.31 ACRES
- 2.7. TOTAL AREA TO BE DISTURBED (3.5.1.c): 1.31 ACRES

- IF GREATER THAN 50 ACRES, HAS CONSTRUCTION PROJECT PHASING BEEN SPECIFIED IN SECTION 3 BELOW AND IN THE PLANS (3.5.3.1.k)? YES ☐ NO ☐ N/A 🏻
- 2.8. ARE THERE ANY SEASONAL LIMITATIONS ON WORK? YES ☐ NO ☒ IF YES, DESCRIBE AND LIST THE CORRESPONDING PLAN SHEET:
- 2.9. WAS ROW FINALIZED PRIOR TO FEBRUARY 1, 2010 (4.1.2.2)? (DATE) NO ⊠

IF ROW WAS FINALIZED PRIOR TO FEBRUARY 1, 2010, THIS PROJECT IS CONSIDERED A PRE-APPROVED SITE (4.1.2.2)

- 2.10. ARE UTILITIES INCLUDED IN THE CONTRACT? YES ☒ NO ☐
- 2.11. SOIL PROPERTIES (3.5.1.e)(4.1.1).
 - SOIL PROPERTIES FOR THE PRIMARY SOILS ARE LISTED IN THE TABLE BELOW.

SOIL PROF	PROPERTIES				
PRIMARY SOIL NAME	HSG	% OF SITE	ERODIBILITY (k value)		
Ha, HAMBLEN LOAM	В	54.10	0.32		
WaC2, WAYNESBORO LOAM	В	28.00	0.32		
WaD2, WAYNESBORO LOAM	В	17.90	0.32		

- 2.12. IS ACID PRODUCING ROCK (APR) (i.e. PYRITE) LOCATED WITHIN THE PROJECT LIMITS? YES ☐ NO ☒
 - 2.12.1. IF YES TO SECTION 2.12, HAVE APR LOCATIONS BEEN IDENTIFIED WITHIN THE CONSTRUCTION PLANS AND/OR THE GEOTECHNICAL REPORT? ☐YES ☐ NO; AND
 - 2.12.2. IF YES TO SECTION 2.12.1, HAS A SPECIAL HANDLING PLAN AND/OR ADAPTIVE MANAGEMENT PLAN (AMP) BEEN PREPARED FOR THE PROJECT? ☐YES ☐ NO ☐ N/A (TDOT SP107L WILL BE APPLIED.)
- 2.13. PROJECT RUNOFF COEFFICIENTS AND AREA PERCENTAGES (3.5.1.f).

RUNOFF C	RUNOFF COEFFICIENTS FOR EXISTING CONDITIONS					
AREA TYPE	AREA(AC)	PERCENTAGE OF TOTAL AREA (%)	RUNOFF CN	C FACTOR		
IMPERVIOUS	0.30	54	98			
PERVIOUS	0.26	46	69			
WEIGHTED CURVE	IUMBER OR C	-FACTOR =	84.53			

RUNOFF COEFF	ICIENTS FOR F	POST-CONSTRUCTI	ON CONDITIO	NS
AREA TYPE	AREA(AC)	PERCENTAGE OF TOTAL AREA (%)	RUNOFF CN	C FACTOR
IMPERVIOUS	0.52	40	98	
PERVIOUS	0.79	60	61	
WEIGHTED CURVE	NUMBER OR C	FACTOR =	75.68	

3. ORDER OF CONSTRUCTION ACTIVITIES (3.5.1.b, 3.5.2.a):

- 3.1. SPECIAL SEQUENCING REQUIREMENTS (SEE SHEETS _9)
- 3.2. INSTALL STABILIZED CONSTRUCTION EXITS.
- 3.3. INSTALL PERIMETER PROTECTION WHERE RUNOFF SHEETS FROM THE SITE.
- 3.4. INSTALL INITIAL EPSC (EROSION PREVENTION AND SEDIMENT CONTROL) MFASURES.

- 3.5. PERFORM CLEARING AND GRUBBING (NOT MORE THAN 15 DAYS PRIOR TO GRADING OR EARTH-MOVING. REFER TO THE STABILIZATION PRACTICES
- 3.6. REMOVE AND STORE TOPSOIL.
- 3.7. STABILIZE DISTURBED AREAS WITHIN 14 DAYS OF COMPLETING ANY STAGE AND/OR PHASE OF ACTIVITY.
- 3.8. INSTALL UTILITIES, CULVERTS AND BRIDGE STRUCTURES.
- 3.9. INSTALL INLET AND CULVERT PROTECTION ONCE STRUCTURES ARE IN PLACE AND CAPABLE OF INTERCEPTING FLOW.
- 3.10. PERFORM FINAL GRADING AND INSTALL BASE STONE.
- 3.11. COMPLETE FINAL PAVING AND SEALING OF CONCRETE.
- 3.12. INSTALL TRAFFIC CONTROL AND PROTECTION DEVICES.
- 3.13. COMPLETE FINAL STABILIZATION (TOPSOIL, SEEDING, MULCH, EROSION CONTROL BLANKET, SOD, ETC.)
- 3.14. REMOVE TEMPORARY EROSION CONTROLS AND ACCUMULATED SEDIMENT FROM AREAS THAT HAVE ESTABLISHED AT LEAST 70 PERCENT PERMANENT VEGETATIVE COVER.
- 3.15. RE-STABILIZE AREAS DISTURBED BY REMOVAL ACTIVITIES.

4. STREAM, OUTFALL, WETLAND, TMDL AND ECOLOGY INFORMATION

- 4.1. STREAM INFORMATION
 - 4.1.1. WILL CONSTRUCTION AND/OR EROSION PREVENTION AND SEDIMENT CONTROLS IMPACT ANY STREAMS WITHIN THE PROJECT LIMITS? YES □ NO ☒
 - 4.1.2. TO SECTION 4.1.1, WILL THIS PROJECT DISCHARGE INTO STATE WATERS THAT ARE LESS THAN OR EQUAL TO 1 FLOW MILE DOWN GRADIENT OF THE PROJECT LIMITS? YES ☒ NO ☐
 - 4.1.3. IF YES TO SECTION 4.1.2, HAVE ANY OF THE RECEIVING WATERS DOWN GRADIENT BEEN CLASSIFIED BY TDEC AS FOLLOWS (CHECK ALL THAT
 - 4.1.3.1. 303d IMPAIRED FOR SILTATION
 - 4.1.3.2.

 303d IMPAIRED FOR HABITAT ALTERATION
 - 4.1.3.3.

 HIGH QUALITY WATERS OR KNOWN EXCEPTIONAL TENNESSEE WATERS (KETW)
 - 4.1.4. RECEIVING STREAMS (3.5.1.j).

RECEIVING STREAM INFORMATION						
NATURAL RESOURCE LABEL	NAME OF RECEIVING NATURAL RESOURCE	303d IMPAIRED FOR SILTATION OR HABITAT ALTERATION (YES OR NO)	HIGH QUALITY OR KETW (YES OR NO)	LOCATED WITHIN PROJECT LIMITS (YES OR NO)	LOCATED WITHIN ≤ 1 FLOW MILE DOWN GRADIENT OF PROJECT LIMITS (YES OR NO)	
STR-1	UNNAMED CREEK	NO	NO	YES	N/A	
STR-2	UNNAMED CREEK	NO	NO	YES	N/A	

4.1.5.	ARE BUFFER ZONES REQUIRED (4.1.2, 5.4.2)? YES \square NO \boxtimes
	IF YES, THEY HAVE BEEN INCLUDED ON PLAN SHEET(S)
	IF YES, CHECK THE APPROPRIATE BOX BELOW FOR SIZE OF BUFFER.
	☐ 60-FEET FOR IMPAIRED AND KNOWN EXCEPTIONAL TENNESSEE WATERS (AVERAGE WIDTH PER SIDE WITH A MINIMUM OF 30-FEET)
	☐ 30-FEET FOR ALL OTHER STREAMS (AVERAGE WIDTH PER SIDE
	WITH A MINIMUM OF 15-FEET)
	IF NO, CHECK THE APPROPRIATE BOX BELOW.
	☐ BUFFERS NOT REQUIRED (I.E. NO STREAM, WETLAND, ETC.
	IMPACTS)
	☐ TDEC ARAP APPLIED FOR
	BUFFER ZONE REQUIREMENTS ARE NOT REQUIRED FOR PRE- APPROVED SITES (4.1.2.2.)
4.1.6.	ARE THERE BUFFER ZONE EXEMPTIONS (4.1.2.1)? YES ☐ NO ☒

IF YES, EXISTING CONDITIONS DESCRIPTION:

4.2. OUTFALL INFORMATION:

A SEDIMENT BASIN OR EQUIVALENT MEASURE(S) WILL BE PROVIDED FOR ANY OUTFALL IN A DRAINAGE AREA:

- 4.2.1. OF TEN ACRES OR MORE FOR AN OUTFALL(S) THAT DOES NOT DISCHARGE TO AN IMPAIRED STREAM OR KNOWN EXCEPTIONAL TENNESSEE WATERS (3.5.3.3) OR
- 4.2.2. OF FIVE ACRES OR MORE FOR AN OUTFALL(S) THAT DISCHARGES TO AN IMPAIRED STREAM OR KNOWN EXCEPTIONAL TENNESSEE WATERS (5.4.1 f)
- 4.2.3. OUTFALL TABLE (3.5.1.d, 5.4.1.f).

SEE SWPPP SHEET S-6 FOR OUTFALL INFORMATION

- 4.2.4. WHERE POSSIBLE, HAS NON-PROJECT RUN-ON BEEN DIVERTED THROUGH THE PROJECT SO THAT THE OFF-SITE RUN-ON WILL NOT FLOW OVER DISTURBED AREAS WITHIN THE ROW, THUS SEPARATING NON-PROJECT RUN-OFF FROM PROJECT RUN-OFF THEREBY REDUCING THE DRAINAGE AREA TO ANY ONE OUTFALL?

 YES □ NO ☒ N/A □
- 4.2.5. ARE EQUIVALENT MEASURES BEING SUBSTITUTED FOR A SEDIMENT BASIN(S)? YES ☐ NO ☐ N/A ☒
- 4.2.6. HAVE ALL OUTFALLS BEEN LABELED ON THE EPSC PLAN SHEETS (3.5.1.g, 5.4.1.f)? YES ⊠ NO □
- 4.2.7. HAVE ALL OUTFALLS BEEN LABELED ON A USGS TOPOGRAPHIC MAP INCLUDED IN THE "DOCUMENTATION AND PERMITS" BINDER (2.6.2)?

 YES ☒ NO ☐

4.3. WETLAND INFORMATION

WILL CONSTRUCTION AND/OR EROSION AND SEDIMENT CONTROLS IMPACT ANY WETLANDS? YES \boxtimes NO \square

IF YES, THE STRUCTURAL EPSC MEASURES HAVE BEEN INCLUDED IN THE TOTAL PROJECT WETLAND IMPACTS AND HAVE BEEN INCLUDED IN THE ARAP PERMIT, 401 OR 404 PERMITS.

	WETLAND INFORMATION					
WETLAND LABEL	FROM STATION LT OR RT	TO STATION LT OR RT	TEMPORARY IMPACTS (AC)	PERMANENT IMPACTS (AC)		
WTL-1	38+50 LT	39+40 LT	0.0	0.067		
WTL-2	37+90 RT	38+70 RT	0.0	0.061		

- 4.4. TOTAL MAXIMUM DAILY LOADS (TMDL) INFORMATION (3.5.10)
 - 4.4.1. IS THIS PROJECT LOCATED IN A WATERSHED THAT MAINTAINS AN EPA APPROVED TMDL FOR SILTATION? YES ☐ NO ☒
 - 1.4.2. IF YES, IS THIS PROJECT LOCATED WITHIN A SUBWATERSHED WITH A WASTE LOAD ALLOCATION (WLA)? YES ☐ NO ☐
 - 4.4.3. IF YES, DOES THE PROJECT HAVE A DIRECT DISCHARGE TO A 303(d) LISTED STREAM FOR SILTATION OR HABITAT ALTERATION? YES $\hfill \square$ NO $\hfill \square$
 - 4.4.4. IF YES, HAS A SUMMARY OF THE CONSULTATION (LETTER) BEEN INCLUDED WITH THE SWPPP DOCUMENTATION? YES ☐ NO ☐
- 4.5. ECOLOGY INFORMATION (3.5.5.e)

IF SPECIAL NOTES ARE PRESENT IN THE TDOT ECOLOGY REPORT, HAVE THEY BEEN ADDED TO THE APPROPRIATE PLAN SHEETS?

YES ☐ NO ☐ NO NOTES REQUIRED ☒

IF YES, LIST ALL PLAN SHEETS WHERE SPECIAL NOTES HAVE BEEN ADDED.

5. EROSION PREVENTION AND SEDIMENT CONTROL (EPSC) MEASURES (3.5.3)

- 5.1. EPSC MEASURES MUST BE DESIGNED, INSTALLED AND MAINTAINED TO CONTROL STORMWATER VOLUME AND VELOCITY WITHIN THE SITE TO MINIMIZE EROSION (4.1.1).
- 5.2. EPSC MEASURES MUST CONTROL STORMWATER DISCHARGES, INCLUDING BOTH PEAK FLOWS AND TOTAL STORMWATER VOLUME, TO MINIMIZE EROSION AT OUTLETS, STREAM CHANNELS AND STREAM BANKS. (4.1.1)

- 5.3. HAVE THE CONTROL MEASURES BEEN DESIGNED ACCORDING TO THE SIZE AND SLOPE OF THE DISTURBED DRAINAGE AREA (3.5.3.3)? YES ☒ NO ☐
- 5.4. THE CONTROL MEASURES HAVE, AT A MINIMUM, BEEN DESIGNED FOR THE 5-YEAR, 24 HOUR STORM EVENT (3.5.3.3, 5.4.1.a).
- 5.5. ARE THE LIMITS OF DISTURBANCE CLEARLY MARKED ON THE EPSC PLANS (3.5.1.n)? YES \boxtimes NO \square
- 5.6. HAVE STAGED EPSC PLANS BEEN PREPARED FOR THE PROJECT (3.5.2)?
 YES ☑ NO ☐ (IF YES, CHECK ONE BELOW)
 - 5.6.1.1. ☑ PROJECT DISTURBED AREA IS THAN LESS THAN 5 ACRES (MINIMUM OF TWO STAGES OF EPSC PLANS)
 - 5.6.1.2. PROJECT DISTURBED AREA IS GREATER THAN 5 ACRES (MINIMUM OF THREE STAGES OF EPSC PLANS)
- 5.7. IS ADDITIONAL PHYSICAL OR CHEMICAL TREATMENT OF STORMWATER RUNOFF NECESSARY (5.4.1.a)? YES ☐ NO ☒
- 5.8. HAVE STEEP SLOPES (GREATER THAN 35%) BEEN MINIMALLY DISTURBED AND/OR PROTECTED BY CONVEYING RUNOFF NON-EROSIVELY AROUND OR OVER THE SLOPE (3.5.3.2) (10. "STEEP SLOPE")?

 YES ☒ NO ☐ N/A ☐
- 5.9. ALL PHYSICAL AND/OR CHEMICAL TREATMENT WILL BE RESEARCHED, APPLIED IN ACCORDANCE WITH MANUFACTURE'S GUIDELINES AMD FULLY DESCRIBED ON THE EPSC PLANS (3.5.3.1.b).
- 5.10. ALL EPSC CONTROL MEASURES WILL BE INSTALLED ACCORDING TO TDOT STANDARDS (E.G. STANDARD DRAWINGS).
- 5.11. EPSC MEASURES WILL NOT BE INSTALLED IN A STREAM WITHOUT FIRST OBTAINING US COE SECTION 404, TDEC ARAP, AND TVA PERMITS.
- 5.12. DISCHARGES FROM DEWATERING ACTIVITIES ARE PROHIBITED UNLESS MANAGED BY CONTROLS PROVIDING EQUIVALENT LEVEL OF TREATMENT (FILTRATION) (4.14).
- 5.13. DISCHARGES FROM SEDIMENT BASINS AND IMPOUNDMENTS MUST USE OUTLET STRUCTURES THAT ONLY WITHDRAW WATER FROM NEAR THE SURFACE OF THE BASIN OR IMPOUNDMENT, UNLESS INFEASIBLE (4.1.7).
- 5.14. THE CONTROL MEASURES LISTED IN THE QUANTITIES TABLE ON SHEET <u>2</u> HAVE BEEN SELECTED IN ACCORDANCE WITH TDOT STANDARD DRAWINGS AND GOOD ENGINEERING PRACTICES (3.5.3.1.b).
- 5.15. THE QUANTITIES REQUIRED FOR STABILIZED CONSTRUCTION EXITS PER TDOT STANDARDS HAVE BEEN SPECIFIED ON SHEET 2 (3.5.3.1.n).
- 5.16. STABILIZATION PRACTICES: PRE-CONSTRUCTION VEGETATIVE COVER WILL NOT BE DESTROYED, REMOVED OR DISTURBED MORE THAN 15 DAYS PRIOR TO GRADING OR EARTH MOVING UNLESS THE AREA WILL BE SEEDED AND/OR MULCHED OR OTHER TEMPORARY COVER IS INSTALLED (3.5.3.1.h).
- 5.17. STABILIZATION MEASURES WILL BE INITIATED AS SOON AS POSSIBLE WHERE CONSTRUCTION ACTIVITIES HAVE TEMPORARILY OR PERMANENTLY CEASED. TEMPORARY OR PERMANENT STABILIZATION WILL BE COMPLETED WITHIN 14 DAYS AFTER ACTIVITY HAS TEMPORARILY OR PERMANENTLY CEASED IN THAT AREA. PERMANENT STABILIZATION WILL REPLACE TEMPORARY MEASURES AS SOON AS PRACTICABLE (3.5.3.2).
- 5.18. STEEP SLOPES (3.5.3.2): STEEP SLOPES ARE DEFINED AS A NATURAL OR CREATED SLOPE OF 35% GRADE OR STEEPER REGARDLESS OF HEIGHT. STEEP SLOPES SHALL BE TEMPORARILY STABILIZED NOT LATER THAN 7 DAYS AFTER CONSTRUCTION ACTIVITY ON THE SLOPE HAS TEMPORARILY OR PERMANENTLY CEASED.
- 5.19. THE STRUCTURAL EPSC MEASURES HAVE BEEN INCLUDED IN THE TOTAL PROJECT IMPACTS AND HAVE BEEN INCLUDED IN THE AQUATIC RESOURCE ALTERATION (ARAP) PERMIT OR SECTION 401 CERTIFICATION (3.5.1.i). REFER TO THE LIST OF APPLICABLE ENVIRONMENTAL PERMITS LOCATED ON SWPPP SHEET 5. ALL PERMITS WILL BE MAINTAINED ON SITE IN THE "DOCUMENTATION AND PERMITS" BINDER.

6. CONSTRUCTION SUPPORT ACTIVITIES - BORROW AND WASTE AREAS (1.2.2)(3.5.3.1.g)

IF OFFSITE BORROW AND WASTE AREAS BECOME NECESSARY DURING THE LIFE OF THE PROJECT, THIS SUPPORT ACTIVITY SHALL BE ADDRESSED PER THE TDOT WASTE AND BORROW MANUAL AS INDICATED IN THE STATEWIDE STORMWATER MANAGEMENT PLAN (SSWMP).

7. MAINTENANCE AND INSPECTION

- 7.1. INSPECTION PRACTICES (3.5.8)
 - 7.1.1. INSPECTORS MUST HAVE SUCCESSFULLY COMPLETED THE TDEC FUNDAMENTALS OF EROSION AND SEDIMENT CONTROL COURSE (TDEC

- LEVEL I) AND MAINTAIN THE CERTIFICATION. A COPY OF THE INSPECTOR'S CERTIFICATION SHOULD BE KEPT ON SITE (3.5.8.1).
- 7.1.2. INSPECTIONS WILL BE CONDUCTED AT LEAST TWICE EVERY CALENDAR WEEK AND AT LEAST 72 HOURS A PART (3.5.8.2.a).
- 7.1.3. THE FREQUENCY OF EPSC INSPECTIONS MAY BE REDUCED TO ONCE A MONTH (I.E. EXTREME DROUGHT CONDITIONS, FROZEN GROUND, ETC.) WITH WRITTEN NOTIFICATION TO TDEC NASHVILLE CENTRAL OFFICE AND SUBSEQUENT TDEC APPROVAL. WRITTEN NOTIFICATION MUST INCLUDE THE INTENT TO CHANGE FREQUENCY AND JUSTIFICATION (3.5.8.2.a).
- 7.1.4. ALL DISTURBED AREAS OF THE SITE THAT HAVE NOT BEEN FINALLY STABILIZED, AREAS USED FOR MATERIAL STORAGE THAT ARE EXPOSED TO PRECIPITATION, STRUCTURAL CONTROL MEASURES, AND LOCATIONS WHERE VEHICLES ENTER OR EXIT THE SITE, AND EACH OUTFALL WILL BE INSPECTED (3.5.8.2.b).
- 7.1.5. THE INSPECTOR WILL OVERSEE THE REQUIREMENTS OF OTHER CONSTRUCTION-RELATED WATER QUALITY PERMITS (I.E. TDEC ARAP, US COE AND TVA SECTION 26a PERMITS) FOR CONSTRUCTION ACTIVITIES AROUND WATERS OF THE STATE (10 "INSPECTOR").
- 7.1.6. THE SWPPP WILL BE REVISED AS NECESSARY BASED ON THE RESULTS OF THE INSPECTION. REVISION(S) WILL BE RECORDED WITHIN 7 DAYS OF THE INSPECTION. REVISION(S) WILL BE IMPLEMENTED WITHIN 14 DAYS OF THE INSPECTION (3.8.5.2.e AND 3.8.5.2.f).
- 7.1.7. THE INSPECTOR SHALL CONDUCT PRE-CONSTRUCTION INSPECTIONS TO VERIFY AREAS THAT ARE NOT TO BE DISTURBED HAVE BEEN MARKED IN THE SWPPP AND IN THE FIELD BEFORE LAND DISTURBANCE ACTIVITIES BEGIN AND INITIAL MEASURES HAVE BEEN INSTALLED (10 "INSPECTOR") (3.5.1.n).
- 7.1.8. INSPECTIONS WILL BE DOCUMENTED ON THE TDOT EPSC INSPECTION REPORT (TDEC PRE-APPROVED) AND INCLUDE THE SCOPE OF THE INSPECTION, NAME(S), TITLE AND TN EPSC CERTIFICATION NUMBER OF PERSONNEL MAKING THE INSPECTION, THE DATE(S) OF THE INSPECTION, CURRENT APPROXIMATE DISTURBED ACREAGE AT TIME OF INSPECTION, CHECKLIST (NOC, SWPPP, RAIN GAUGE, SITE CONTACT INFORMATION, ETC.) AND MAJOR OBSERVATIONS RELATING TO THE IMPLEMENTATION OF THE SWPPP (3.5.8.2.g).
- 7.1.9. DOCUMENTATION OF INSPECTIONS WILL BE MAINTAINED ON SITE IN THE "DOCUMENTATION AND PERMITS" BINDER. REPORTS WILL BE SUBMITTED TO THE TDOT PROJECT SUPERVISOR PER THE CONTRACT.
- 7.1.10. THESE INSPECTION REQUIREMENTS DO NOT APPLY TO DEFINABLE AREAS OF THE SITE THAT HAVE MET FINAL STABILIZATION REQUIREMENTS AND HAVE BEEN NOTED IN THE SWPPP.
- 7.1.11. TRAINED CERTIFIED INSPECTORS SHALL COMPLETE INSPECTION DOCUMENTATION TO THE BEST OF THEIR ABILITY. FALSIFYING INSPECTION RECORDS OR OTHER DOCUMENTATION OR FAILURE TO COMPLETE INSPECTION DOCUMENTATION SHALL RESULT IN A VIOLATION OF THIS PERMIT AND ANY OTHER APPLICABLE ACTS OR RULES (3.8.5.2.h).

7.2. DULY AUTHORIZED REPRESENTATIVE (7.7.3)

THE PROJECT SUPERVISOR MAY DELEGATE AN INDIVIDUAL AND/OR CONSULTANT TO SIGN EPSC INSPECTIONS REPORTS. FOR SATISFYING SIGNATORY REQUIREMENTS FOR EPSC INSPECTION REPORTS, THE PROJECT SUPERVISOR AND NEWLY AUTHORIZED INDIVIDUAL ACCEPTING RESPONSIBILITY MUST PERFORM THE FOLLOWING:

- 7.2.1. COMPLETE AND SIGN THE TDOT CONSTRUCTION DIVISION EPSC DELEGATION OF AUTHORITY.
- 7.2.2. SUBMIT THE EPSC DELEGATION OF AUTHORITY TO THE LOCAL TDEC FFO.
- 7.3. MAINTENANCE PRACTICES (3.5.3.1 AND 3.5.7)
 - 7.3.1. ALL CONTROLS WILL BE MAINTAINED IN GOOD AND EFFECTIVE OPERATING ORDER. NECESSARY REPAIRS OR MAINTENANCE WILL BE ACCOMPLISHED BEFORE THE NEXT STORM EVENT AND IN NO CASE MORE THAN 24 HOURS AFTER THE NEED IS IDENTIFIED. IN A CASE WHERE THE ACTIVITY IS DEEMED IMPRACTICABLE, ANY SUCH CONDITIONS WILL BE DOCUMENTED (3.5.8.2.e).
 - .3.2. ALL CONTROLS WILL BE MAINTAINED IN ACCORDANCE WITH TDOT STANDARD DRAWINGS AND GOOD ENGINEERING PRACTICES. (3.5.3.1.b)
 - 7.3.3. SEDIMENT WILL BE REMOVED FROM SEDIMENT TRAPS, SILT FENCE, SEDIMENT BASINS, AND OTHER CONTROLS WHEN THE DESIGN CAPACITY HAS BEEN REDUCED BY 50% (3.5.3.1.e).

- 7.3.4. CHECK DAMS WILL BE INSPECTED FOR STABILITY. SEDIMENT WILL BE REMOVED WHEN DEPTH REACHES ONE-HALF (½) THE HEIGHT OF THE
- 7.3.5. LITTER, CONSTRUCTION DEBRIS, AND CONSTRUCTION CHEMICALS EXPOSED TO STORMWATER WILL BE PICKED UP AND REMOVED FROM STORMWATER EXPOSURE PRIOR TO ANTICIPATED STORM EVENTS OR BEFORE BEING CARRIED OFF OF THE SITE BY WIND, OR OTHERWISE PREVENTED FROM BECOMING A POLLUTANT SOURCE FOR STORMWATER DISCHARGES. AFTER USE, MATERIALS USED FOR EROSION CONTROL WILL BE REMOVED (3.5.3.1.f).
- 7.3.6. ALL SEEDED AREAS WILL BE CHECKED FOR BARE SPOTS, EROSION WASHOUTS, AND VIGOROUS GROWTH FREE OF SIGNIFICANT WEED INFESTATIONS
- 7.3.7. THE TDOT PROJECT SUPERVISOR OR THEIR DESIGNEE AND THE CONTRACTOR'S SITE SUPERINTENDENT ARE RESPONSIBLE FOR INSPECTIONS. MAINTENANCE AND REPAIR ACTIVITIES ARE THE RESPONSIBILITY OF THE CONTRACTOR. THE TDOT PROJECT SUPERVISOR OR THEIR DESIGNEE WILL COMPLETE THE INSPECTION REPORTS AND DISTRIBUTE COPIES PER THE CONTRACT.

8. SITE ASSESSMENTS (3.1.2)

QUALITY ASSURANCE SITE ASSESSMENTS OF EROSION PREVENTION AND SEDIMENT CONTROLS SHALL BE PERFORMED ACCORDING TO THE TDOT ENVIRONMENTAL DIVISION COMPREHENSIVE INSPECTIONS OFFICE GUIDELINES.

9. STORMWATER MANAGEMENT (3.5.4)

- 9.1. STORMWATER MANAGEMENT WILL BE HANDLED BY TEMPORARY CONTROLS OUTLINED IN THIS SWPPP AND ANY PERMANENT CONTROLS NEEDED TO MEET PERMANENT STORMWATER MANAGEMENT NEEDS IN THE POST CONSTRUCTION PERIOD. PERMANENT CONTROLS WILL BE SHOWN ON THE PLANS AND NOTED AS PERMANENT.
- 9.2. DESCRIBE ANY SPECIFIC POST-CONSTRUCTION MEASURES THAT WILL CONTROL VELOCITY, POLLUTANTS, AND/OR EROSION (3.5.1.F, 3.5.4): N/A
- 9.3. OTHER ITEMS NEEDING CONTROL (3.5.5)
 - 9.3.1. CONSTRUCTION MATERIALS: THE FOLLOWING MATERIALS OR SUBSTANCES ARE EXPECTED TO BE PRESENT ON THE SITE DURING THE CONSTRUCTION PERIOD. (CHECK ALL THAT APPLY).

- 9.3.1.2. SCONCRETE WASHOUT
- 9.3.1.3.

 CONCRETE AND CORRUGATED METAL PIPES
- 9.3.1.4. MINERAL AGGREGATES, ASPHALT
- 9.3.1.6. X LIQUID TRAFFIC STRIPING MATERIALS, PAINT
- 9.3.1.7. ⊠ ROCK
- 9.3.1.8. ⊠ CURING COMPOUND
- 9.3.1.9. ☐ EXPLOSIVES

THESE MATERIALS WILL BE HANDLED AS NOTED IN THIS SWPPP.

9.3.2. WASTE MATERIALS (3.5.5.b)

WASTE MATERIAL (EARTH, ROCK, ASPHALT, CONCRETE, ETC.) NOT REQUIRED FOR THE CONSTRUCTION OF THE PROJECT WILL BE DISPOSED OF BY THE CONTRACTOR. THE CONTRACTOR WILL OBTAIN ANY AND ALL NECESSARY PERMITS INCLUDING, BUT NOT LIMITED TO NPDES, AQUATIC RESOURCES ALTERATION PERMIT(S) CORPS OF ENGINEERS SECTION 404 PERMITS, AND TVA SECTION 26A PERMITS TO DISPOSE OF WASTE MATERIALS.

9.3.3. HAZARDOUS WASTE (3.5.5.c) (7.9)

ALL HAZARDOUS WASTE MATERIALS WILL BE DISPOSED OF IN A MANNER WHICH IS COMPLIANT WITH LOCAL OR STATE REGULATIONS. SITE PERSONNEL WILL BE INSTRUCTED IN THESE PRACTICES, AND THE INDIVIDUAL DESIGNATED AS THE CONTRACTOR'S ON-SITE REPRESENTATIVE WILL BE RESPONSIBLE FOR SEEING THAT THESE PRACTICES ARE FOLLOWED. THE CONTRACTOR WILL OBTAIN ANY AND ALL NECESSARY PERMITS TO DISPOSE OF HAZARDOUS MATERIAL.

9.3.4. SANITARY WASTE (3.5.5.b)

PORTABLE SANITARY FACILITIES WILL BE PROVIDED ON ALL CONSTRUCTION SITES. SANITARY WASTE WILL BE COLLECTED FROM THE PORTABLE UNITS IN A TIMELY MANNER BY A LICENSED WASTE MANAGEMENT CONTRACTOR OR AS REQUIRED BY ANY LOCAL

REGULATIONS. THE CONTRACTOR WILL OBTAIN ANY AND ALL NECESSARY PERMITS TO DISPOSE OF SANITARY WASTE.

9.3.5. OTHER MATERIALS

THE FOLLOWING MATERIALS OR SUBSTANCES ARE EXPECTED TO BE PRESENT ON THE SITE DURING THE CONSTRUCTION PERIOD. (CHECK ALL THAT APPLY).

- 9.3.5.2. PESTICIDES AND/OR HERBICIDES
- 9.3.5.3. DIESEL AND GASOLINE
- 9.3.5.4. MACHINERY LUBRICANTS (OIL AND GREASE)

THESE MATERIALS WILL BE HANDLED AS NOTED THIS SWPPP.

10. NON-STORMWATER DISCHARGES (3.5.9)

- 10.1. THE FOLLOWING NON-STORMWATER DISCHARGES ARE ANTICIPATED DURING THE COURSE OF THIS PROJECT (CHECK ALL THAT APPLY):
 - 10.1.1. ☑ DEWATERING OF WORK AREAS OF COLLECTED STORMWATER AND GROUND WATER
 - 10.1.2.
 WATERS USED TO WASH VEHICLES (OF DUST AND SOIL) WHERE DETERGENTS ARE NOT USED AND DETENTION AND/OR FILTERING IS PROVIDED BEFORE THE WATER LEAVES SITE
 - 10.1.3. WATER USED TO CONTROL DUST (3.5.3.1.n)
 - 10.1.4.
 POTABLE WATER SOURCES INCLUDING WATERLINE FLUSHINGS FROM WHICH CHLORINE HAS BEEN REMOVED TO THE MAXIMUM EXTENT PRACTICABLE
 - 10.1.5. X UNCONTAMINATED GROUNDWATER OR SPRING WATER
 - 10.1.6. FOUNDATION OR FOOTING DRAINS WHERE FLOWS ARE NOT CONTAMINATED WITH POLLUTANTS

10.1.7. OTHER:

- 10.2. ALL ALLOWABLE NON-STORMWATER DISCHARGES WILL BE DIRECTED TO STABLE DISCHARGE STRUCTURES PRIOR TO LEAVING THE SITE. FILTERING OR CHEMICAL TREATMENT MAY BE NECESSARY PRIOR TO DISCHARGE.
- 10.3. THE DESIGN OF ALL IMPACTED EPSC MEASURES RECEIVING FLOW FROM ALLOWABLE NON-STORMWATER DISCHARGES MUST BE DESIGNED TO HANDLE THE VOLUME OF THE NON-STORMWATER COMPONENT.
- 10.4. WASH DOWN OR WASTE DISCHARGE OF CONCRETE TRUCKS WILL NOT BE PERMITTED ON-SITE UNLESS PROPER SETTLEMENT AREAS HAVE BEEN PROVIDED IN ACCORDANCE WITH BOTH STATE AND FEDERAL REGULATIONS.
- 10.5. ARE ANY DISCHARGES ASSOCIATED WITH INDUSTRIAL (NON-CONSTRUCTION STORMWATER) ACTIVITY EXPECTED (3.5.1.h)?
 - YES \square NO \boxtimes IF YES, SPECIFY THE LOCATION OF THE ACTIVITY AND ITS PERMIT NUMBER. N/A

11. SPILL PREVENTION, MANAGEMENT AND NOTIFICATION (3.5.5.c, 5.1)

11.1. SPILL PREVENTION (3.5.5.c)

11.1.1. MATERIAL MANAGEMENT

11.1.1.1. HOUSEKEEPING

ONLY NEEDED PRODUCTS WILL BE STORED ON-SITE BY THE CONTRACTOR. EXCEPT FOR BULK MATERIALS THE CONTRACTOR WILL STORE ALL MATERIALS UNDER COVER AND IN APPROPRIATE CONTAINERS. PRODUCTS MUST BE STORED IN ORIGINAL CONTAINERS AND LABELED MATERIAL MIXING WILL BE CONDUCTED IN ACCORDANCE WITH THE MANUFACTURER'S RECOMMENDATIONS. WHEN POSSIBLE, ALL PRODUCTS WILL BE USED COMPLETELY BEFORE PROPERLY DISPOSING OF THE CONTAINER OFF SITE. THE MANUFACTURER'S DIRECTIONS FOR DISPOSAL OF MATERIALS AND CONTAINERS WILL BE FOLLOWED. THE CONTRACTOR'S SITE SUPERINTENDENT WILL INSPECT MATERIALS STORAGE AREAS REGULARLY TO ENSURE PROPER USE AND DISPOSAL. DUST GENERATED WILL BE CONTROLLED IN AN ENVIRONMENTALLY SAFE MANNER. VEGETATION AREAS NOT ESSENTIAL TO THE CONSTRUCTION PROJECT WILL BE PRESERVED AND MAINTAINED AS NOTED ON THE PLANS.

11.1.1.2. HAZARDOUS MATERIALS

PRODUCTS WILL BE KEPT IN ORIGINAL CONTAINERS UNLESS
THE CONTAINER IS NOT RESEALABLE. ORIGINAL LABELS
AND MATERIAL SAFETY DATA SHEETS WILL BE RETAINED IN
A SAFE PLACE TO RELAY IMPORTANT PRODUCT

INFORMATION. IF SURPLUS PRODUCT MUST BE DISPOSED OF, MANUFACTURER'S LABEL DIRECTIONS FOR DISPOSAL WILL BE FOLLOWED. MAINTENANCE AND REPAIR OF ALL EQUIPMENT AND VEHICLES INVOLVING OIL CHANGES, HYDRAULIC SYSTEM DRAIN DOWN, DE-GREASING OPERATIONS, FUEL TANK DRAIN DOWN AND REMOVAL, AND OTHER ACTIVITIES WHICH MAY RESULT IN THE ACCIDENTAL RELEASE OF CONTAMINANTS WILL BE CONDUCTED ON AN IMPERVIOUS SURFACE AND UNDER COVER DURING WET WEATHER TO PREVENT THE RELEASE OF CONTAMINANTS ONTO THE GROUND. WHEEL WASH WATER WILL BE COLLECTED AND ALLOWED TO SETTLE OUT SUSPENDED SOLIDS PRIOR TO DISCHARGE. WHEEL WASH WATER WILL NOT BE DISCHARGED DIRECTLY INTO ANY STORMWATER SYSTEM OR STORMWATER TREATMENT SYSTEM. POTENTIAL PH-MODIFYING MATERIALS SUCH AS: BULK CEMENT, CEMENT KILN DUST, FLY ASH, NEW CONCRETE WASHINGS AND CURING WATERS, CONCRETE PUMPING, AND MIXER WASHOUT WATERS WILL BE COLLECTED ON SITE AND MANAGED TO PREVENT CONTAMINATION OF STORMWATER RUNOFF.

11.1.1.3. PRODUCT SPECIFIC PRACTICES

- 11.1.1.3.1. PETROLEUM PRODUCTS: ALL ON-SITE VEHICLES WILL BE MONITORED FOR LEAKS AND RECEIVE REGULAR PREVENTIVE MAINTENANCE TO REDUCE THE CHANCE OF LEAKAGE. PETROLEUM PRODUCTS WILL BE STORED IN TIGHTLY SEALED CONTAINERS WHICH ARE CLEARLY LABELED.
- 11.1.1.3.2. FERTILIZERS: FERTILIZERS WILL BE APPLIED ONLY IN THE AMOUNTS SPECIFIED BY TDOT. ONCE APPLIED, FERTILIZERS WILL BE WORKED INTO THE SOIL TO LIMIT THE EXPOSURE TO STORMWATER. FERTILIZERS WILL BE STORED IN AN ENCLOSED AREA UNDER COVER. THE CONTENTS OF PARTIALLY USED FERTILIZER BAGS WILL BE TRANSFERRED TO SEALABLE CONTAINERS TO AVOID SPILLS.
- 11.1.1.3.3. PAINTS: ALL CONTAINERS WILL BE TIGHTLY SEALED AND STORED WHEN NOT REQUIRED FOR USE. THE EXCESS WILL BE DISPOSED OF ACCORDING TO THE MANUFACTURER'S INSTRUCTIONS AND APPLICABLE STATE AND LOCAL REGULATIONS.
- 11.1.1.3.4. CONCRETE TRUCKS: CONTRACTORS WILL PROVIDE DESIGNATED TRUCK WASHOUT AREAS ON THE SITE. THESE AREAS MUST BE SELF CONTAINED AND NOT CONNECTED TO ANY STORMWATER OUTLET OF THE SITE. UPON COMPLETION OF CONSTRUCTION WASHOUT AREAS WILL BE PROPERLY STABILIZED.

11.2. SPILL MANAGEMENT

- 11.2.1. IN ADDITION TO THE PREVIOUS HOUSEKEEPING AND MANAGEMENT PRACTICES, THE FOLLOWING PRACTICES WILL BE FOLLOWED FOR SPILL PREVENTION AND CLEANUP IF NECESSARY.
- 11.2.2. FOR ALL HAZARDOUS MATERIALS STORED ON SITE, THE MANUFACTURER'S RECOMMENDED METHODS FOR SPILL CLEAN UP WILL BE CLEARLY POSTED. SITE PERSONNEL WILL BE MADE AWARE OF THE PROCEDURES AND THE LOCATIONS OF THE INFORMATION AND CLEANUP SUPPLIES.
- 11.2.3. APPROPRIATE CLEANUP MATERIALS AND EQUIPMENT WILL BE MAINTAINED BY THE CONTRACTOR IN THE MATERIALS STORAGE AREA ON-SITE AND UNDER COVER. AS APPROPRIATE, EQUIPMENT AND MATERIALS MAY INCLUDE ITEMS SUCH AS BOOMS, DUST PANS, MOPS, RAGS, GLOVES, GOGGLES, KITTY LITTER, SAND, SAWDUST, AND PLASTIC AND METAL TRASH CONTAINERS SPECIFICALLY FOR CLEAN UP PURPOSES.
- 11.2.4. ALL SPILLS WILL BE CLEANED IMMEDIATELY AFTER DISCOVERY AND THE MATERIALS DISPOSED OF PROPERLY. THE SPILL AREA WILL BE KEPT WELL VENTILATED AND PERSONNEL WILL WEAR APPROPRIATE PROTECTIVE CLOTHING TO PREVENT INJURY FROM CONTACT WITH A HAZARDOUS SUBSTANCE.

- 11.2.5. THE CONTRACTOR'S SITE SUPERINTENDENT WILL BE THE SPILL PREVENTION AND CLEANUP COORDINATOR. THE CONTRACTOR IS RESPONSIBLE FOR ENSURING THAT THE SITE SUPERINTENDENT HAS HAD APPROPRIATE TRAINING FOR HAZARDOUS MATERIALS HANDLING, SPILL MANAGEMENT, AND CLEANUP.
- 11.2.6. IF SPILLS REPRESENT AN IMMINENT THREAT OF ESCAPING THE SITE AND ENTERING RECEIVING WATERS, PERSONNEL WILL RESPOND IMMEDIATELY TO CONTAIN THE RELEASE AND NOTIFY THE SUPERINTENDENT AFTER THE SITUATION HAS BEEN STABILIZED.
- 11.2.7. IF OIL SHEEN IS OBSERVED ON SURFACE WATER (E.G. SETTLING PONDS, DETENTION PONDS, SWALES), ACTION WILL BE TAKEN IMMEDIATELY TO REMOVE THE MATERIAL CAUSING THE SHEEN. THE CONTRACTOR WILL USE APPROPRIATE MATERIALS TO CONTAIN AND ABSORB THE SPILL. THE SOURCE OF THE OIL SHEEN WILL ALSO BE IDENTIFIED AND REMOVED OR REPAIRED AS NECESSARY TO PREVENT FURTHER RELEASES.
- 11.2.8. IF A SPILL OCCURS THE SUPERINTENDENT OR THE SUPERINTENDENT'S

 DESIGNEE WILL BE RESPONSIBLE FOR COMPLETING THE SPILL

 REPORTING FORM AND FOR REPORTING THE SPILL TO THE TDOT

 PROJECT SUPERVISOR
- 11.2.9. SPILL RESPONSE EQUIPMENT WILL BE INSPECTED AND MAINTAINED BY THE CONTRACTOR AS NECESSARY TO REPLACE ANY MATERIALS USED IN SPILL RESPONSE ACTIVITIES.

11.3. SPILL NOTIFICATION (5.1)

WHERE A RELEASE CONTAINING A HAZARDOUS SUBSTANCE IN AN AMOUNT EQUAL TO OR IN EXCESS OF A REPORTABLE QUANTITY ESTABLISHED UNDER EITHER 40 CFR 117 OR 40 CFR 302 OCCURS DURING A 24 HOUR PERIOD:

- 11.3.1. THE TDOT PROJECT SUPERVISOR IS RESPONSIBLE FOR NOTIFYING THE REGIONAL ENVIRONMENTAL COORDINATOR OR ASSISTANT REGIONAL ENVIRONMENTAL COORDINATOR AS SOON AS HE OR SHE HAS KNOWLEDGE OF THE DISCHARGE.
- 11.3.2. THE TDOT REGIONAL ENVIRONMENTAL COORDINATOR WILL NOTIFY THE LOCAL TDEC ENVIRONMENTAL FIELD OFFICE AND ANY OTHER APPLICABLE REGULATORY AGENCIES WITHIN 24 HOURS OF THE SPILL.
- 11.3.3. A WRITTEN DESCRIPTION OF THE RELEASE, DATE OF RELEASE AND CIRCUMSTANCES LEADING TO THE RELEASE, WHAT ACTIONS WERE TAKEN TO MITIGATE EFFECTS OF THE RELEASE, AND STEPS TAKEN TO MINIMIZE THE CHANCE OF FUTURE OCCURRENCES WILL BE SUBMITTED TO THE APPROPRIATE TDEC ENVIRONMENTAL FIELD OFFICE WITHIN 14 DAYS OF KNOWLEDGE OF THE RELEASE.
- 11.3.4. THE SWPPP MUST BE MODIFIED WITHIN 14 DAYS OF KNOWLEDGE OF THE RELEASE PROVIDING A DESCRIPTION OF THE RELEASE, CIRCUMSTANCES LEADING TO THE RELEASE, AND THE DATE OF RELEASE. THE SWPPP WILL BE REVIEWED AND MODIFIED AS NECESSARY TO IDENTIFY MEASURES TO PREVENT THE REOCCURRENCE OF SUCH RELEASES AND TO RESPOND TO SUCH RELEASES.

12. RECORD-KEEPING

12.1. REQUIRED RECORDS

TDOT OR THEIR DESIGNEE WILL MAINTAIN AT THE SITE THE FOLLOWING RECORDS OF CONSTRUCTION ACTIVITIES (3.5.3.1.m) (6.2.1):

- 12.1.1. THE DATES WHEN MAJOR GRADING ACTIVITIES OCCUR
- 12.1.2. THE DATES WHEN CONSTRUCTION ACTIVITIES TEMPORARILY OR PERMANENTLY CEASE ON A PORTION OF THE SITE
- 12.1.3. THE DATES WHEN STABILIZATION MEASURES ARE INITIATED
- 12.1.4. RECORDS OF TWICE WEEKLY EPSC INSPECTION REPORTS AND CORRECTIVE MEASURES
- 12.1.5. RECORDS OF QUALITY ASSURANCE SITE ASSESSMENTS
- 12.1.6. COPY OF SITE EPSC INSPECTOR'S TDEC LEVEL 1 CERTIFICATION
- 12.1.7. RAINFALL MONITORING PLAN (3.5.3.1.0):

12.1.7.1. EQUIPMENT

AT A MINIMUM, THE CONTRACTOR WILL INSTALL A FENCE POST TYPE RAIN GAUGE TO MEASURE RAINFALL. THE STANDARD FENCE POST RAIN GAUGE WILL BE A WEDGE-SHAPED GAUGE THAT MEASURES UP TO 6 INCHES OF RAINFALL. AN ENGLISH SCALE WILL BE PROVIDED ON ONE FACE, WITH A METRIC SCALE ON THE OTHER FACE. GRADUATION WILL BE PERMANENTLY MOLDED IN DURABLE WEATHER-RESISTANT PLASTIC. THE MINIMUM GRADUATION

WILL BE 0.01 INCH (OR 0.1MM). AN ALUMINUM BRACKET WITH SCREWS MAY BE USED TO MOUNT THE GAUGE ON A WOODEN SUPPORT.

12.1.7.2. LOCATION

THE RAIN GAUGE WILL BE LOCATED AT OR ALONG THE PROJECT SITE, AS DEFINED IN THE NOI OF THE NPDES PERMIT, IN AN OPEN AREA SUCH THAT THE MEASUREMENT WILL NOT BE INFLUENCED BY OUTSIDE FACTORS (I.E. OVERHANGS, GUTTER, TREES, ETC). AT LEAST ONE RAIN GAUGE PER LINEAR MILE IS REQUIRED ALONG (AS MEASURED ALONG THE CENTERLINE OF THE PRIMARY ALIGNMENT) THE PROJECT WHERE CLEARING, GRUBBING, EXCAVATION, GRADING, CUTTING OR FILLING IS ACTIVELY PERFORMED, OR EXPOSED SOIL HAS NOT YET BEEN PERMANENTLY STABILIZED.

12.1.7.3. METHODS

- 12.1.7.3.1. RAINFALL MONITORING WILL BE INITIATED PRIOR TO CLEARING, GRUBBING, EXCAVATION, GRADING, CUTTING, OR FILLING, EXCEPT AS SUCH MINIMAL CLEARING MAY BE NECESSARY TO INSTALL A RAIN GAUGE IN AN OPEN AREA. THE RAIN GAUGE WILL BE CHECKED FOR OPERATIONAL SOUNDNESS DAILY (DURING NORMAL BUSINESS HOURS) IN WET TIMES AND WEEKLY IN DRY TIMES. GAUGES WILL BE REPAIRED OR REPLACED ON THE SAME DAY IF FOUND TO BE NON-OPERATIONAL OR MISSING.
- 12.1.7.3.2. EACH RAIN GAUGE WILL BE READ (FOR DETAILED RECORDS OF RAINFALL) AND EMPTIED AFTER EVERY RAINFALL EVENT OCCURRING ON THE PROJECT SITE AT APPROXIMATELY THE SAME TIME OF THE DAY (DURING NORMAL BUSINESS HOURS). DURING PERIODS OF DRY CONDITIONS, IT WILL NOT BE NECESSARY TO READ THE RAIN GAUGE EVERY DAY. IN LIEU OF THIS REQUIREMENT ON WEEKENDS AND ON STATE HOLIDAYS, THE RAIN GAUGES CAN BE EMPTIED THE NEXT BUSINESS DAY AND A REFERENCE SITE USED FOR A RECORD OF DAILY AMOUNT OF PRECIPITATION FOR THOSE DAYS. A REFERENCE SITE IS THE DOCUMENTATION FROM THE CLOSEST GAUGE WITHIN PROXIMITY OF THE PROJECT FROM A RECOGNIZED SOURCE SUCH AS THE NOAA NATIONAL WEATHER SERVICE.
- 12.1.7.3.3. DETAILED RECORDS WILL BE RECORDED OF RAINFALL EVENTS INCLUDE DATES, AMOUNTS OF RAINFALL, AND THE APPROXIMATE DURATION (OR THE STARTING AND ENDING TIMES). THE RAINFALL RECORDS SHALL BE RECORDED ON THE TDOT RAINFALL RECORD SHEET AND SHALL BE MAINTAINED IN THE "DOCUMENTATION AND PERMITS" BINDER.
- 12.1.7.3.4. IF, IN THE EVENT THAT THE RAINFALL EVENT IS STILL IN PROGRESS AT THE DAILY RECORDING TIME, THE GAUGE WILL BE EMPTIED AND THE RECORD WILL INDICATE THAT THE STORM EVENT WAS STILL IN PROGRESS.
- 12.1.7.3.5. RAIN GAUGE INFORMATION (DETAILED RECORDS), INCLUDING THE LOCATION OF THE NEAREST OUTFALL, WILL BE RECORDED ON THE EPSC INSPECTION REPORT FORMS AT THE TIME OF MEASUREMENT.

12.2. KEEPING PLANS CURRENT (3.4)

- TDOT OR THEIR DESIGNEE WILL MODIFY AND UPDATE THE SWPPP WHEN ANY OF THE FOLLOWING CONDITIONS APPLY:
- 12.2.1. WHENEVER THERE IS A CHANGE IN THE SCOPE OF THE PROJECT THAT WOULD BE EXPECTED TO HAVE A SIGNIFICANT EFFECT ON THE DISCHARGE OF POLLUTANTS TO THE WATERS OF THE STATE AND WHICH HAS NOT OTHERWISE BEEN ADDRESSED IN THE SWPPP;
- 12.2.2. WHENEVER INSPECTIONS OR INVESTIGATIONS BY SITE OPERATORS, LOCAL, STATE, OR FEDERAL OFFICIALS INDICATE THE SWPPP IS PROVING INEFFECTIVE IN ELIMINATING OR SIGNIFICANTLY MINIMIZING

POLLUTANTS FROM CONSTRUCTION ACTIVITY SOURCES, OR IS OTHERWISE NOT ACHIEVING THE GENERAL OBJECTIVES OF CONTROLLING POLLUTANTS IN STORMWATER DISCHARGES ASSOCIATED WITH CONSTRUCTION ACTIVITY; WHERE LOCAL, STATE, OR FEDERAL OFFICIALS DETERMINE THAT THE SWPPP IS INEFFECTIVE IN ELIMINATING OR SIGNIFICANTLY MINIMIZING POLLUTANT SOURCES, A COPY OF ANY CORRESPONDENCE TO THAT EFFECT MUST BE RETAINED IN THE SWPPP;

- 12.2.3. WHEN ANY NEW OPERATOR AND/OR SUB-OPERATOR IS ASSIGNED OR RELIEVED OF THEIR RESPONSIBILITY TO IMPLEMENT A PORTION OF THE SWPPP-
- 12.2.4. TO PREVENT A NEGATIVE IMPACT TO LEGALLY PROTECTED STATE OR FEDERALLY LISTED OR PROPOSED THREATENED OR ENDANGERED AQUIATIC FALINA:
- 12.2.5. WHEN THERE IS A CHANGE IN CHEMICAL TREATMENT METHODS INCLUDING: USE OF DIFFERENT TREATMENT CHEMICALS, DIFFERENT DOSAGE OR APPLICATION RATES OR A DIFFERENT AREA OF APPLICATION NOT SPECIFIED ON THE EPSC PLANS; OR
- 12.2.6. WHEN A TMDL IS DEVELOPED FOR THE RECEIVING WATERS FOR A POLLUTANT OF CONCERN (SILTATION AND/OR HABITAT ALTERATION)

12.3. MAKING PLANS ACCESSIBLE

- 12.3.1. TDOT WILL RETAIN A COPY OF THIS SWPPP (INCLUDING A COPY OF THE "DOCUMENTATION AND PERMITS" BINDER AT THE CONSTRUCTION SITE (OR OTHER LOCATION ACCESSIBLE TO TDEC AND THE PUBLIC) FROM THE DATE CONSTRUCTION COMMENCES TO THE DATE OF FINAL STABILIZATION. TDOT WILL HAVE A COPY OF THE SWPPP AVAILABLE AT THE LOCATION WHERE WORK IS OCCURRING ON-SITE FOR THE USE OF OPERATORS AND THOSE IDENTIFIED AS HAVING RESPONSIBILITIES UNDER THE SWPPP WHENEVER THEY ARE ON THE CONSTRUCTION SITE (6.2).
- 12.3.2. PRIOR TO THE INITIATION OF LAND DISTURBING ACTIVITIES AND UNTIL THE SITE HAS MET THE FINAL STABILIZATION CRITERIA, TDOT OR THEIR DESIGNEE WILL POST A NOTICE NEAR THE MAIN ENTRANCE OF THE CONSTRUCTION SITE WITH THE FOLLOWING INFORMATION (3.3.3) (6.2.1):
 - 12.3.2.1. A COPY OF THE NOTICE OF COVERAGE (NOC) WITH THE NPDES PERMIT NUMBER FOR THE PROJECT;
 - 12.3.2.2. THE INDIVIDUAL NAME, COMPANY NAME, E-MAIL ADDRESS (IF APPLICABLE) AND TELEPHONE NUMBER OF THE LOCAL PROJECT SITE OWNER AND OPERATOR CONTACT;
 - 12.3.2.3. A BRIEF DESCRIPTION OF THE PROJECT; AND
 - 12.3.2.4. THE LOCATION OF THE SWPPP.
- 12.3.3. ALL INFORMATION DESCRIBED IN SECTION 10.3.2 MUST BE MAINTAINED IN LEGIBLE CONDITION. IF POSTING THIS INFORMATION NEAR A MAIN ENTRANCE IS INFEASIBLE DUE TO SAFETY CONCERNS, THE NOTICE SHALL BE POSTED IN A LOCAL BUILDING. THE NOTICE MUST BE PLACED IN A PUBLICLY ACCESSIBLE LOCATION WHERE CONSTRUCTION IS ACTIVELY UNDERWAY AND MOVED AS NECESSARY.

12.4. NOTICE OF TERMINATION (8.0)

- 12.4.1. WHEN ALL STORMWATER DISCHARGES FROM CONSTRUCTION ACTIVITIES THAT ARE AUTHORIZED BY THE PERMIT ARE ELIMINATED BY FINAL STABILIZATION, TDOT WILL SUBMIT A NOTICE OF TERMINATION (NOT) THAT IS SIGNED IN ACCORDANCE WITH THE PERMIT TO THE TDEC CENTRAL OFFICE IN NASHVILLE, TN.
- 12.4.2. FOR THE PURPOSES OF THE CERTIFICATION REQUIRED BY THE NOT, THE ELIMINATION OF STORMWATER DISCHARGES ASSOCIATED WITH THE CONSTRUCTION ACTIVITY MEANS THE FOLLOWING:
 - 12.4.2.1. ALL EARTH-DISTURBING ACTIVITIES ON THE SITE ARE COMPLETED AND ALL DISTURBED SOILS AT THE PORTION OF THE CONSTRUCTION SITE WHERE THE OPERATOR HAD CONTROL HAVE BEEN FINALLY STABILIZED; AND
 - 12.4.2.2. ALL CONSTRUCTION MATERIALS, WASTE AND WASTE HANDLING DEVICES, AND ALL EQUIPMENT, AND VEHICLES THAT WERE USED DURING CONSTRUCTION HAVE BEEN REMOVED AND PROPERLY DISPOSED; AND
 - 12.4.2.3. ALL STORMWATER CONTROLS THAT WERE INSTALLED AND MAINTAINED DURING CONSTRUCTION, EXCEPT THOSE THAT ARE INTENDED FOR LONG-TERM USE FOLLOWING TERMINATION OF PERMIT COVERAGE, HAVE BEEN REMOVED: AND

- 12.4.2.4. ALL POTENTIAL POLLUTANTS AND POLLUTANT GENERATING ACTIVITIES ASSOCIATED WITH CONSTRUCTION HAVE BEEN REMOVED; AND
- 12.4.2.5. THE PERMITTEE HAS IDENTIFIED WHO IS RESPONSIBLE FOR ONGOING MAINTENANCE OF ANY STORMWATER CONTROLS LEFT ON THE SITE FOR LONG-TERM USE FOLLOWING TERMINATION OF PERMIT COVERAGE; AND
- 12.4.2.6. TEMPORARY EPSC MEASURES HAVE BEEN OR WILL BE REMOVED AT AN APPROPRIATE TIME TO ENSURE FINAL STABILIZATION IS MAINTAINED; AND
- 12.4.2.7. ALL STORMWATER DISCHARGES ASSOCIATED WITH CONSTRUCTION ACTIVITIES FROM THE IDENTIFIED SITE THAT ARE AUTHORIZED BY A NPDES GENERAL PERMIT HAVE OTHERWISE BEEN ELIMINATED FROM THE PORTION OF THE CONSTRUCTION SITE WHERE THE OPERATOR HAD CONTROL.

12.5. RETENTION OF RECORDS (6.2)

TDOT WILL RETAIN COPIES OF THE SWPPP, ALL REPORTS REQUIRED BY THE PERMIT, AND RECORDS OF ALL DATA USED TO COMPLETE THE NOTICE OF INTENT FOR THE PROJECT FOR A PERIOD OF AT LEAST THREE (3) YEARS FROM THE DATE THE NOT WAS FILED.

13. SITE WIDE/PRIMARY PERMITTEE CERTIFICATION (7.7.5)

I CERTIFY UNDER PENALTY OF LAW THAT THIS DOCUMENT AND ALL ATTACHMENTS WERE PREPARED UNDER MY DIRECTION OR SUPERVISION IN ACCORDANCE WITH A SYSTEM DESIGNED TO ASSURE THAT QUALIFIED PERSONNEL PROPERLY GATHER AND EVALUATE THE INFORMATION SUBMITTED. BASED ON MY INQUIRY OF THE PERSON OR PERSONS WHO MANAGE THE SYSTEM, OR THOSE PERSONS DIRECTLY RESPONSIBLE FOR GATHERING THE INFORMATION, THE INFORMATION SUBMITTED IS, TO THE BEST OF MY KNOWLEDGE AND BELIEF, TRUE, ACCURATE, AND COMPLETE. I AM AWARE THAT THERE ARE SIGNIFICANT PENALTIES FOR SUBMITTING FALSE INFORMATION, INCLUDING THE POSSIBILITY OF FINE AND IMPRISONMENT FOR KNOWING VIOLATIONS.

In Omo
AUTORIZED TO PERSONNEL SIGNATURE (3.3.1)
JIM OZMENT
PRINTED NAME
ENVIRONMENTAL DIVISION DIRECTOR
TITLE
11-14-2014
DATE

14. <u>SECONDARY PERMITTEE (OPERATOR) CERTIFICATION</u> (7.7.6)

I CERTIFY UNDER PENALTY OF LAW THAT I HAVE REVIEWED THIS DOCUMENT, ANY ATTACHMENTS, AND THE SWPPP REFERENCED ABOVE. BASED ON MY INQUIRY OF THE CONSTRUCTION SITE OWNER/DEVELOPER IDENTIFIED ABOVE AND/OR MY INQUIRY OF THE PERSON DIRECTLY RESPONSIBLE FOR ASSEMBLING THIS NOI AND SWPPP, I BELIEVE THE INFORMATION SUBMITTED IS ACCURATE. I AM AWARE THAT THIS NOI, IF APPROVED, MAKES THE ABOVE-DESCRIBED CONSTRUCTION ACTIVITY SUBJECT TO NPDES PERMIT NUMBER TNR1000000, AND THAT CERTAIN OF MY ACTIVITIES ON-SITE ARE THEREBY REGULATED. I AM AWARE THAT THERE ARE SIGNIFICANT PENALTIES, INCLUDING THE POSSIBILITY OF FINE AND IMPRISONMENT FOR KNOWING VIOLATIONS, AND FOR FAILURE TO COMPLY WITH THESE PERMIT REQUIREMENTS.

AUTHORIZE	D OPERATO	R (CONTRA	ACTOR) SIG	GNATURE (3	3.3.1)	
PRINTED NA	ME					
TITLE						
DATE						

15. ENVIRONMENTAL PERMITS (9.0)

LIST ALL ENVIRONMENTAL PERMITS AND EXPIRATION DATES FOR PROJECT (TO BE COMPLETED AT THE ENVIRONMENTAL PRECONSTRUCTION MEETING BY TDOT CONSTRUCTION OR THEIR DESIGNEE):

	ENVIRONMENTAL PERMITS							
PERMIT	YES OR NO	PERMIT OR TRACKING NO.	EXPIRATION DATE*					
TDEC ARAP								
CORPS OF ENGINEERS (COE)								
TVA 26A								
TDEC CGP								
OTHER:								

^{*}THE TDOT ENVIRONMENTAL DIVISION MUST BE NOTIFIED SIX MONTHS PRIOR TO PERMIT EXPIRATION DATE.

4.2.3 OUTFALL TABLE (3.5.1.d, 5.4.1.f)

EPSC STAGE	OUTFALL LABEL	SUB OUT- FALL	STATION CL, LT OR RT	SLOPE WITHIN ROW (%)	STAGE 1 (P1) DRAINAGE AREA (AC)	STAGE 2 (P2) DRAINAGE AREA (AC)	STAGE 3 (P3) DRAINAGE AREA (AC)	SEDIMENT BASIN OR EQUIVALENT MEASURE(S) (YES, NO OR N/A)	RECEIVING NATURAL RESOURCE NAME OR LABEL	COMMENTS
1,2	1A		39+20 LT	1.87	5.5	5.5		N/A	STR-1, UNNAMED TRIBUTARY	
1,2	1B		39+30 LT	8.00	1.0	1.0		N/A	STR-1, UNNAMED TRIBUTARY	
1,2	1C		39+30 RT	1.87	0.05	0.05		N/A	STR-1, UNNAMED TRIBUTARY	
1,2	1D		39+45 RT	8.00	2.4	2.4		N/A	STR-1, UNNAMED TRIBUTARY	

^{*} SEE COMMENTS SECTION FOR ADDITIONAL INFORMATION REGARDING DRAINAGE AREA.

ALL UNUSED FIELDS WITHIN THE OUTFALL TABLE ARE TO BE SHADED OR HATCHED TO INDICATE THEIR NON-USAGE.

EROSION PREVENTION AND SEDIMENT CONTROL NOTES

STREAM/WETLAND

- 1) ANY WORK WITHIN THE STREAM CHANNEL AREA (E.G., FOR PIER FOOTING, RIP-RAP PLACEMENT, MULTI-BARREL CULVERT/BRIDGE CONSTRUCTION, ETC.) SHALL BE SEPARATED FROM FLOWING WATER OR EXPECTED FLOW PATH AND PERFORMED DURING LOW FLOW CONDITIONS. ALL ITEMS USED WITHIN THE STREAM CHANNEL AREA FOR DIVERSION OF FLOW (OR EXPECTED FLOW), UNLESS SPECIFIED IN THE PLANS, SHALL NOT BE PAID FOR DIRECTLY BUT SHALL BE INCLUDED IN THE COST OF OTHER ITEMS. THIS NOTE EXCLUDES ANY ITEMS SPECIFIED IN THE PLANS FOR THE TEMPORARY DIVERSION CHANNELS, EC-STR-31 AND TEMPORARY DIVERSION CULVERTS, EC-STR-32 FOR SINGLE BARREL CULVERT CONSTRUCTION.
- A 30 FOOT NATURAL RIPARIAN BUFFER ZONE ADJACENT TO AND ON BOTH SIDES OF THE RECEIVING STREAM SHALL BE PRESERVED. TO THE MAXIMUM EXTENT PRACTICABLE, DURING CONSTRUCTION ACTIVITIES AT THE SITE. BUFFER ZONES ARE NOT SEDIMENT CONTROL MEASURES AND SHOULD NOT BE RELIED UPON AS PRIMARY SEDIMENT CONTROL MEASURES. THE RIPARIAN BUFFER ZONE SHALL BE ESTABLISHED BETWEEN THE TOP OF THE STREAM BANK AND THE DISTURBED CONSTRUCTION AREA. THE 30 FOOT CRITERION FOR THE WIDTH OF THE BUFFER ZONE CAN BE ESTABLISHED ON AN AVERAGE WIDTH BASIS AT A PROJECT, AS LONG AS THE MINIMUM WIDTH OF THE BUFFER ZONE IS MORE THAN 15 FEET AT ANY MEASURED LOCATION. EVERY ATTEMPT SHALL BE MADE FOR CONSTRUCTION ACTIVITIES NOT TO TAKE PLACE WITHIN THE BUFFER ZONES. BEST MANAGEMENT PRACTICES (BMPS) PROVIDING EQUIVALENT PROTECTION AS THE NATURAL RIPARIAN ZONE MAY BE USED. A JUSTIFICATION FOR USE AND DESIGN EQUIVALENCY SHALL BE DOCUMENTED WITHIN THE SWPPP. THE ENVIRONMENTAL AND ROADWAY DESIGN DIVISIONS SHALL REVIEW AND APPROVE THIS REVISION OF THE SWPPP BEFORE DISTURBANCE OF THE SITE PROCEEDS UNLESS PREVIOUSLY EXEMPT IN THE NPDES CONSTRUCTION GENERAL PERMIT. WHERE ISSUED, ARAP/401 REQUIREMENTS WILL PREVAIL IF IN CONFLICT WITH THESE BUFFER ZONE REQUIREMENTS.

NPDES

- (3) NO WORK SHALL BE STARTED UNTIL THE CONTRACTOR'S PLAN FOR THE STAGING OF THEIR OPERATIONS, INCLUDING THE PLAN FOR STAGING OF TEMPORARY AND PERMANENT EPSC MEASURES, HAS BEEN ACCEPTED BY THE ENGINEER. THE CONTRACTOR'S EPSC PLAN SHALL INCORPORATE AND SUPPLEMENT, AS ACCEPTABLE, THE BASIC EPSC DEVICES ON THE EPSC PLAN CONTAINED IN THE APPROVED SWPPP.
- (4) THE EPSC MEASURES AND/OR PLAN SHALL BE MODIFIED AS NECESSARY SO THAT THEY ARE EFFECTIVE AT ALL TIMES THROUGHOUT THE COURSE OF THE PROJECT.
- THE ACCEPTED EPSC PLAN SHALL REQUIRE THAT EPSC MEASURES BE IN PLACE BEFORE CLEARING, GRUBBING, EXCAVATION, GRADING, CUTTING OR FILLING OCCURS, EXCEPT AS SUCH WORK MAY BE NECESSARY TO INSTALL EPSC MEASURES, INCLUDING WITHOUT LIMITATION AS FOLLOWS:
 - A. INITIAL CLEARING AND GRUBBING SHALL BE LIMITED TO THAT NECESSARY FOR THE INSTALLATION OF APPLICABLE EPSC MEASURES IN ACCORDANCE WITH THE ACCEPTED EPSC PLAN INCORPORATED INTO THE SWPPP.
 - B. NO OTHER CLEARING AND GRUBBING OPERATIONS SHALL BE STARTED BEFORE APPLICABLE EPSC MEASURES ARE IN PLACE IN ACCORDANCE WITH THE ACCEPTED EPSC PLAN INCORPORATED INTO THE SWPPP.
 - C. NO CULVERT OR BRIDGE CONSTRUCTION SHALL BE STARTED BEFORE APPLICABLE EPSC MEASURES ARE IN PLACE IN ACCORDANCE WITH THE ACCEPTED EPSC PLAN INCORPORATED INTO THE SWPPP.
 - D. NO GRADING, EXCAVATION, CUTTING, FILLING, OR OTHER EARTHWORK SHALL BE STARTED BEFORE EPSC MEASURES ARE IN PLACE IN ACCORDANCE WITH THE ACCEPTED EPSC PLAN INCORPORATED INTO THE SWPPP.
- PERMANENT EPSC MEASURES SHALL BE INITIATED WITHIN 14 CALENDAR DAYS AFTER FINAL GRADING OF ANY SEQUENCE OR PHASE. TEMPORARY OR PERMANENT STABILIZATION SHALL BE INITIATED WITHIN 14 CALENDAR DAYS AFTER FINAL GRADING OR WHEN CONSTRUCTION ACTIVITIES ON A PORTION OF THE SITE ARE TEMPORARILY CEASED AND EARTH DISTURBING ACTIVITIES WILL NOT RESUME UNTIL AFTER 14 CALENDAR DAYS. PERMANENT STABILIZATION WITH PERENNIAL VEGETATION OR OTHER PERMANENTLY STABLE NON-ERODING SURFACE SHALL REPLACE ANY TEMPORARY MEASURES AS SOON AS PRACTICABLE. UNPACKED

- GRAVEL CONTAINING FINES (SILT AND CLAY SIZED PARTICLES) OR CRUSHER-RUN WILL NOT BE CONSIDERED A NON-ERODIBLE SURFACE.
- (7) STEEP SLOPES (A NATURAL OR CREATED SLOPE OF 35% GRADE (2.8H:1V)
 OR GREATER REGARDLESS OF HEIGHT) SHALL BE TEMPORARILY
 STABILIZED NO LATER THAN 7 CALENDAR DAYS AFTER CONSTRUCTION
 ACTIVITY ON THE SLOPE HAS TEMPORARILY OR PERMANENTLY CEASED.
- (8) FOR STORMWATER DISCHARGES ASSOCIATED WITH CONSTRUCTION SUPPORT ACTIVITIES; TDOT PROJECTS ARE COVERED UNDER THE "WASTE AND BORROW" MANUAL PER THE SSWMP.
- 9) EXCEPT AS OTHERWISE SPECIFIED, THERE ARE NO KNOWN SPECIAL ENVIRONMENTAL FACTORS PRESENT ON THIS PROJECT THAT INDICATE A NEED FOR SEASONAL LIMITATIONS ON THE CLEARING, GRUBBING, EXCAVATION, GRADING, CUTTING OR FILLING OPERATIONS OR ON THE TOTAL AREA OF EXPOSED SOIL.


UTILITY RELOCATION

- (10) RAIN WATER WHICH COLLECTS IN THE UTILITY TRENCH SHALL BE PUMPED INTO A DEWATERING STRUCTURE OR SEDIMENT FILTER BAG AND MAINTAINED.
- (11) SILT FENCE SHALL BE INSTALLED ON THE DOWNSTREAM SIDE OF STOCKPILED SOIL. TRENCHING ACROSS WET WEATHER CONVEYANCES SHALL BE DONE DURING NO FLOW CONDITIONS AND STABILIZED BY THE END OF THE WORK DAY
- (12) UTILITY CROSSINGS FOR PERENNIAL STREAMS SHALL BE CONSTRUCTED IN ACCORDANCE WITH TDOT STANDARDS AND NO WORK SHALL BE CONDUCTED IN FLOWING WATERS. TENNESSEE DEPARTMENT OF ENVIRONMENT AND CONSERVATION (TDEC) REGULATIONS APPLY TO UTILITIES IN THIS PROJECT IN REGARD TO EROSION PREVENTION AND SEDIMENT CONTROL (EPSC). THE STATE CONTRACTOR SHALL COMPLY WITH ALL REQUIREMENTS OF THE STORM WATER POLLUTION PREVENTION PLANS (SWPPP).
- (13) IT IS THE RESPONSIBILITY OF THE STATE UTILITY CONTRACTOR INSTALLER TO PROTECT FROM EROSION EXPOSED EARTH RESULTING FROM THEIR OPERATIONS AND TO PROVIDE FOR CONTAINMENT OF SEDIMENT THAT MAY RESULT FROM THEIR WORK. PRIOR TO BEGINNING WORK, ADEQUATE MEASURES MUST BE IN PLACE TO TRAP ANY SEDIMENT THAT MAY TRAVEL OFF-SITE IN THE EVENT OF RAIN. DURING THE PROGRESSION OF THEIR WORK, EXPOSED EARTH AREAS SHALL BE STABILIZED AS SOON AS POSSIBLE TO PREVENT EROSION. AT NO TIME SHALL EXPOSED EARTH RESULTING FROM THEIR OPERATIONS HAVE UNPROTECTED ACCESS TO FLOWING OFF-SITE AND ENTERING WATERS OF THE STATE/U.S.
- (14) FOR THE INSTALLATION OF BURIED UTILITIES (PIPES AND CABLES), TRENCHES SHALL BE BACKFILLED DAILY AS CONSTRUCTION PROCEEDS. BACKFILLED TRENCHES SHALL BE SEEDED AND MULCHED OR SODDED DAILY IF POSSIBLE, BUT NO LATER THAN SEVEN DAYS AFTER BEING BACKFILLED. ANY TEMPORARY SPOIL OF EXCAVATED EARTH SHALL BE LOCATED WITHIN TDOT EROSION PREVENTION AND SEDIMENT CONTROL (EPSC) MEASURES OR RECEIVE SEPARATE EPSC MEASURES. IF TRENCHES ARE NOT BACKFILLED OVERNIGHT, APPROPRIATE EPSC MEASURES WILL BE INSTALLED BY THE STATE UTILITY CONTRACTOR UNTIL SUCH TIME AS THE TRENCH IS BACKFILLED.
- (15) IN REGARD TO EROSION PREVENTION AND SEDIMENT CONTROL (EPSC), TENNESSEE DEPARTMENT OF ENVIRONMENT AND CONSERVATION (TDEC) REGULATIONS APPLY TO THE STATE UTILITY CONTRACTORS IN THIS PROJECT, THEREFORE, THE STATE CONTRACTOR SHALL COMPLY WITH ALL REQUIREMENTS OF THE STORM WATER POLLUTIONS PREVENTION PLANS (SWPPP). THE STATE CONTRACTOR IS RESPONSIBLE FOR EPSC MEASURES RELATED TO UTILITY CONSTRUCTION INCLUDED IN THE STATE CONTRACT WORK.
- (16) TRENCHES FORMED FOR THE INSTALLATION OF BURIED UTILITIES MAY CAUSE STORM WATER RUNOFF TO CONCENTRATE AT THE TRENCH LINE. ADDITIONAL EROSION PREVENTION AND SEDIMENT CONTROL (EPSC) MEASURES MAY BE REQUIRED TO BE INSTALLED AS APPROVED BY THE TDOT PROJECT ENGINEER.
- TOOT RIGHT-OF-WAY, EROSION PREVENTION AND SEDIMENT CONTROL (EPSC) SHALL BE INSTALLED PRIOR TO CLEARING (TRENCHING AND ASSOCIATED BLASTING) IN THOSE AREAS NECESSARY TO PREVENT SEDIMENT FROM LEAVING THE CONSTRUCTION AREA. THESE EPSC MEASURES SHALL REMAIN UNTIL THE BACKFILLED TRENCH IS STABILIZED WITH FINAL VEGETATIVE COVER.

- (18) THE UTILITY CONTRACTOR SHALL RESTORE ALL AFFECTED WET WEATHER CONVEYANCES TO THE EXISTING TOPOGRAPHIC CONDITIONS (AS APPROVED BY THE TDOT PROJECT ENGINEER).
- (19) THE UTILITY CONTRACTOR WILL PROVIDE APPROPRIATE EROSION PREVENTION AND SEDIMENT CONTROL (EPSC) MEASURES TO REPLACE IN-PLACE EPSC MEASURES REMOVED TO FACILITATE THE INSTALLATION OF UTILITIES. REPLACEMENT OF EPSC MEASURES WILL BE COORDINATED WITH THE TDOT PROJECT ENGINEER BEFORE COMMENCING WORK.

TYPE	YEAR	PROJECT NO.	NO.
R.O.W.	2013	BR-STP-293(11)	8
CONST.	2014	BR-STP-293(11)	9
-			

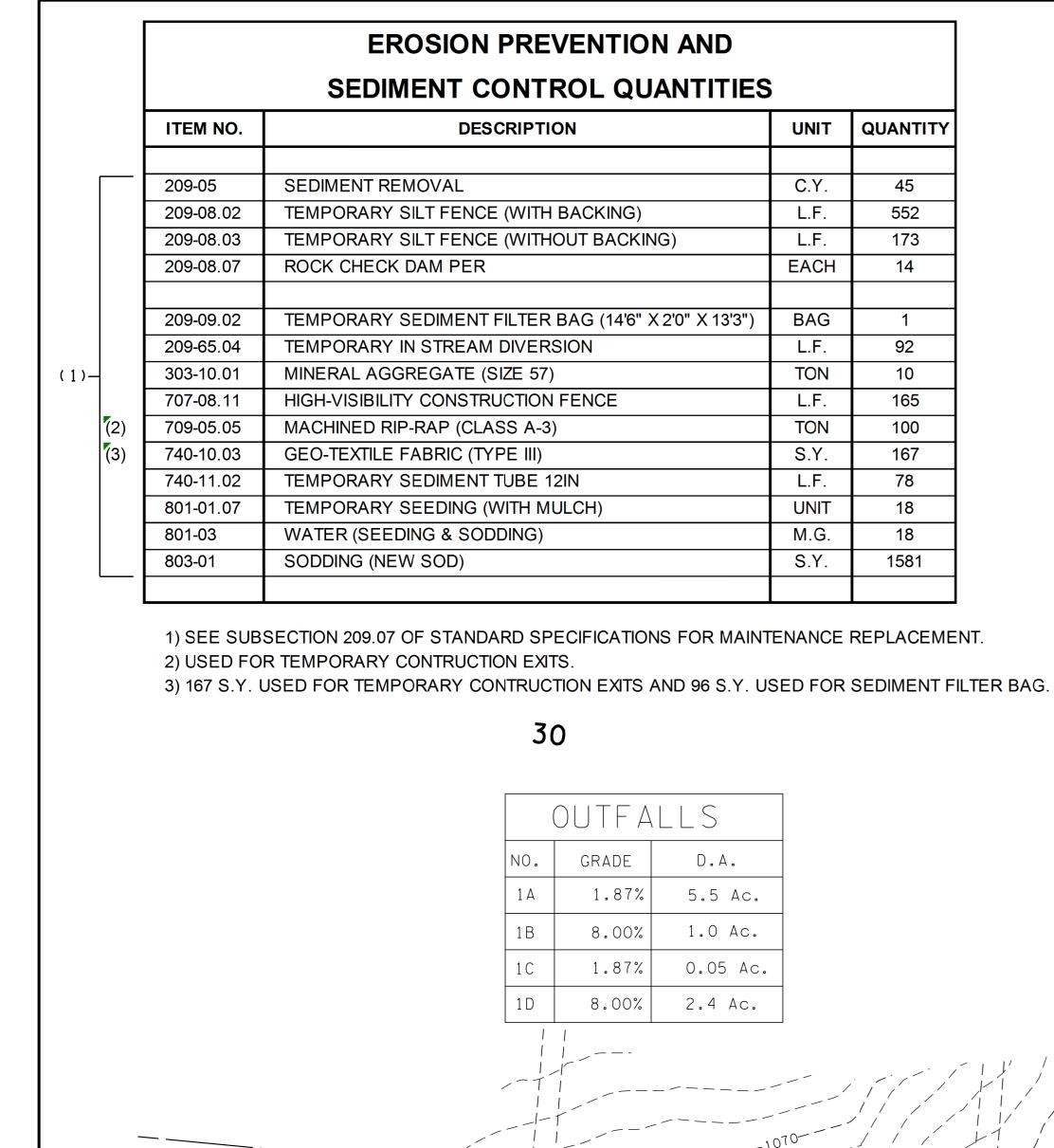




STATE OF TENNESSEE

DEPARTMENT OF TRANSPORTATION

EROSION
PREVENTION
AND SEDIMENT
CONTROL NOTES



WETLAND 1 IMPACT

AREA OF PERMANENT IMPACT= 0.067 AC.
VOLUME OF PERMANENT IMPACT= 108 C.Y.

WETLAND 2 IMPACT

AREA OF PERMANENT IMPACT= 0.061 AC. VOLUME OF PERMANENT IMPACT= 98 C.Y.

LEGEND

LEGEND

	EROS I SED I M		
	SYMBOL	ITEM	STD. DWG.
	* SFB * SFB * SFB*	SILT FENCE WITH WIRE BACKING	EC-STR-3C
	* SF * SF * SF *	SILT FENCE	EC-STR-3B
	* HVF * HVF	HIGH VISIBILITY FENCE	S-F-1
	** TUBE ** TUBE **	SEDIMENT TUBE	EC-STR-37
	* 815 * 815 *	SEDIMENT FILTER BAG	EC-STR-2
	TCE	TEMPORARY CONSTRUCTION EXIT	EC-STR-25
	—I N— D I V —	INSTREAM DIVERSION	EC-STR-30 EC-STR-30A
1-)		ROCK CHECK DAM (V-DITCH)	EC-STR-6

YEAR PROJECT NO. TYPE BR-STP-293(11) R.O.W. CONST. BR-STP-293(11)

REV. 8-8-2014: CHANGED WETLAND IMPACT TABLE 1 TO INCLUDE ONLY AREA INSIDE ROW. REMOVED HATCHING FROM WTL-1 AND MODIFIED HVF AND SFB AROUND WTL-1 AND STR-1.


NOTE: CONSTRUCTION OF PROPOSED 51.42' OF 3@14'X 9' BOX BRIDGE SHALL BE PERFORMED DURING LOW FLOW CONDITIONS.

BEGIN PROJ. BR-STP 293(11)

STA. 36+96.79

N 703968.8683

E 2151300.4701



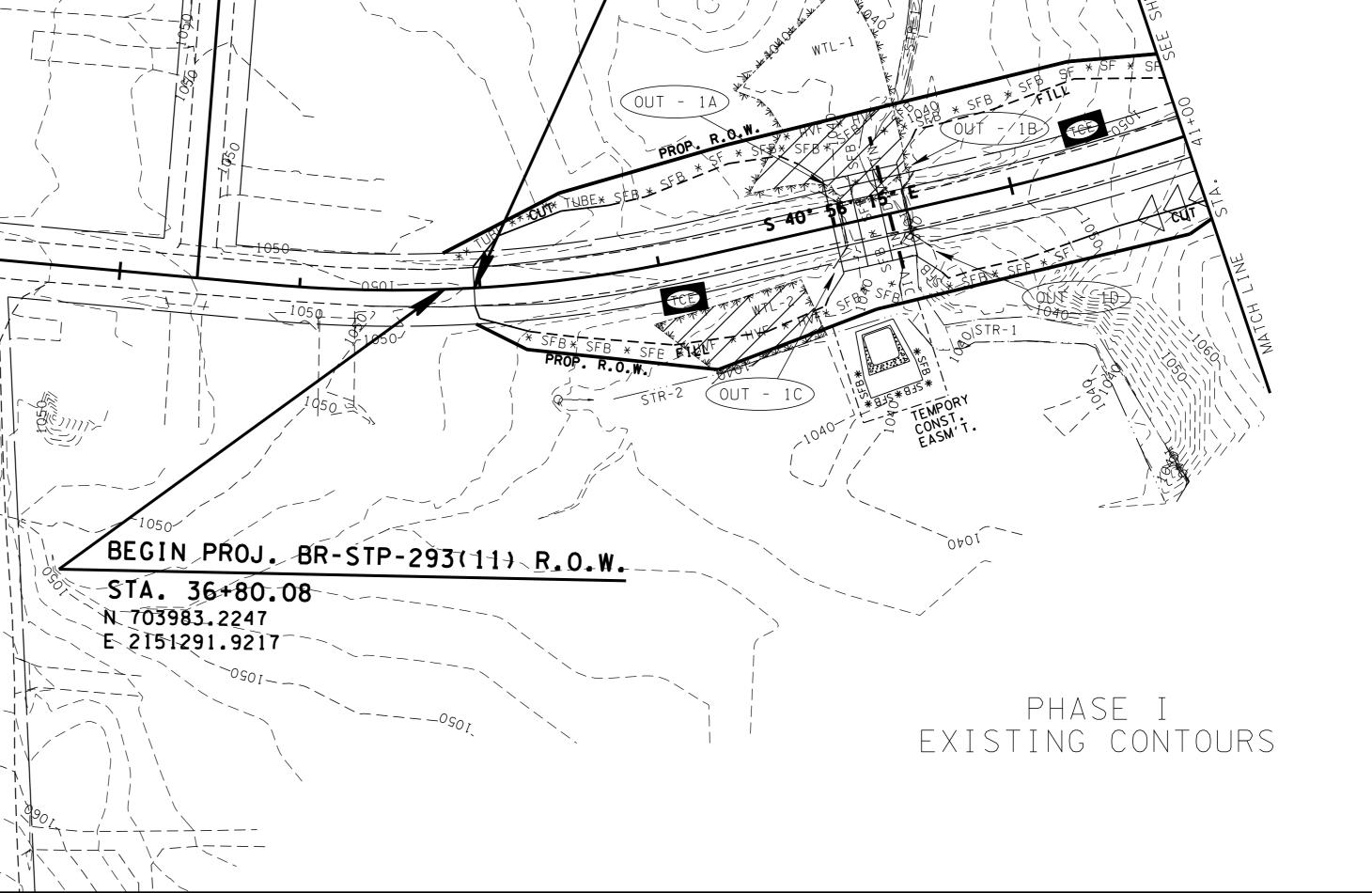
COORDINATES ARE NAD/83(1995),
ARE DATUM ADJUSTED BY THE
FACTOR OF 1.00007 AND TIED TO
THE TGRN. ALL ELEVATIONS ARE
REFERENCED TO THE NAVD 1988.

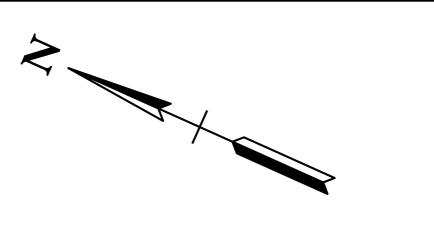
STATE OF TENNESSEE

DEPARTMENT OF TRANSPORTATION

EROSION PREVENTION AND SEDIMENT CONTROL PLAN

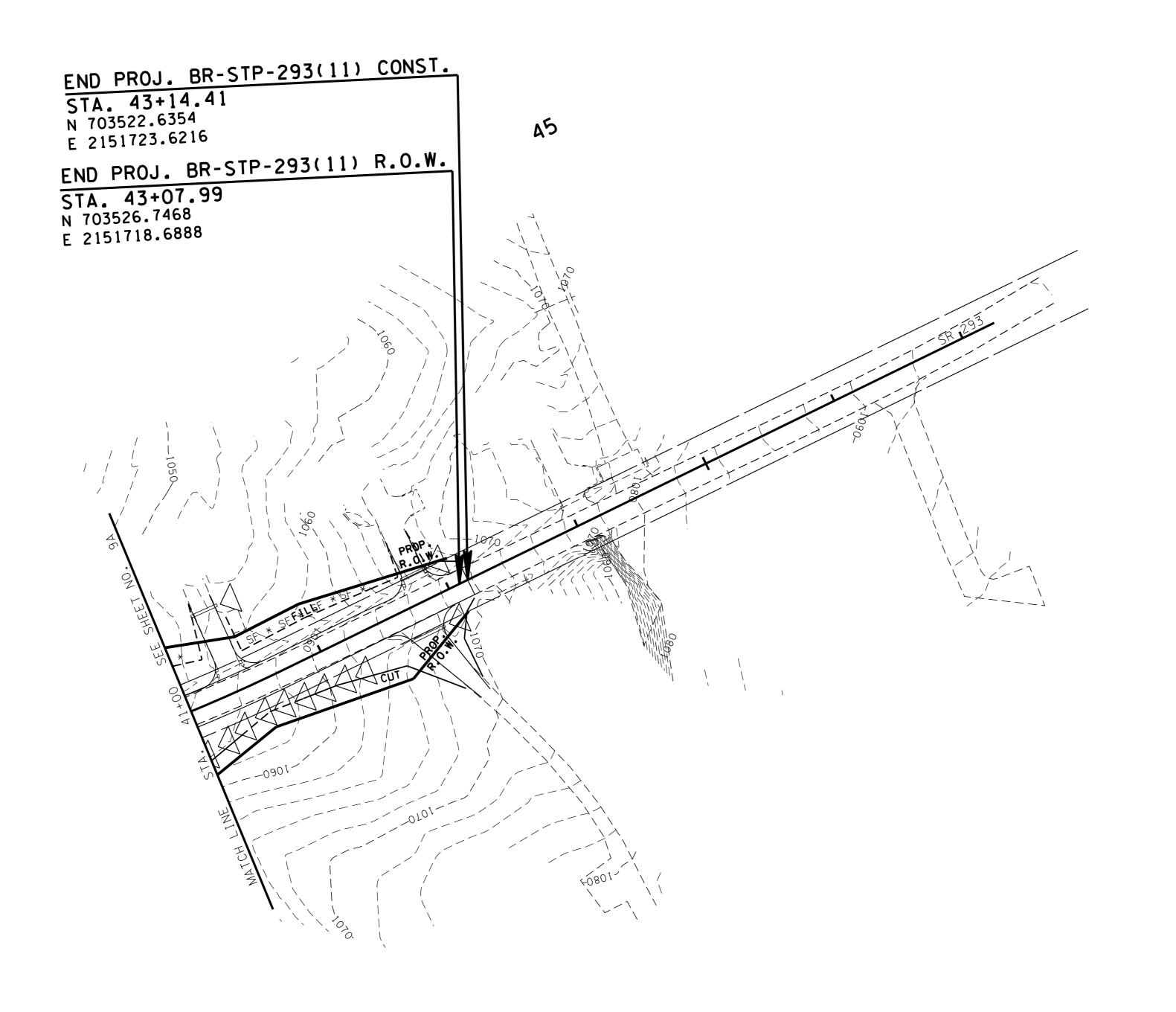
STA. 36+00 TO STA. 41+00






TYPE	YEAR	PROJECT NO.	SHEET NO.
R.O.W.	2013	BR-STP-293(11)	8B
CONST.	2014	BR-STP-293(11)	9B

REV. 5-13-2014: CHANGED END R.O.W. PROJECT LIMIT.



PHASE I EXISTING CONTOURS





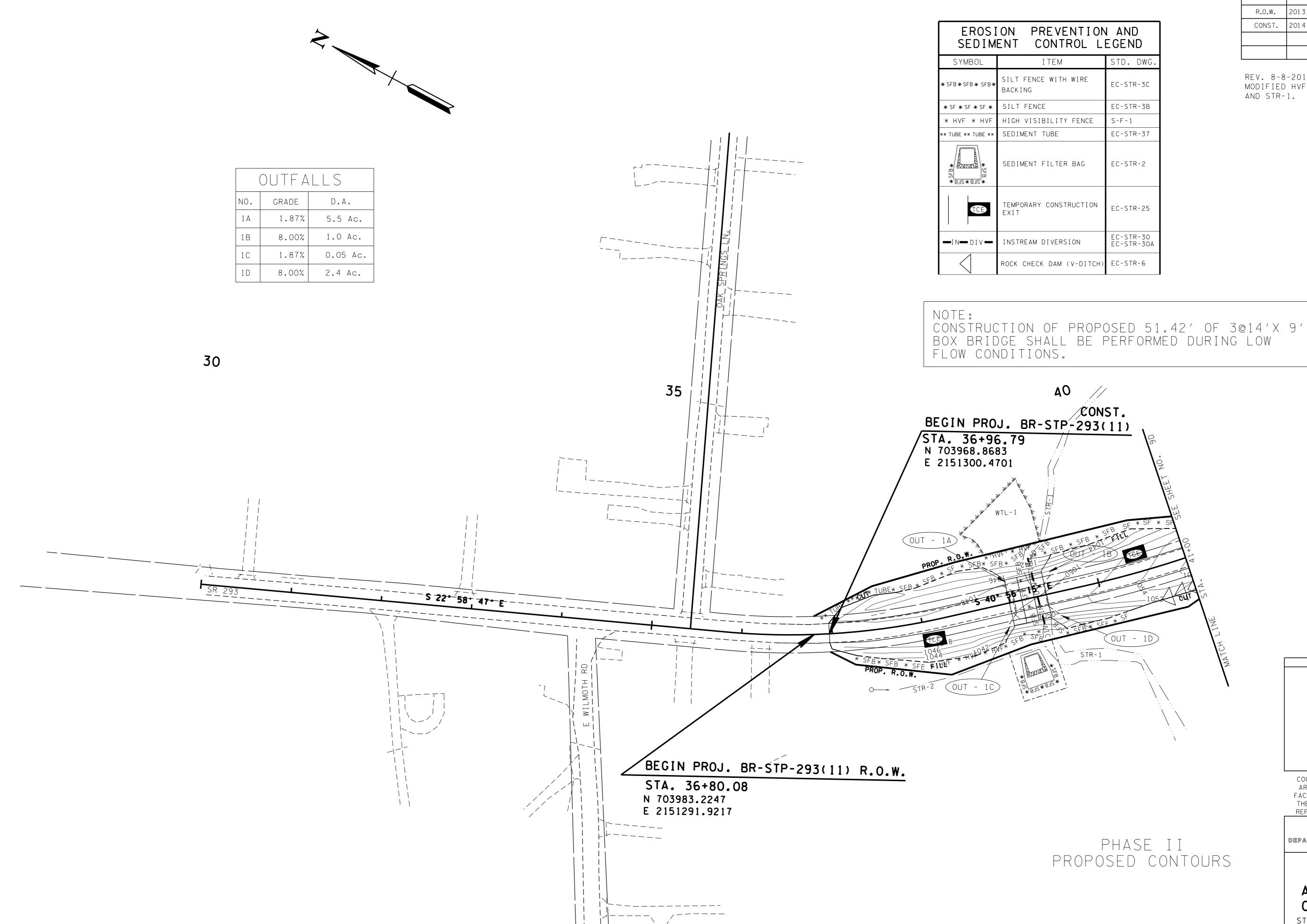
COORDINATES ARE NAD/83(1995),
ARE DATUM ADJUSTED BY THE
FACTOR OF 1.00007 AND TIED TO
THE TGRN. ALL ELEVATIONS ARE
REFERENCED TO THE NAVD 1988.

STATE OF TENNESSEE

DEPARTMENT OF TRANSPORTATION


EROSION
PREVENTION
AND SEDIMENT
CONTROL PLAN

STA.41+00 TO STA.47+24.62 SCALE: 1"= 50'



TYPE PROJECT NO. BR-STP-293(11) BR-STP-293(11)

REV. 8-8-2014: ADDED WTL-1 AND MODIFIED HVF AND SFB AROUND WTL-1

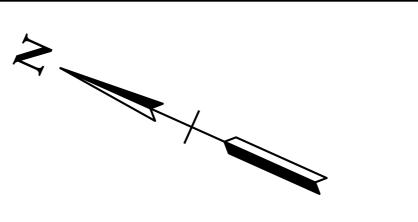


COORDINATES ARE NAD/83(1995),
ARE DATUM ADJUSTED BY THE
FACTOR OF 1.00007 AND TIED TO
THE TGRN. ALL ELEVATIONS ARE
REFERENCED TO THE NAVD 1988.

STATE OF TENNESSEE DEPARTMENT OF TRANSPORTATION

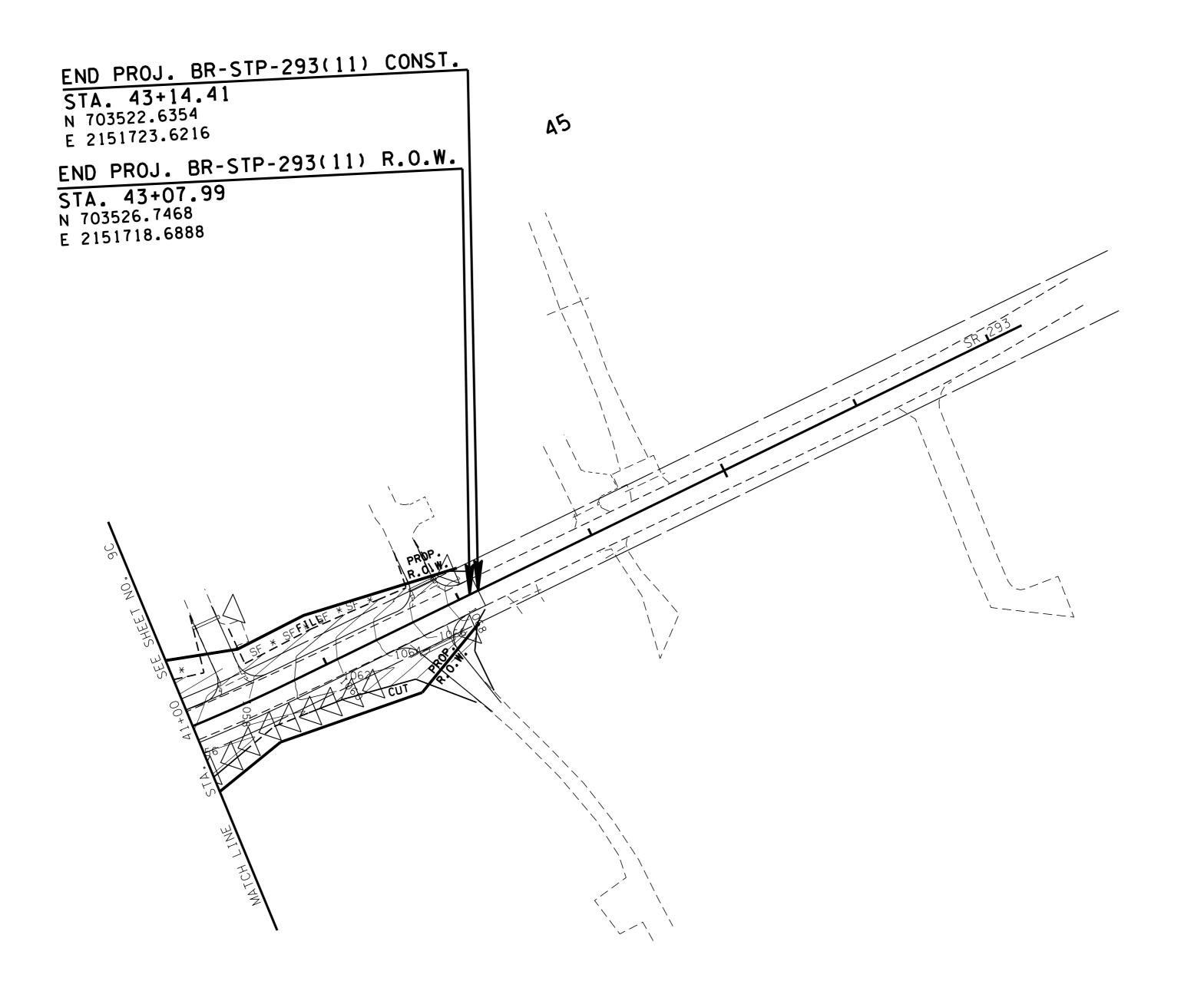
EROSION PREVENTION AND SEDIMENT CONTROL PLAN

STA.36+00 TO STA.41+00




	TYPE	YEAR	PROJECT NO.	SHEET NO.
	R.O.W.	2013	BR-STP-293(11)	8D
	CONST.	2014	BR-STP-293(11)	9D
ĺ				

REV. 5-13-2014: CHANGED END R.O.W. PROJECT LIMIT.



PHASE II PROPOSED CONTOURS





COORDINATES ARE NAD/83(1995),
ARE DATUM ADJUSTED BY THE
FACTOR OF 1.00007 AND TIED TO
THE TGRN. ALL ELEVATIONS ARE
REFERENCED TO THE NAVD 1988.

STATE OF TENNESSEE

DEPARTMENT OF TRANSPORTATION

EROSION
PREVENTION
AND SEDIMENT

CONTROL PLAN
STA.41+00 TO STA.47+24.62
SCALE: 1"= 50'

Index Of Sheets

SEE SHEET 1A FOR INDEX

STATE OF TENNESSEE DEPARTMENT OF TRANSPORTATION BUREAU OF ENGINEERING

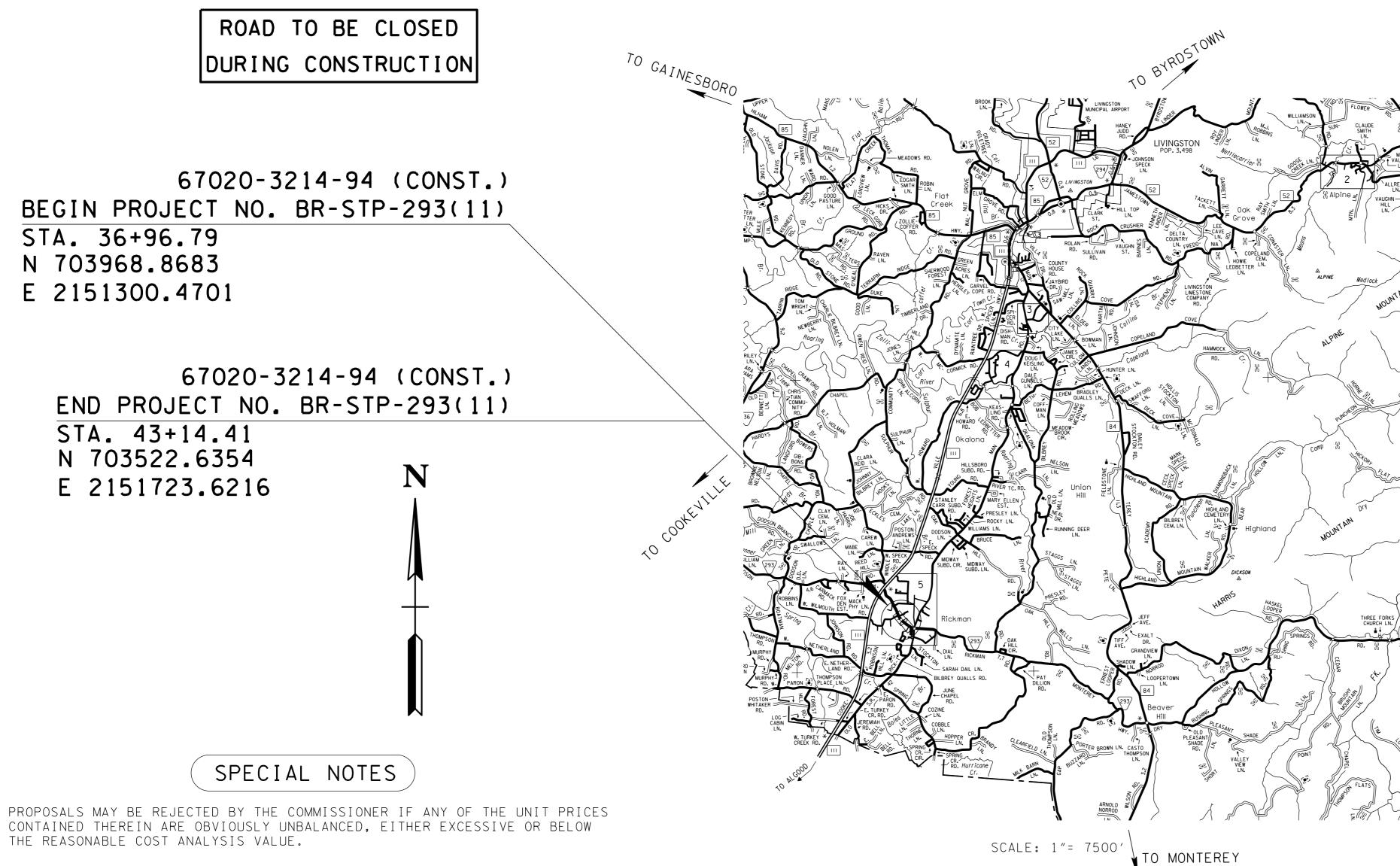
TENN. 2014 BR-STP-293(11) 67020-3214-94

OVERTON COUNTY

SR-293 BRIDGE OVER BRANCH, L.M. 5.34

CONSTRUCTION


STATE HIGHWAY NO. 293 F.A.H.S. NO. N/A



NO EXCLUSIONS NO EQUATIONS



OVERTON COUNTY



DATE:

APPROVED:

WILL REQUIRE DESIGN EXCEPTION FOR 40 M.P.H.

TRAFFIC	DATA
ADT (2014)	2520
ADT (2034)	3540
DHV (2034)	389
D	65 - 35
T (ADT)	3 %
T (DHV)	2 %
V	50 MPH

Survey Date: 08-17-2012 11-06-2012 04-02-2013

U.S. DEPARTMENT OF TRANSPORTATION FEDERAL HIGHWAY ADMINISTRATION APPROVED:

DATE

DIVISION ADMINISTRATOR

TDOT DESIGN SUPERVISOR 2 ROBERT BRAUN P.E.

THIS PROJECT TO BE CONSTRUCTED UNDER THE STANDARD SPECIFICATIONS OF THE

SPECIFICATIONS AND SPECIAL PROVISIONS CONTAINED IN THE PLANS AND IN

TENNESSEE DEPARTMENT OF TRANSPORTATION DATED MARCH 1, 2006 AND ADDITIONAL

CHECKED BY <u>Darell Bridges</u>

DESIGNER FRANK RAINEAR

THE PROPOSAL CONTRACT.

P.E. NO. 67020-1214-94 (DESIGN)

PIN NO. 115690.00

0.116 MILES

0.000 MILES

0.008 MILES

0.116 MILES

* Box Bridge Length not included in project length.

ROADWAY LENGTH

PROJECT LENGTH

* BOX BRIDGE LENGTH

BRIDGE LENGTH

INDEX

STANDARD ROADWAY DRAWINGS

SHEET NAME		SHEET NO.	DWG. NO	REV.	DESCRIPTION
TITLE SHEET		1	STD-17-15		WINGWALL & SPECIAL RETAINING WALL DESIGN
INDEX AND STANDARD DRAWINGS	S	1A	OTD 47.40		SECTIONS
ESTIMATED ROADWAY QUANTITIE	S	2	STD-17-16		WINGWALL DESIGN SECTION
ESTIMATED UTILITIES QUANTITIES	S	2A	STD-17-17		BACKFILL AND DRAINAGE DETAILS
TYPICAL SECTIONS AND PAVEMENT SCHEDULE		2B	STD-17-18		BACKFILL DETAILS
GENERAL NOTES		2C, 2D	STD-17-23		SIDEWALK AND MISCELLANEOUS DETAILS
GENERAL NOTES AND SPECIAL NO	OTES	2E	STD-17-24		WARPED SLOPE DETAIL
TABULATED QUANTITIES		2F	STD-17-29		PRECAST BOX CULVERT DETAILS
RIGHT-OF-WAY ACQUISITION TAB	LE	3	STD-17-100		BOX BRIDGE, 3 BARRELS AT 14', CLEAR HTS. 8' - 11', 0 - 60' FILL
PROPERTY MAP		3A	ROADWAY	DESIGN S	STANDARDS
PRESENT LAYOUT		4, 5	RD-A-1	12-18-99	STANDARD ABBREVIATIONS
R.O.W. DETAILS		4A, 5A	RD-L-1	10-26-94	STANDARD LEGEND
PROPOSED LAYOUT		4B, 5B	RD-L-2	09-05-01	STANDARD LEGEND FOR UTILITY INSTALLATIONS
PROPOSED PROFILES		4C	RD-L-5	05-01-08	STANDARD LEGEND FOR EROSION PREVENTION AND
PROFILE OF PRIVATE DRIVES		6			SEDIMENT CONTROL
DRAINAGE MAPS		7, 7A	RD-L-6	03-30-10	STANDARD LEGEND FOR EROSION PREVENTION AND SEDIMENT CONTROL
CULVERT CROSS SECTIONS		8	RD-L-7	05-24-12	STANDARD LEGEND FOR EROSION PREVENTION AND
EROSION PREVENTION AND SEDIMENT CONTROL NOTES		9			SEDIMENT CONTROL
EROSION PREVENTION AND SEDING TRAFFIC CONTROL PLAN			RD01-S-11	04-04-03	DESIGN AND CONSTRUCTION DETAILS FOR ROADSIDE SLOPE DEVELOPMENT
SOILS SHEETS			RD01-S-11A	10-15-02	ROADSIDE DITCH DETAILS FOR DESIGN AND CONSTRUCTION
ROADWAY CROSS SECTIONS			RD01-SE-3	10-15-02	RURAL SUPERELEVATION DETAILS
UTILITIES INDEX			RD01-3E-3		DESIGN STANDARDS FOR COLLECTOR ROADS AND
STORM WATER POLLUTION PREVI			KD01-13-2	10-15-02	STREETS
NATURAL STREAM DESIGN PLAN I	,		ROADWAY AND PAVEMENT APPURTENANCES		
			RP-D-15	07-15-08	DETAILS OF STANDARD CONCRETE DRIVEWAYS
"NO PROJECT COMMITMENTS SHE	EETS INCLUDED IN THIS SET OI	F PLANS"	RP-I-5	12-18-96	EXAMPLES OF STREET AND ALLEY INTERSECTIONS
			RP-R-1	05-27-01	STANDARD RAMPS TO SIDE ROADS
STANDAR	D BRIDGE DRAWINGS		SAFETY A	PPURTEN	ANCES AND FENCE
DWG. NO. REV. DESCR	RIPTION		S-CZ-1		CLEAR ZONE CRITERIA
BRIDGE APPURTENANCES	S ENGLISH (NEW STRUC	TURES)	S-F-1	05-24-12	HIGH VISIBILITY FENCE
STD-10-1 4-08-05 MISCE	LLANEOUS ABUTMENT AND DR	AINAGE DETAILS	S-PL-3	07-11-13	SAFETY PLAN: MINIMUM INSTALLATION AT BRIDGE
BRIDGE APPURTENANCES	S ENGLISH (LRFD BOX O	CULVERTS)	0.20		ENDS
STD-17-1 INDEX	OF DRAWINGS		S-PL-6		SAFETY PLAN SAFETY HARDWARE PLACEMENT
STD-17-2 TERMII	NOLOGY		S-GR31-1		W-BEAM GUARDRAIL
STD-17-3 GENER	RAL NOTES		S-GRS-2		SPECIAL CASE: GUARDRAIL ATTACHMENT TO CONCRETE DECKS
STD-17-4 DESIG	N SECTION LIMITS		S-GRT-2		TYPE 38 GUARDRAIL TERMINAL
STD-17-5 TYPICA	AL SECTION AND DETAILS		S-GRT-2P		EARTH PAD FOR TYPE 38 TERMINAL
STD-17-6 TYPICA	AL ELEVATIONS		J J N 1 41		
•	RAIL & EDGE BEAM DETAILS - 45 DEG	SKEW NOT LESS			

DWG. NO REV. DESCRIPTION

TRAFFIC CONTROL APPURTENANCES

T-M-1	11-01-11	DETAILS OF PAVEMENT MARKINGS FOR CONVENTIONAL ROADS AND MARKING ABBREVIATIONS
T-M-2	01-15-13	DETAILS OF PAVEMENT MARKINGS FOR CONVENTIONAL ROADS
T-M-16	11-01-11	ASPHALT SHOULDER RUMBLE STRIPE INSTALLATION DETAILS FOR NON-ACCESS CONTROLLED ROUTES
T-S-10	04-04-12	STANDARD MOUNTING DETAILS FLAT SHEET SIGNS ALUMINUM-STEEL DESIGN
T-S-17	07-19-13	STANDARD GROUND MOUNTED SIGN USING PERFORATED/KNOCKOUT SQUARE TUBE
T-S-19	07-19-13	STANDARD STEEL SIGN SUPPORTS
T-S-20	11-01-11	SIGN DETAILS
EROSION F	PREVENTI	ON AND SEDIMENT CONTROL
EC-STR-2	08-01-12	SEDIMENT FILTER BAG
EC-STR-3B	08-01-12	SILT FENCE
EC-STR-3C	08-01-12	SILT FENCE WITH WIRE BACKING
EC-STR-3E	04-01-08	SILT FENCE FABRIC JOINING DETAILS

ROCK CHECK DAM

SEDIMENT TUBE

EXIT, CONSTRUCTION FORD

TEMPORARY CULVERT CROSSING, CONSTRUCTION

INSTREAM DIVERSION (WITHOUT TRAFFIC)

EC-STR-6

EC-STR-25

EC-STR-30

EC-STR-37

08-01-12

08-01-12

08-01-12




SHEET NO.

PROJECT NO.

BR-STP-293(11)

TYPE

CONST.



STATE OF TENNESSEE DEPARTMENT OF TRANSPORTATION

> INDEX AND STANDARD DRAWINGS

STD-17-9

STD-17-10

STD-17-11

INTERIOR WALL END TREATMENTS

TYPICAL WINGWALL DETAILS AND NOTES

WINGWALL DIMENSIONS AND QUANTITIES

ITEM NO.	DESCRIPTION	UNIT	QUANTIT
105-01	CONSTRUCTION STAKES, LINES AND GRADES	LS	1
201-01	CLEARING AND GRUBBING	LS	1
203-01	ROAD & DRAINAGE EXCAVATION (UNCLASSIFIED)	C.Y.	545
203-03	BORROW EXCAVATION (UNCLASSIFIED)	C.Y.	766
203-06	WATER	M.G.	15
204-08	FOUNDATION FILL MATERIAL	C.Y.	84
209-05	SEDIMENT REMOVAL	C.Y.	45
209-08.02	TEMPORARY SILT FENCE (WITH BACKING)	L.F.	552
209-08.03	TEMPORARY SILT FENCE (WITHOUT BACKING)	L.F.	173
209-08.07	ROCK CHECK DAM PER	EACH	14
209-09.02	TEMPORARY SEDIMENT FILTER BAG (14'6" X 2'0" X 13'3")	BAG	1
209-65.04	TEMPORARY IN STREAM DIVERSION	L.F.	92
303-01	MINERAL AGGREGATE, TYPE A BASE, GRADING D	TON	1602
303-01.01	GRANULAR BACKFILL (ROADWAY)	TON	720
303-10.01	MINERAL AGGREGATE (SIZE 57)	TON	10
307-01.08	ASPHALT CONC MIX (PG64-22) (BPMB-HM) GRADING B-M2	TON	161
402-01	BITUMINOUS MATERIAL FOR PRIME COAT (PC)	TON	4
402-02	AGGREGATE FOR COVER MATERIAL (PC)	TON	13
403-01	BITUMINOUS MATERIAL FOR TACK COAT (TC)	TON	3
403-02	ASPHALT CEMENT FOR TACK COAT (TC)	TON	1
411-01.10	ACS MIX(PG64-22) GRADING D	TON	619
411-12.03	SCORING FOR RUMBLE STRIPE (NON-CONTINUOUS) (8IN WIDTH)	L.M.	1
604-03.01	CLASS A CONCRETE (BRIDGES)	C.Y.	275
604-03.02	STEEL BAR REINFORCEMENT (BRIDGES)	LB.	51780
607-39.02	18" PIPE CULVERT (SIDE DRAIN)	L.F.	66
701-02	CONCRETE DRIVEWAY	S.F.	1611
705-01.04	METAL BEAM GUARD FENCE	L.F.	150
705-02.02	SINGLE GUARDRAIL (TYPE 2)	L.F.	138
705-04.07	TAN ENERGY ABSORBING TERM (NCHRP 350, TL3)	EACH	4
707-08.11	HIGH-VISIBILITY CONSTRUCTION FENCE	L.F.	165
708-02.01	MARKERS (CONCRETE R.O.W. POSTS)	EACH	14
709-05.05	MACHINED RIP-RAP (CLASS A-3)	TON	100
709-05.06	MACHINED RIP-RAP (CLASS A-1)	TON	1721
712-01	TRAFFIC CONTROL	LS	1
712-05.01	WARNING LIGHTS (TYPE A)	EACH	4
712-06	SIGNS (CONSTRUCTION)	S.F.	210
712-07.03	TEMPORARY BARRICADES (TYPE III)	L.F.	40
713-15	REMOVAL OF SIGNS, POSTS AND FOOTINGS	LS	1
713-16.01	CHANGEABLE MESSAGE SIGN UNIT	EACH	3
713-16.20	SIGNS (OFFSET CROSSROAD, TN-27A)	EACH	1
713-16.21	SIGNS (CURVE SYMBOL RIGHT, W1-2R)	EACH	1
716-01.21	Snwplwble Pvmt Mrkrs (Bi-Dir)(1 Color)	EACH	48
716-13.01	SPRAY THERMO PVMT MRKNG (60 mil) (4IN LINE)	L.M.	3
717-01	MOBILIZATION	LS	1
740-10.03	GEOTEXTILE (TYPE III)(EROSION CONTROL)	S.Y.	263
740-11.02	TEMPORARY SEDIMENT TUBE 12IN (DESCRIPTION)	L.F.	78
801-01.07	TEMPORARY SEEDING (WITH MULCH)	UNIT	18
801-03	WATER (SEEDING & SODDING)	M.G.	18
00100	\ /		


(1) SEE SUBSECTION 209.07 OF STANDARD SPECIFICATIONS FOR MAINTENANCE REPLACEMENT.

(1)—

- (3) USED FOR TEMPORARY CONSTRUCTION EXITS.
- (4) USED FOR ROCK PAD (SEE SOIL SHEET NOS. 11 & 11A).
- (5) REMOVE SIGNS AND SUPPORT ON TWO +/- (2+/-) SIGNS (NO FOOTING ON THESE SIGNS) OR AS DIRECTED BY THE ENGINEER.
- (6) SEE PROPOSED LAYOUT SHEETS FOR DETAILS.
- (7) INCLUDES 1.44 L.M. ON SPECK ROAD FOR TRAFFIC CONTROL DETOUR.
- (8) 167 S.Y. USED FOR TEMPORARY CONSTRUCTION EXITS AND 96 S.Y. FOR SEDIMENT FILTER BAG. (9) INCLUDES 2 THOUSAND GALLONS FOR EROSION PREVENTION AND SEDIMENT CONTROL.

TYPE	YEAR	PROJECT NO.	SHEET NO.
CONST.	2014	BR-STP-293(11)	2





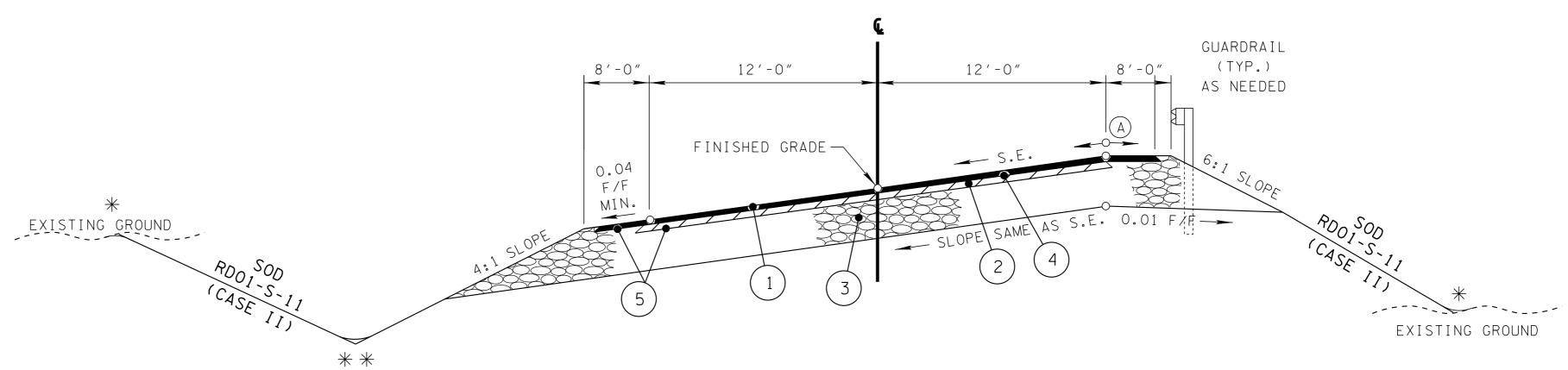
STATE OF TENNESSEE

DEPARTMENT OF TRANSPORTATION

ESTIMATED ROADWAY QUANTITIES

⁽²⁾ INCLUDES 467 TONS FOR TRAFFIC CONTROL DETOUR OVERLAY 0.6 MILES ON

SPECK ROAD AT 20' WIDTH.



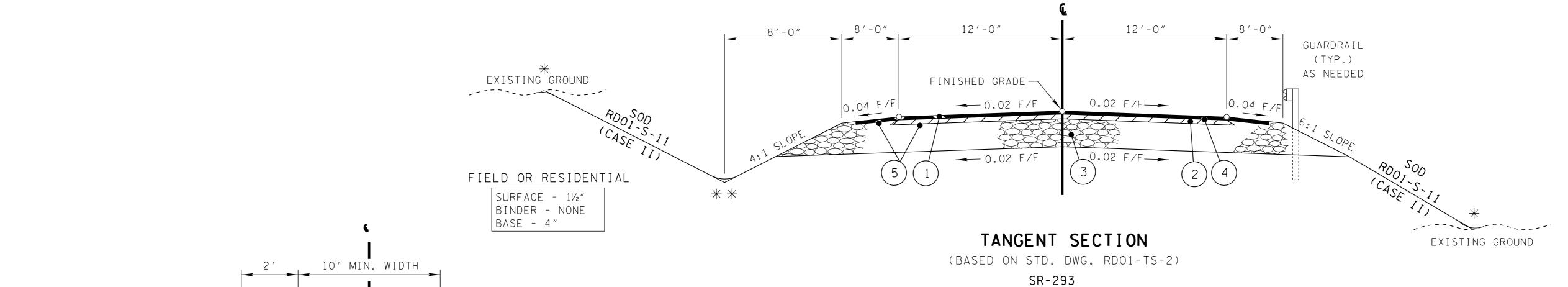
A) THE SLOPES OF THE SHOULDER AND ROADWAY PAVEMENT SHALL NOT EXCEED AN ALGEBRAIC DIFFERENCE OF 0.07.

SUPERELEVATED SECTION

(BASED ON STD. DWG. RD01-TS-2)

SR-293 STA. 36+08 TO STA. 42+52.11

STA. 42+52.11 TO STA. 43+14.41



EXISTING GROUND

EXISTING GROUND

SURFACE, ITEM NO. 411-01.10

BASE, ITEM NO. 303-01

PROTE: DITCH TO BE CONSTRUCTED WHERE DIRECTED BY THE ENGINEER

EXISTING GROUND

CUT SECTION

FILL SECTION

FIELD, OR RESIDENTIAL PROPERTY

* SEE STD. DWG. RD01-S-11 FOR ROUNDING (TYP.)

** SEE STD. DWG. RD-01-11A FOR DITCH ROUNDING

SECTION	FILL SECTION		
TYPICAL	SECTION		
PRIVATE DRIVE	E TO BUSINESS,		

PROPOSED PAVEMENT SCHEDULE								
1) SURFACE - 1.25" THICK (APPROX. 132.5 LBS/YD²) 411-01.10 ACS MIX (PG64-22) GRADING D	TACK COAT 0.07 GAL/YD ² 403-01 BITUNINOUS MATERIAL FOR TACK COAT (T.C.)							
BINDER - 2" THICK (APPROX. 226 LBS/YD²) 307-01.08 ASPHALT CONCRETE MIX (PG64-22) (BPMB-HM) GRADING B-M2)	5 PRIME COAT 402-01 BIT MAT FOR PRIME COAT (PC) @ 0.335 GAL/YD AGG (ACS) GRA D 402-02 AGGREGATE FOR COVER MATERIAL (PC) @ 8-12 LBS/YD							
3 BASE STONE - 8" THICK (FULL DEPTH UNDER SHLD'S.) 303-01 MINERAL AGGREGATE. TYPE "A" BASE. GRADING D								



TYPE

R.O.W.


CONST.

YEAR

PROJECT NO.

BR-STP-293(11)

BR-STP-293(11)



STATE OF TENNESSEE

DEPARTMENT OF TRANSPORTATION

TYPICAL
SECTIONS
AND
PAVEMENT
SCHEDULE

C:\Projects\Overton County\SR-293\002

GENERAL NOTES

GRADING

- ANY AREA THAT IS DISTURBED OUTSIDE LIMITS OF CONSTRUCTION DURING THE LIFE OF THIS PROJECT SHALL BE REPAIRED BY THE CONTRACTOR AT HIS EXPENSE.
- CERTIFICATION FOR ALL BORROW PITS MUST BE OBTAINED IN ACCORDANCE WITH SUBSECTION 107.06 OF THE STANDARD SPECIFICATIONS.
- THE CONTRACTOR SHALL NOT DISPOSE OF ANY MATERIAL EITHER ON OR OFF STATE-OWNED R.O.W. IN A REGULATORY FLOOD WAY AS DEFINED BY THE FEDERAL EMERGENCY MANAGEMENT AGENCY WITHOUT APPROVAL BY SAME. ALL MATERIAL SHALL BE DISPOSED OF IN UPLAND (NON-WETLAND) AREAS AND ABOVE ORDINARY HIGH WATER OF ANY ADJACENT WATERCOURSE. THIS DOES NOT ELIMINATE THE NEED TO OBTAIN ANY OTHER LICENSES OR PERMITS THAT MAY BE REQUIRED BY ANY OTHER FEDERAL. STATE OR LOCAL AGENCY.

SEEDING AND SODDING

(1) SOD SHALL BE PLACED AT LOCATIONS SHOWN ON THE PLANS TO PREVENT DAMAGE TO ADJACENT FACILITIES AND PROPERTY DUE TO EROSION ON ALL NEWLY GRADED CUT AND FILL SLOPES AS WORK PROGRESSES.

GUARDRAIL

 GUARDRAIL IS TO BE COMPLETE IN PLACE BEFORE THE MAINLINE ROADWAY IS OPENED TO TRAFFIC.

DRAINAGE

- (1) THE CONTRACTOR SHALL SHAPE DITCHES TO THE SPECIFIED DESIGN.
 THIS WORK WILL NOT BE MEASURED AND PAID FOR DIRECTLY, BUT THE
 COST WILL BE INCLUDED IN THE COST OF OTHER ITEMS.
- (2) CULVERT EXCAVATION FOR CONCRETE BOX OR SLAB TYPE CULVERTS OR BRIDGES WILL NOT BE MEASURED AND PAID FOR DIRECTLY, BUT THE COST WILL BE INCLUDED IN THE COST OF OTHER ITEMS.
- (3) THE CUTTING OF INLET AND OUTLET DITCHES WHERE SHOWN ON PLANS OR AS DIRECTED BY THE ENGINEER WILL BE MEASURED AND PAID FOR AS ITEM NO. 203-01 ROAD AND DRAINAGE EXCAVATION (UNCLASSIFIED).
- (4) WHERE A CULVERT (PIPE, SLAB OR BOX) IS MOVED TO A NEW LOCATION OTHER THAN THAT SHOWN ON THE PLANS, INCREASING OR DECREASING THE AMOUNT OF CULVERT EXCAVATION, NO INCREASE OR DECREASE IN THE AMOUNT OF PAYMENT WILL BE MADE DUE TO SUCH CHANGE.
- (5) DURING CONSTRUCTION OF DRAINAGE STRUCTURES ALL COST ASSOCIATED WITH MAINTAINING THE FLOW OF WATER AND TRAFFIC, AT THESE STRUCTURES, DURING THE PHASED CONSTRUCTION OF THIS PROJECT ARE TO BE INCLUDED IN THE UNIT PRICE OF THE DRAINAGE STRUCTURES AND TRAFFIC CONTROL ITEMS.

UTILITIES (see sht. no. 3)

MISCELLANEOUS

- (1) THE CONTRACTOR SHALL BE REQUIRED TO REMOVE AND RESET MAILBOXES WHERE AND AS DIRECTED BY THE ENGINEER.
- (2) NOTHING IN THE GENERAL NOTES OR SPECIAL PROVISIONS SHALL RELIEVE THE CONTRACTOR FROM HIS RESPONSIBILITIES TOWARD THE SAFETY AND CONVENIENCE OF THE GENERAL PUBLIC AND THE RESIDENTS ALONG THE PROPOSED CONSTRUCTION AREA

ROAD CLOSURE

(1) NO LESS THAN SEVEN (7) DAYS PRIOR TO THE CLOSURE OF THE ROAD, THE CONTRACTOR SHALL NOTIFY THE FOLLOWING INDIVIDUALS OR AGENCIES COMPLETELY DESCRIBING THE AFFECTED ROADS AND THE APPROXIMATE DURATION OF THE CONSTRUCTION: THESE PARTIES INCLUDE, BUT ARE NOT LIMITED TO: (1) LOCAL LAW ENFORCEMENT OFFICE, (2) LOCAL FIRE DEPARTMENT, (3) AMBULANCE SERVICE, (4) LOCAL SCHOOL SUPERINTENDENT, (5) UNITED STATES POSTAL SERVICE, AND (6) LOCAL ROAD SUPERINTENDENT.

RIGHT - OF - WAY (see sht. no. 3)

PAVEMENT MARKINGS

FINAL PAVEMENT MARKING IF 4" SPRAY THERMOPLASTIC (60 mil) IS USED

(4) PERMANENT PAVEMENT LINE MARKINGS SHALL BE 4" SPRAY THERMOPLASTIC (60 mil) INSTALLED TO PERMANENT STANDARDS AT THE END OF EACH DAY'S WORK. SHORT UNMARKED SECTIONS SHALL NOT BE ALLOWED. PAVEMENT MARKINGS WILL BE MEASURED AND PAID FOR UNDER ITEM NO. 716-13.01, SPRAY THERMO PVMT MRKNG (60 mil) (4IN LINE), L.M. THE CONTRACTOR SHALL HAVE THE OPTION OF USING REFLECTORIZED PAINT INSTALLED TO PERMANENT STANDARDS AT THE END OF EACH DAY'S WORK AND THEN INSTALLING THE PERMANENT MARKINGS AFTER THE PAVING OPERATION IS COMPLETED. THE TEMPORARY MARKINGS FOR THE FINAL SURFACE WILL NOT BE MEASURED AND PAID FOR DIRECTLY, BUT THE COSTS ARE TO BE INCLUDED IN THE PRICE BID FOR THE PERMANENT MARKINGS.

DETOURS, LANE SHIFTS AND MEDIAN CROSS-OVERS

(5) THE PAVEMENT MARKING ON THE DETOUR FOR CENTERLINE AND EDGELINES WILL BE INSTALLED AND MAINTAINED TO THE SAME STANDARDS AS FOR PERMANENT MARKINGS ON THE MAIN ROADWAY. THESE MARKINGS SHALL BE IN PLACE PRIOR TO ALLOWING TRAFFIC ONTO THE PAVEMENT. THESE PAVEMENT MARKINGS WILL BE MEASURED AND PAID FOR UNDER ITEM NO.716-13.01. LIN. MI.

PAVEMENT

PAVING

-) THE CONTRACTOR SHALL BE REQUIRED TO PAVE IN THE DIRECTION OF TRAFFIC.
- (2) THE CONTRACTOR SHALL ATTACH A DEVICE TO THE SCREED OF THE PAVER SUCH THAT MATERIAL IS CONFINED AT THE END GATE AND EXTRUDES THE ASPHALT MATERIAL IN SUCH A WAY THAT RESULTS IN A CONSOLIDATED WEDGE-SHAPE PAVEMENT EDGE OF APPROXIMATELY 25 TO 30 DEGREES AS IT LEAVES THE PAVER (MEASURED FROM A LINE PARALLEL TO THE PAVEMENT SURFACE.) THE DEVICE SHALL MEET THE REQUIREMENTS THAT ARE CURRENTLY SET FORTH IN SPECIAL PROVISION 407SE.

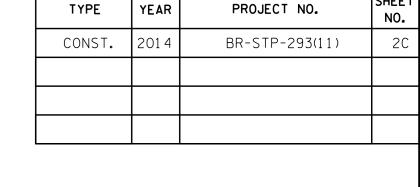
SIGNING

- (1) AFTER THE SIGN LOCATIONS HAVE BEEN STAKED, BUT PRIOR TO ORDERING ANY MATERIAL FOR THE SUPPORTS, THERE SHALL BE A FIELD INSPECTION AND APPROVAL BY THE REGIONAL CONSTRUCTION OFFICE.
- (2) ALL SIGNS MARKED "TO BE REMOVED" ARE TO BE REMOVED BY THE CONTRACTOR AND PAID FOR UNDER ITEM 713-15 AND BECOME THE PROPERTY OF THE CONTRACTOR.
- (3) THE LENGTHS OF ALL SIGN SUPPORTS SHOWN ON THE SIGN SCHEDULE ARE APPROXIMATE AND ARE FOR ESTIMATING PURPOSES ONLY. THE CONTRACTOR SHALL VERIFY ALL SUPPORT LENGTHS AT THE SITE PRIOR TO FRECTION
- (4) THE LETTERS, DIGITS, ARROWS, BORDERS, AND ALPHABET ACCESSORIES ON ALL FLAT SHEET SIGNS SHALL BE APPLIED BY SILK SCREENING PROCESS.


CONSTRUCTION WORK ZONE & TRAFFIC CONTROL

- (1) ADVANCED WARNING SIGNS SHALL NOT BE DISPLAYED MORE THAN FORTY-EIGHT (48) HOURS BEFORE PHYSICAL CONSTRUCTION BEGINS. SIGNS MAY BE ERECTED UP TO ONE WEEK BEFORE NEEDED, IF THE SIGN FACE IS FULLY COVERED.
- 2) IF THE CONTRACTOR MOVES OFF THE PROJECT, HE SHALL COVER OR REMOVE ALL UNNEEDED SIGNS AS DIRECTED BY THE ENGINEER. COSTS OF REMOVAL, COVERING, AND REINSTALLING SIGNS SHALL NOT BE MEASURED AND PAID FOR SEPARATELY, BUT ALL COSTS SHALL BE INCLUDED IN THE ORIGINAL UNIT PRICE BID FOR ITEM NO 712-06, SIGNS (CONSTRUCTION) PER SQUARE FOOT.
- (3) A LONG TERM BUT SPORADIC USE WARNING SIGN, SUCH AS A FLAGGER SIGN, MAY REMAIN IN PLACE WHEN NOT REQUIRED PROVIDED THE SIGN FACE IS FULLY COVERED.

- 4) TRAFFIC CONTROL DEVICES SHALL NOT BE DISPLAYED OR ERECTED UNLESS RELATED CONDITIONS ARE PRESENT NECESSITATING WARNING.
- USE OF BARRICADES, PORTABLE BARRIER RAILS, VERTICAL PANELS, AND DRUMS SHALL BE LIMITED TO THE IMMEDIATE AREAS OF CONSTRUCTION WHERE A HAZARD IS PRESENT. THESE DEVICES SHALL NOT BE STORED ALONG THE ROADWAY WITHIN THIRTY (30) FEET OF THE EDGE OF THE TRAVELED WAY BEFORE OR AFTER USE UNLESS PROTECTED BY GUARDRAIL, BRIDGE RAIL, AND/OR BARRIERS INSTALLED FOR OTHER PURPOSES FOR ROADWAYS WITH CURRENT ADT'S LESS THAN 1500 AND DESIGN SPEED OF LESS THAN 60 MPH. THIS DISTANCE SHALL INCREASE TO FORTY-FIVE (45) FEET FOR ROADWAYS WITH CURRENT ADT'S OF 1500 OR GREATER AND DESIGN SPEED OF 60 MPH OR GREATER OR ON THE OUTSIDE OF A HORIZONTAL CURVE. THESE DEVICES SHALL BE REMOVED FROM THE CONSTRUCTION WORK ZONE WHEN THE ENGINEER DETERMINES THEY ARE NO LONGER NEEDED. WHERE THERE IS INSUFFICIENT RIGHT-OF-WAY TO PROVIDE FOR THIS REQUIRED SETBACK. THE CONTRACTOR SHALL DETERMINE THE ALTERNATE LOCATIONS AND REQUEST THE ENGINEER'S APPROVAL TO USE THEM.
- THE CONTRACTOR SHALL NOT BE PERMITTED TO PARK ANY VEHICLES OR CONSTRUCTION EQUIPMENT DURING PERIODS OF INACTIVITY, WITHIN THIRTY (30) FEET OF THE EDGE OF PAVEMENT WHEN THE LANE IS OPEN TO TRAFFIC UNLESS PROTECTED BY GUARDRAIL, BRIDGE RAIL, AND/OR BARRIERS INSTALLED FOR OTHER PURPOSES FOR ROADWAYS WITH CURRENT ADT'S LESS THAN 1500 AND DESIGN SPEED OF LESS THAN 60 MPH. THIS DISTANCE SHALL BE INCREASED TO FORTY-FIVE (45) FEET FOR ROADWAYS WITH CURRENT ADT'S OF 1500 OR GREATER AND DESIGN SPEED OF 60 MPH OR GREATER OR ON THE OUTSIDE OF A HORIZONTAL CURVE. PRIVATELY OWNED VEHICLES SHALL NOT BE ALLOWED TO PARK WITHIN THIRTY (30) FEET OF A OPEN TRAFFIC LANE AT ANY TIME UNLESS PROTECTED AS DESCRIBED ABOVE FOR ROADWAYS WITH CURRENT ADT'S LESS THAN 1500 AND DESIGN SPEED OF LESS THAN 60 MPH. THIS DISTANCE SHALL BE INCREASED TO FORTY-FIVE (45) FEET FOR ROADWAYS WITH CURRENT ADT'S OF 1500 OR GREATER AND DESIGN SPEED OF 60 MPH OR GREATER OR ON THE OUTSIDE OF A HORIZONTAL CURVE.. WHERE THERE IS INSUFFICIENT RIGHT-OF-WAY TO PROVIDE FOR THIS REQUIRED SETBACK, THE CONTRACTOR SHALL DETERMINE THE ALTERNATE LOCATIONS AND REQUEST THE ENGINEER'S APPROVAL TO USE THEM.
- 7) ALL DETOUR AND CONSTRUCTION SIGNING SHALL BE IN STRICT ACCORDANCE WITH THE MANUAL ON UNIFORM TRAFFIC CONTROL DEVICES.
- (8) ALL DETOURS SHALL BE PAVED, STRIPED, SIGNED AND THE VERTICAL PANELS ARE TO BE IN PLACE BEFORE IT IS OPENED TO TRAFFIC.







STATE OF TENNESSEE

DEPARTMENT OF TRANSPORTATION

GENERAL NOTES

GENERAL NOTES (CONT'D.)

EROSION PREVENTION AND SEDIMENT CONTROL DISTURBED AREA

- 1) AREAS TO BE UNDISTURBED SHALL BE CLEARLY MARKED IN THE FIELD BEFORE CONSTRUCTION ACTIVITIES BEGIN.
- (2) PRE-CONSTRUCTION VEGETATIVE GROUND COVER SHALL NOT BE DESTROYED, REMOVED OR DISTURBED (I.E. CLEARING AND GRUBBING INITIATED) MORE THAN 15 CALENDAR DAYS PRIOR TO GRADING OR EARTH MOVING ACTIVITIES UNLESS THE AREA IS MULCHED, SEEDED WITH MULCH, OR OTHER TEMPORARY COVER IS INSTALLED.
- (3) CLEARING, GRUBBING, AND OTHER DISTURBANCE TO RIPARIAN VEGETATION SHALL BE LIMITED TO THE MINIMUM NECESSARY FOR SLOPE CONSTRUCTION AND EQUIPMENT OPERATIONS. EXISTING VEGETATION SHOULD BE PRESERVED TO THE MAXIMUM EXTENT POSSIBLE. UNNECESSARY VEGETATION REMOVAL IS PROHIBITED.
- (4) ALL DISTURBED AREAS SHALL BE PROPERLY STABILIZED AS SOON AS PRACTICABLE. PRIORITY SHALL BE GIVEN TO FINISHING OPERATIONS AND PERMANENT EPSC MEASURES OVER TEMPORARY EPSC MEASURES ON ALL PROJECTS.
- (5) CONSTRUCTION SHALL BE SEQUENCED AND STAGED TO MINIMIZE THE EXPOSURE TIME OF GRADED OR DENUDED SOIL AREAS, PRESERVE TOPSOIL, AND MINIMIZE SOIL COMPACTION.

SEDIMENT CONTROL

- (6) EPSC MEASURES SHALL BE INSTALLED AND FUNCTIONAL PRIOR TO ANY EARTH MOVING OPERATIONS, AND SHALL BE MAINTAINED THROUGHOUT THE CONSTRUCTION PERIOD.
- THE CONTRACTOR SHALL ESTABLISH AND MAINTAIN A PROACTIVE METHOD TO PREVENT THE OFF-SITE MIGRATION OR DEPOSIT OF SEDIMENT ON ROADWAYS USED BY THE GENERAL PUBLIC. IF SEDIMENT ESCAPES THE CONSTRUCTION SITE, OFF-SITE ACCUMULATIONS OF SEDIMENT THAT HAVE NOT REACHED A STREAM MUST BE REMOVED AT A FREQUENCY SUFFICIENT TO MINIMIZE OFF-SITE IMPACTS (E.G., FUGITIVE SEDIMENT THAT HAS ESCAPED THE CONSTRUCTION SITE AND HAS COLLECTED IN A STREET MUST BE REMOVED SO THAT IT IS NOT SUBSEQUENTLY WASHED INTO STORM SEWERS AND STREAMS BY THE NEXT RAIN AND/OR SO THAT IT DOES NOT POSE A SAFETY HAZARD TO USERS OF PUBLIC STREETS). ARRANGEMENTS CONCERNING REMOVAL OF SEDIMENT ON ADJOINING PROPERTY MUST BE SETTLED WITH THE ADJOINING PROPERTY OWNER BEFORE REMOVAL OF SEDIMENT.
- WATER PUMPED FROM WORK AREAS AND EXCAVATION MUST BE HELD IN SETTLING BASINS OR TREATED BY FILTRATION OR CHEMICAL TREATMENT PRIOR TO ITS DISCHARGE INTO SURFACE WATERS. ALL PHYSICAL AND/OR CHEMICAL TREATMENT WILL BE APPLIED IN ACCORDANCE WITH MANUFACTURER'S GUIDELINES AND FULLY DESCRIBED IN THE EPSC PLANS. WATER MUST BE HELD IN SETTLING BASINS UNTIL AT LEAST AS CLEAR AS THE RECEIVING WATERS. SETTLING BASINS SHALL NOT BE LOCATED CLOSER THAN 20 FEET FROM THE TOP BANK OF A STREAM SETTLING BASINS AND SEDIMENT TRAPS SHALL BE PROPERLY DESIGNED ACCORDING TO THE SIZE OF THE DRAINAGE AREAS OR VOLUME OF WATER TO BE TREATED. TREATED WATER MUST BE DISCHARGED THROUGH A PIPE OR WELL- VEGETATED OR LINED CHANNEL, SO THAT THE DISCHARGE DOES NOT CAUSE EROSION OR SEDIMENT TRANSPORT. DISCHARGES FROM BASINS AND IMPOUNDMENTS SHALL UTILIZE OUTLET STRUCTURES THAT ONLY WITHDRAW WATER FROM NEAR THE SURFACE OF THE BASIN OR IMPOUNDMENT. DISCHARGES MUST NOT CAUSE AN OBJECTIONABLE COLOR CONTRAST WITH THE RECEIVING STREAM.
- (9) CHECK DAMS SHALL BE USED WHERE RUNOFF IS CONCENTRATED. CLEAN ROCK, BRUSH, GABION, OR SANDBAG CHECK DAMS SHALL BE PROPERLY CONSTRUCTED TO REDUCE VELOCITY AND CONTROL EROSION.
- (10) FOR AN OUTFALL IN A DRAINAGE AREA OF 10 ACRES OR MORE, A TEMPORARY (OR PERMANENT) SEDIMENT BASIN OR EQUIVALENT CONTROL MEASURES THAT PROVIDES STORAGE FOR A CALCULATED VOLUME OF RUNOFF FROM A MINIMUM 2-YEAR/ 24-HOUR STORM EVENT, SHALL BE PROVIDED UNTIL FINAL STABILIZATION OF THE SITE. THE ENVIRONMENTAL AND ROADWAY DESIGN DIVISIONS MAY BE CONTACTED TO REVIEW AND CONCUR WITH ANY REVISION OF THE SWPPP BEFORE DISTURBANCE OF THE OUTFALL PROCEEDS.
- (11) IF PERMANENT OR TEMPORARY VEGETATION IS TO BE USED AS AN EPSC MEASURE, THEN THE TIMING OF PLANTING OF VEGETATION SHALL BE SHOWN IN THE SWPPP. DELAYING PLANTING OF COVER VEGETATION UNTIL WINTER MONTHS OR DRY MONTHS SHOULD BE AVOIDED. IF POSSIBLE.

- (12) OFFSITE VEHICLE TRACKING OF SEDIMENTS AND THE GENERATION OF DUST SHALL BE MINIMIZED. A STABILIZED CONSTRUCTION ACCESS (A POINT OF ENTRANCE/EXIT TO THE CONSTRUCTION PROJECT) SHALL BE PROVIDED, AS NEEDED, TO REDUCE THE TRACKING OF MUD AND DIRT ONTO PUBLIC ROADS BY CONSTRUCTION VEHICLES.
- (13) TEMPORARY EPSC MEASURES MAY BE REMOVED AT THE BEGINNING OF THE WORKDAY, BUT MUST BE REPLACED AT THE END OF THE WORKDAY.

STREAM/WETLAND

- (14) SOIL MATERIALS MUST BE PREVENTED FROM ENTERING WATERS OF THE STATE/U.S. EPSC MEASURES TO PROTECT WATER QUALITY MUST BE MAINTAINED THROUGHOUT THE CONSTRUCTION PERIOD. APPROPRIATE EPSC MEASURES MUST BE INSTALLED ALONG THE BASE OF ALL FILLS AND CUTS, ON THE DOWNHILL SIDE OF STOCKPILED SOIL, AND ALONG STREAM BANKS IN CLEARED AREAS TO PREVENT SEDIMENT MIGRATION INTO STREAMS IN ACCORDANCE WITH TDOT STANDARDS. THEY MUST BE INSTALLED ON THE CONTOUR, ENTRENCHED AND STAKED, AND EXTEND THE WIDTH OF THE AREA TO BE CLEARED.
- (15) NEW CHANNEL CONSTRUCTION SHALL BE COMPLETED IN THE DRY AND STABILIZED FOR AT LEAST 72 HOURS PRIOR TO DIVERTING WATER FROM THE EXISTING AND/OR TEMPORARY CHANNEL.
- (16) INSTREAM EPSC DEVICES REQUIRE THE ENVIRONMENTAL DIVISION'S PERMITS SECTION REVIEW AND MUST BE PROCESSED BY THE PERMITS SECTION TO OBTAIN TDEC, USACE, AND TVA PERMITS.
- (17) THE OPERATION OF EQUIPMENT IN WATERS OF THE STATE/U.S., INCLUDING WETLANDS, SHALL BE ONLY AS SHOWN ON THE PROJECT PLANS AND/OR AS SO SPECIFIED IN THE ARAP/401, SECTION 404 PERMIT(S) AND/OR TVA26(A), IF APPLICABLE. ANY ADDITIONAL PERMITS REQUIRED BY THE CONTRACTOR'S METHOD OF OPERATION SHALL BE THE RESPONSIBILITY OF THE CONTRACTOR TO OBTAIN, AFTER RECEIVING THE APPROVAL OF TDOT ENVIRONMENTAL DIVISION.
- 18) THE WIDTH OF THE FILL ASSOCIATED WITH TEMPORARY CROSSINGS SHALL BE LIMITED TO THE MINIMUM NECESSARY FOR THE ACTUAL CROSSING.
- (19) STREAM BEDS SHALL NOT BE USED AS TRANSPORTATION ROUTES FOR CONSTRUCTION EQUIPMENT. TEMPORARY CROSSINGS MUST BE LIMITED TO ONE POINT PER STREAM AND EPSC MEASURES MUST BE USED WHERE THE STREAM BANKS ARE DISTURBED. WHERE THE STREAMBED IS NOT COMPOSED OF BEDROCK. A PAD OF CLEAN ROCK MUST BE USED AT THE CROSSING POINT AND CULVERTED TO PREVENT THE IMPOUNDMENT OF WATER FLOW. CLEAN ROCK IS ROCK OF VARIOUS TYPE AND SIZE DEPENDING UPON APPLICATION, WHICH CONTAINS NO FINES, SOILS, OR OTHER WASTES OR CONTAMINANTS. OTHER MATERIALS USED FOR ALL TEMPORARY FILLS MUST BE COMPLETELY REMOVED IN THEIR ENTIRETY AFTER THE WORK IS COMPLETED AND THE AFFECTED AREAS RETURNED TO THEIR PREEXISTING ELEVATION. ALL TEMPORARY CROSSINGS MUST BE CONSTRUCTED IN ACCORDANCE WITH STD. DWG. EC-STR-25 UNLESS SPECIFICALLY ADDRESSED IN THE EPSC PLANS, ALTERNATIVELY, PLACING A TEMPORARY BRIDGE (BAILEY BRIDGE OR EQUIVALENT, TIMBERS, ETC.) FROM TOP OF BANK TO TOP OF BANK OR THE APPROPRIATE USE OF BARGES AT THE CROSSING TO AVOID DISTURBANCE OF THE STREAMBED IS AN ACCEPTABLE OPTION.
- 20) HEAVY EQUIPMENT WORKING IN WETLANDS MUST BE PLACED ON MATS, OR OTHER MEASURES MUST BE TAKEN TO MINIMIZE SOIL DISTURBANCE UNLESS SPECIFICALLY ADDRESSED IN THE EPSC PLANS. ANY MATS AND OTHER MEASURES USED FOR HEAVY EQUIPMENT MUST BE REMOVED IN THEIR ENTIRETY AFTER THE WORK IS COMPLETED.
- (21) WETLANDS SHALL NOT BE USED AS EQUIPMENT STORAGE, STAGING, OR TRANSPORTATION AREAS, UNLESS PROVIDED FOR IN THE PLANS.

SPECIES

(22) NO ACTIVITY MAY SUBSTANTIALLY DISRUPT THE MOVEMENT OF THOSE SPECIES OF AQUATIC LIFE INDIGENOUS TO THE WATER BODY, INCLUDING THOSE SPECIES THAT NORMALLY MIGRATE THROUGH THE AREA. THE SWPPP SHALL BE MODIFIED TO INCLUDE EPSC MEASURES TO PREVENT NEGATIVE IMPACTS TO LEGALLY PROTECTED STATE OR FEDERAL FAUNA OR FLORA OR AS INDICATED IN THE ECOLOGICAL STUDIES OR ON THE PERMIT(S).

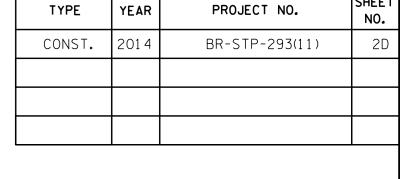
INSPECTION, MAINTENANCE, REPAIR

(23) EPSC CONTROLS WILL BE MAINTAINED IN ACCORDANCE WITH TDOT STANDARD DRAWINGS AND GOOD ENGINEERING PRACTICES.


- (24) INSPECTION, REPAIR, AND MAINTENANCE OF EPSC
 MEASURES/STRUCTURES IS TO BE PERFORMED ON A REGULAR BASIS.
 SEDIMENT SHALL BE REMOVED FROM SEDIMENT CONTROL STRUCTURES
 WHEN THE DESIGN CAPACITY HAS BEEN REDUCED BY FIFTY PERCENT
 (50%). DURING SEDIMENT REMOVAL, THE CONTRACTOR SHALL TAKE CARE
 TO ENSURE THAT STRUCTURAL COMPONENTS OF EPSC MEASURES ARE
 NOT DAMAGED AND THUS MADE INEFFECTIVE. IF DAMAGE DOES OCCUR,
 THE CONTRACTOR SHALL REPAIR THE STRUCTURES AT THE
 CONTRACTOR'S OWN EXPENSE.
- (25) SEDIMENT REMOVED FROM SEDIMENT CONTROL STRUCTURES SHALL BE PLACED AND BE TREATED IN A MANNER SO THAT THE SEDIMENT IS CONTAINED WITHIN THE PROJECT LIMITS AND DOES NOT MIGRATE INTO WATERS OF THE STATE/U.S. COST FOR THIS TREATMENT IS TO BE INCLUDED IN PRICE BID FOR ITEM NO. 209-05 SEDIMENT REMOVAL, C.Y.
- (26) THE CONTRACTOR SHALL INSTALL A RAIN GAUGE EVERY LINEAR MILE AT ALL SITES WHERE CLEARING, GRUBBING, EXCAVATION, GRADING CUTTING OR FILLING IS BEING ACTIVELY PERFORMED, OR EXPOSED SOIL HAS NOT YET BEEN PERMANENTLY STABILIZED. IF THE PROJECT LENGTH IS LESS THAN ONE LINEAR MILE, ONE RAIN GAUGE SHALL BE INSTALLED AT THE CENTER OF THE PROJECT OR AS INDICATED BY THE TDOT EPSC INSPECTOR. THE CONTRACTOR SHALL ENSURE THAT EACH GAUGE IS MAINTAINED IN GOOD WORKING CONDITION. TDOT AND/OR THE CONTRACTOR SHALL RECORD DAILY PRECIPITATION AND FORECASTED PERCENTAGE OF PRECIPITATION IN DETAILED RECORDS OF RAINFALL EVENTS INCLUDING DATES, AMOUNTS OF RAINFALL PER GAUGE, THE ESTIMATED DURATION (OR STARTING AND ENDING TIMES), AND FORECASTED PERCENTAGE OF PRECIPITATION FOR THE PROJECT. THIS INFORMATION SHALL BE PROVIDED TO THE ENGINEER ON A MONTHLY BASIS. THE COST FOR THE RAIN GAUGES IS TO BE INCLUDED IN THE UNIT BID PRICES FOR OTHER ITEMS. RAIN GAUGES SHALL BE AS SPECIFIED IN THE APPROVED TDOT RAINFALL MONITORING PLAN.
- (27) INSPECTION OF EPSC MEASURES SHALL BE DONE AT LEAST TWICE PER CALENDAR WEEK AT LEAST 72 HOURS APART. A CALENDAR WEEK IS DEFINED AS SUNDAY THROUGH SATURDAY. QUALITY ASSURANCE/QUALITY CONTROL SITE ASSESSMENT OF EPSC SHALL BE PERFORMED PER THE TDOT ENVIRONMENTAL DIVISION'S COMPREHENSIVE INSPECTION OFFICE GUIDELINES.
- OUTFALL POINTS SHALL BE INSPECTED TO ASCERTAIN WHETHER EPSC MEASURES ARE EFFECTIVE IN PREVENTING SIGNIFICANT IMPACTS TO SURROUNDING WATERS. WHERE DISCHARGE LOCATIONS ARE INACCESSIBLE, NEARBY DOWNSTREAM LOCATIONS SHALL BE INSPECTED. LOCATIONS WHERE VEHICLES ENTER AND EXIT THE SITE SHALL BE INSPECTED FOR EVIDENCE OF OFF-SITE ROADWAY SEDIMENT TRACKING.
- UPON CONCLUSION OF THE INSPECTIONS, EPSC MEASURES FOUND TO BE INEFFECTIVE SHALL BE REPAIRED, REPLACED, OR MODIFIED BEFORE THE NEXT RAIN EVENT, IF POSSIBLE, BUT IN NO CASE MORE THAN 24 HOURS AFTER THE INSPECTION OR WHEN THE CONDITION IS IDENTIFIED. IF THE REPAIR, REPLACEMENT OR MODIFICATION IS NOT PRACTICAL WITHIN THE TIMEFRAME, WRITTEN DOCUMENTATION MUST BE PROVIDED IN THE FIELD BOOK AND AN ESTIMATED REPAIR, REPLACEMENT OR MODIFICATION SCHEDULE SHALL BE DOCUMENTED WITHIN 24 HOURS AFTER IDENTIFICATION.
- (30) THE TDOT PROJECT SUPERVISOR (OR THEIR DESIGNEE) AND THE CONTRACTOR'S SITE SUPERINTENDENT ARE RESPONSIBLE FOR INSPECTIONS. MAINTENANCE AND REPAIR ACTIVITIES ARE THE RESPONSIBILITY OF THE CONTRACTOR. THE TDOT PROJECT SUPERVISOR OR THEIR DESIGNEE WILL COMPLETE THE INSPECTION REPORTS AND DISTRIBUTE COPIES PER THE CONTRACT.

MATERIALS

(31) WASTE AND BORROW AREAS SHALL BE LOCATED IN NON-WETLAND AREAS AND ABOVE THE 100-YEAR, FEDERAL EMERGENCY MANAGEMENT AGENCY FLOODPLAIN. BORROW AND WASTE DISPOSAL AREAS SHALL NOT AFFECT ANY WATERS OF THE STATE/U.S. UNLESS THESE AREAS ARE SPECIFICALLY COVERED BY AN ARAP, 404, OR NPDES PERMIT, OBTAINED SOLELY BY THE CONTRACTOR.







STATE OF TENNESSEE

DEPARTMENT OF TRANSPORTATION

GENERAL

GENERAL NOTES (CONT'D.)

SWPPP. PERMITS. PLANS. RECORDS

- THE CONTRACTOR SHALL BE SOLELY RESPONSIBLE FOR AND OBTAIN ANY NECESSARY ENVIRONMENTAL PERMITS OR APPROVALS, INCLUDING BUT NOT LIMITED TO TDEC ARAP/401, USACE SECTION 404, TVA SECTION 26A, AND TDEC NPDES PERMITS, FROM FEDERAL, STATE AND/OR LOCAL AGENCIES REGARDING THE OPERATION OF ANY PROJECT-DEDICATED ASPHALT AND/OR CONCRETE PLANTS.
- (2) ANY DISAGREEMENT BETWEEN THE PROJECT PLANS, THE PROJECT AS CONSTRUCTED, AND THE PERMIT(S) ISSUED FOR THE PROJECT, SHALL BE BROUGHT TO THE ATTENTION OF THE TDOT PROJECT ENGINEER. THE ENVIRONMENTAL DIVISION, ROADWAY DESIGN DIVISION, AND HEADQUARTERS CONSTRUCTION OFFICE SHALL BE CONTACTED IN THESE INSTANCES AND DECIDE WHICH HAS PRECEDENCE AND WHETHER PERMIT OR PLANS REVISIONS ARE NEEDED. IN GENERAL, PERMIT CONDITIONS WILL PREVAIL.
- (3) THE FOLLOWING INFORMATION SHALL BE MAINTAINED ON OR NEAR THE SITE: DATES THAT MAJOR GRADING ACTIVITIES OCCUR, DATES WHERE CONSTRUCTION ACTIVITIES TEMPORARILY OR PERMANENTLY CEASE ON A PORTION OF THE SITE, DATES WHEN STABILIZATION MEASURES ARE INITIATED, EPSC INSPECTION RECORDS, QUALITY ASSURANCE SITE ASSESSMENT RECORDS, PRECIPITATION RECORDS, SWPPP, PROJECT ENVIRONMENTAL PERMITS, AND A COPY OF THE PROJECT EPSC INSPECTOR'S TDEC LEVEL 1 CERTIFICATION.
- (4) ALL WATER QUALITY AND STORM WATER PERMITS, INCLUDING A COPY OF THE NOC WITH NPDES PERMIT TRACKING NUMBER AND THE LOCATION OF THE SWPPP, SHALL BE POSTED NEAR THE MAIN ENTRANCE OF THE CONSTRUCTION SITE ACCESSIBLE TO THE PUBLIC. THE NAME, COMPANY NAME, EMAIL ADDRESS, TELEPHONE NUMBER AND ADDRESS OF THE PROJECT SITE OWNER, OPERATOR, OR A LOCAL CONTACT PERSON WITH A BREIF DESCRIPTION OF THE PROJECT SHALL ALSO BE POSTED. IF POSTING THIS INFORMATION NEAR A MAIN ENTRANCE IS INFEASIBLE, THE INFORMATION SHALL BE PLACED IN A PUBLICLY ACCESSIBLE LOCATION NEAR WHERE THE CONSTRUCTION IS ACTIVELY UNDERWAY AND MOVED AS NECESSARY. THIS LOCATION SHALL BE POSTED AT THE CONSTRUCTION SITE. ALL POSTINGS SHALL BE MAINTAINED IN LEGIBLE CONDITION.
- (5) IF A CHANGE IN PROJECT SCOPE OCCURS DURING CONSTRUCTION, INCLUDING VALUE ENGINEERING, THE ENVIRONMENTAL DIVISION SHALL BE CONTACTED TO DETERMINE WHETHER PERMIT REVISIONS OR MODIFICATIONS OF THE SWPPP ARE NEEDED. THE ROADWAY DESIGN DIVISION SHALL BE CONTACTED TO DETERMINE IF ANY PLAN REVISIONS ARE NEEDED.
- (6) THE SWPPP SHALL BE UPDATED BY CONSTRUCTION WHENEVER EPSC INSPECTIONS INDICATE, OR WHERE STATE OR FEDERAL OFFICIALS DETERMINE EPSC MEASURES ARE PROVING INEFFECTIVE IN ELIMINATING OR SIGNIFICANTLY MINIMIZING POLLUTANT SOURCES OR ARE OTHERWISE NOT ACHIEVING THE GENERAL OBJECTIVES OF CONTROLLING POLLUTANTS IN STORM WATER DISCHARGES ASSOCIATED WITH THE CONSTRUCTION ACTIVITY. THE ENVIRONMENTAL DIVISION SHALL BE CONTACTED WHEN MAJOR DESIGN REVISIONS ARE REQUESTED BY CONSTRUCTION. THE ENVIRONMENTAL DIVISION MAY BE CONTACTED FOR GUIDANCE ON SPECIFIC SWPPP NEEDS. A COPY OF ANY CORRESPONDENCE REGARDING THE EFFECTIVENESS OF THE SWPPP OR EPSC CONTROLS SHALL BE RETAINED IN THE SWPPP.
- (7) THE SWPPP SHALL BE UPDATED BY CONSTRUCTION WHENEVER A CHANGE IN CHEMICAL TREATMENT METHODS IS MADE INCLUDING USE OF A DIFFERENT CHEMICAL, DIFFERENT DOSAGE OR APPLICATION RATE, OR A DIFFERENT AREA OF APPLICATION.
- (8) IF A TMDL IS DEVELOPED FOR THE RECEIVING WATERS FOR A POLLUTANT OF CONCERN (SILTATION AND/OR HABITAT ALTERATION) THE SWPPP SHALL BE MODIFIED OR UPDATED.
- (9) PROJECT INSPECTORS AND SUPERVISORS (INCLUDING TDOT STAFF, CONSULTANTS AND CONTRACTOR STAFF) RESPONSIBLE FOR THE IMPLEMENTATION AND MAINTENANCE OF EPSC PLANS SHALL SUCCESSFULLY COMPLETE THE TDEC "LEVEL 1 FUNDAMENTALS OF EROSION PREVENTION AND SEDIMENT CONTROL FOR CONSTRUCTION SITES" COURSE AND ANY REFRESHER COURSES AS REQUIRED TO MAINTAIN CERTIFICATION. A COPY OF CERTIFICATION RECORDS FOR THE COURSES SHALL BE KEPT ON SITE AND AVAILABLE UPON REQUEST.

LITTER, DEBRIS, WASTE, PETROLEUM

(10) THE CONTRACTOR SHALL ESTABLISH AND MAINTAIN A PROACTIVE METHOD TO PREVENT LITTER, CONSTRUCTION DEBRIS, AND CONSTRUCTION WASTES FROM ENTERING WATERS OF THE STATE/U.S. THESE MATERIALS

- WILL BE PICKED UP AND REMOVED FROM STORMWATER EXPOSURE PRIOR TO ANTICIPATED STORM EVENTS. AFTER USE, MATERIALS USED FOR EPSC WILL BE REMOVED FROM THE SITE.
- (11) THE CONTRACTOR SHALL TAKE APPROPRIATE STEPS TO ENSURE THAT PETROLEUM PRODUCTS OR OTHER CHEMICAL POLLUTANTS ARE PREVENTED FROM ENTERING WATERS OF THE STATE/U.S. ALL EQUIPMENT REFUELING, SERVICING, AND STAGING AREAS SHALL COMPLY WITH ALL LOCAL, STATE, AND FEDERAL LAWS, RULES, REGULATIONS, AND ORDINANCES, INCLUDING THOSE OF THE NATIONAL FIRE PROTECTION ASSOCIATION (NFPA). APPROPRIATE CONTAINMENT MEASURES FOR THESE AREAS SHALL BE USED. ALL SPILLS MUST BE REPORTED TO THE APPROPRIATE AGENCY, AND MEASURES SHALL BE TAKEN IMMEDIATELY TO PREVENT THE POLLUTION OF WATERS OF THE STATE/U.S., INCLUDING GROUNDWATER, SHOULD A SPILL OCCUR.

SPECIAL NOTES

GRADING

- (1) THE GRADING TABULATIONS AND RESULTING EARTHWORK ASSOCIATED BID QUANTITIES WERE PREPARED UTILIZING AVAILABLE GEOTECHNICAL INFORMATION AND/OR REPORTS PREPARED FOR THIS PROJECT. THIS INFORMATION IS PROVIDED FOR GENERAL INFORMATION AND ESTIMATION GUIDANCE ONLY.
- (2) BORING DEPICTIONS SHOWN ON THE FOUNDATION DATA SHEETS, SOILS SHEETS, PLANS, AND CROSS-SECTIONS INDICATE SOIL AND ROCK CONDITIONS AT THE SPECIFIC BORING LOCATIONS. ANY SOIL PROFILE AND/OR ROCK LINE IS INTERPRETIVE BASED ON THE JUDGMENT OF THE GEOTECHNICAL ENGINEER/GEOLOGIST. THE TRANSITION BETWEEN BORINGS AND LAYERS MAY VARY SIGNIFICANTLY DEPENDING ON THE GEOLOGIC FORMATIONS ENCOUNTERED.
- (3) TO ASSIST IN BID PREPARATION FOR EARTHWORK AND FOUNDATION CONSTRUCTION, DETAIL ROCK AND SOIL DESCRIPTION AND ON SOME PROJECTS, ROCK CORE SAMPLES ARE AVAILABLE FOR INSPECTION AT THE MATERIALS AND TESTS HEADQUARTERS AT 6601 CENTENNIAL BOULEVARD, NASHVILLE, TN OR AT THE TDOT REGION 1 BUILDING IN KNOXVILLE, TN.
- (4) THE CONTRACTOR SHALL UTILIZE ALL INFORMATION PROVIDED IN THE PLANS, CROSS-SECTIONS AND CONTRACT DOCUMENTS INCLUDING ANY SPECIAL PROVISIONS AS WELL AS UTILIZING HIS PAST EXPERIENCE WITH PROJECTS OF SIMILAR NATURE, SCOPE AND LOCATION IN PREPARATION OF HIS BID FOR EARTHWORK ITEMS. IT IS THE CONTRACTOR'S RESPONSIBILITY TO DETERMINE AND PROVIDE EQUIPMENT AND MEANS NECESSARY TO CONDUCT THE EXCAVATION ACTIVITIES IN ACCORDANCE WITH PLANS AND SPECIFICATIONS.
- EARTHWORK IS PAID FOR UNDER ITEM 203-01, ROAD AND DRAINAGE EXCAVATION (UNCLASSIFIED). NO ADDITIONAL PAYMENT WILL BE MADE FOR EARTHWORK QUANTITIES BASED SOLELY ON A CLAIM THAT THE QUANTITIES SHOWN IN THE GRADING TABULATION OR ELSEWHERE IN THE PLANS ARE INACCURATE WITH RESPECT TO THE TYPE OF MATERIALS ENCOUNTERED DURING CONSTRUCTION EXCEPT AS PROVIDED FOR BY SECTION 104.02 IN THE CURRENT EDITION OF THE STANDARD SPECIFICATIONS FOR ROAD AND BRIDGE CONSTRUCTION OR AS AMENDED IN SUPPLEMENTAL SPECIFICATIONS.

EROSION PREVENTION AND SEDIMENT CONTROL

NPDES

(1) REFER TO THE EROSION PREVENTION AND SEDIMENT CONTROL PLAN, SHEET 9, FOR NOTES REGARDING SEASONAL WORK LIMITATION OR LIMITATION ON THE TOTAL AREA OF EXPOSED SOIL.

ENVIRONMENTAL

ECOLOGY

- (1) STAFF FROM THE TDOT ENVIRONMENTAL DIVISION OR A DESIGNEE WILL ADVISE THE CONTRACTOR DURING THE PRE-CONSTRUCTION MEETING CONCERNING WHEN ENVIRONMENTAL DIVISION PERSONNEL OR DESIGNATED CONSULTANT WILL NEED TO BE ON-SITE FOR WORK BEING DONE WHICH COULD AFFECT THE STREAM OR SPECIES.
- (2) STAFF FROM THE TDOT ENVIRONMENTAL DIVISION OR A DESIGNEE WILL ATTEND THE PRE-CONSTRUCTION MEETING FOR ALL PROJECTS WHICH HAVE THREATENED OR ENDANGERED SPECIES OR CRITICAL HABITAT PROXIMAL TO SCHEDULED BRIDGE WORK. THIS WILL PROVIDE THE OPPORTUNITY TO ENSURE THAT PERSONNEL INCLUDING THE


CONTRACTOR'S PERSONNEL AND SUBCONTRACTORS ARE MADE AWARE OF THE NECESSARY PRECAUTIONS WHICH MUST BE FOLLOWED.

(3) ALL BRIDGE PROJECTS WITH THREATENED OR ENDANGERED SPECIES OR CRITICAL HABITAT IDENTIFIED MUST HAVE MEASURES IN PLACE TO CONTAIN CONCRETE DUST, CEMENT DUST AND ALL OTHER MATERIALS. THESE MATERIALS ARE NOT ALLOWED TO ENTER THE STREAM.

TYPE YEAR PROJECT NO. SHEET NO.

CONST. 2014 BR-STP-293(11) 2E





STATE OF TENNESSEE

DEPARTMENT OF TRANSPORTATION

GENERAL NOTES

AND

SPECIAL NOTES

	PROPOSED GUARDRAIL									
						GUARDI	RAIL	TERMINAL	ANCHORS	
SHEET		SIDE STATION OCATION		METAL BEAM	SINGLE					
	LOCATION					GUARD FENCE	TYPE 2	TYPE 38		REMARKS
NO.						705-01.04	705-02.02	705-04.07		
		LT	RT	FROM	ТО	(L.F.)	(L.F.)	(EACH)		
4B	SR-293	Х		38+05	40+49	75	68.75	2		attach to deck
4B	SR-293		Х	38+05	40+49	75	68.75	2		attach to deck
										_
TOTA	LS					150	137.5	4	0	

			SIDE DRA	IN TABU	LATI	NC			
STATION	LOCATION		DESCRIPTION	SURFACE WIDTH	CM OR P	CP CLA P 16 GA VC OR HEIGHT	A. OR HI SRTRP	DPE (L.F.)	REMARKS
	LT	RT		(L.F.)	18"				
41+37.16	Х		PVT. DRIVE	16	20				
42+70.75		Х	PVT. DRIVE	24	26				
42+82.24	Х		PVT. DRIVE	16	20				
TOTALS	-			•	66	0	0		

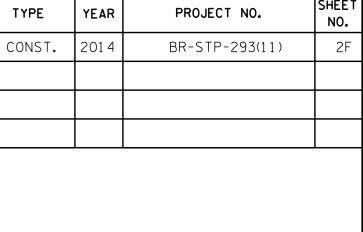
SIDE DRAIN TABULATION												
LOCATION			DESCRIPTION	RCP CLASS III OR SURFACE CMP 16 GA. OR HDPE WIDTH OR PVC OR SRTRP (L.F.) FILL HEIGHT < OR = 10 FT.				OPE (L.F.)	REMARKS			
	LT	RT		(L.F.)	18"							
41+37.16	Х		PVT. DRIVE	16	20							
42+70.75		Х	PVT. DRIVE	24	26							
42+82.24	Х		PVT. DRIVE	16	20							
TOTALS					66	0	0					

ESTIMATED GRADING QUANTITIES									
ROAD & DRAINAGE EXC. (UNCL.) BORROW EXCAVATION CHANNEL EXCESS EXC.									
STATION TO STATION			709-05.06	EXC.	WASTE	EMB.			
	C.Y.	UNCL C.Y.	S. ROCK - C.Y.	C.Y.	C.Y.	C.Y.			
SR-293	445	766	983			1083			
PVT. DRIVES	100					57			
TOTALS	545	766	983	0	0	1140			


PAVEMENT QUANTITIES										
	PAY ITEMS									
LOCATION	303-01		307-01.08	402-01	402-02	403-01	411-01.10	701-02		
	(TON)		(TON)	(TON)	(TON)	(TON)	(TON)	CONC. DRIVEWAY		
								(S.F.)		
SR-293	1602.0		161.0	3.2	12.8	0.4	142.0			
SPECK RD.						2.1	467.0			
PVT. DR.							10.0	1611.0		
TOTALS	1602.0	0.0	161.0	3.2	12.8	2.6	619.0	1611.0		

	BOX BRIDGE TABULATION														
									BOX BRIDGE						
						DRAINAGE	ВС	BOX WINGWALLS						BACKFILLING	FOUNDATION
STATION	LOCATION	SPAN	HEIGHT	LENGTH	SKEW	AREA	CLASS "A"	REINF.	CLASS "A"		STEEL BAR	1	DRAWING NO.	ITEM 303-01.01	FILL
							CONC.	STEEL	CONC.		REINF.			DWG. STD-10-1	MATERIAL
						Sq. Mi.	CU. YD.	LBS.	CU. YD.		LBS.			TONS	CU. YD.
39+20	SR-293	3@14'	9'	51.42'	90^	2.02	247	48,438	27.3		3342		STD-17-100	720	84
TOTALS							247	48438	27.3	0	3342	0		720	84

R.O.W. MARKERS									
SHEET QUANTITIES									
NO.	"A"	"B"	"C"	TOTALS					
4	9			9					
5	6			6					
				0					
TOTALS	15	0	0	15					







STATE OF TENNESSEE DEPARTMENT OF TRANSPORTATION

TABULATED QUANTITIES

				R.O.W.	ACQUISI	TION TA	BLE							_		
TRACT NO.	PROPERTY OWNERS		COUNTY RECORDS			TOTAL AREA ACRES			AREA TO BE ACQUIRED ACRES			AREA REMAINING ACRES		EASEMENT (SQUARE FEET)		
		TAX	PARCEL		OCUMENT RENCE	LEFT	RIGHT	TOTAL	LEFT	RIGHT	TOTAL	LEFT	RIGHT	PERM.	SLOPE	CONST.
		MAP NO.	NO.	BK.	PAGE									DRAINAGE		
1	JOHNNY PENDEGRASS AND WIFE JUDY	97	32.01	246	44		7.600	7.600					7.600			
2	BOBBY A. YORK AND WIFE DONNA L.	97	30.07	99	355	0.960		0.960				0.960				
3	GREGORY R. WHITED AND WIFE DINNA S.	97	30.14	50	796	0.570		0.570				0.570				
4	THOMAS B. SOMMERS	97	30.11	104	699	0.570		0.570	1			0.570				
5	GEORGE RAMSEY JR.	97	32.04	67	606		1.000	1.000					1.000			
6	LESTER G. MCBRIDE AND CARLENE MCBRIDE	97	30	293	426	0.570		0.570				0.570				
7	GLENN'S BUILDERS LLC.	97	34.06	306	137	0.500		0.500	1			0.500				
8	BIBBY D. JONES AND WIFE BRENDA F.	97	29.03	305	313	0.460		0.460	1			0.460				
9	MARK WILSON	97	29.16	314	526	0.500		0.500				0.500				
10	GEORGENA S. SMITH	97	29.05	101	614	0.460		0.460	1			0.460				
11	GEORGE T. RAMSEY AND WIFE ANN	97	31	251	167		2.500	2.500	1	3821 S.F.	3821 S.F.		2.412			
12	JAMES CRAVENS AND WIFE CASSANDRA	97	29.17	58	598	0.590		0.590	2337 S.F.		2337 S.F.	0.536				
13	ANDREW K. MILLER AND WIFE CYNTHIA M.	97	29.15	18	509	0.470		0.470				0.470				
14	DERRICK W. KING AND PATRICIA G.	97	29.11	286	568	0.470		0.470	1			0.470				
15	DERRICK W. KING AND PATRICIA G.	97	29.07	285	216	0.470		0.470				0.470				
16	TIM PENDERGRASS AND WIFE ELIZABETH	96	68	306	339		31.060	31.060	1	1574 S.F.	1574 S.F.		31.024	1		661
17	GLENN'S BUILDERS LLC.	97	34.02	15	74	8.130		8.130	0.123		0.123	8.007				
18	ALVIN E. WALKER AND CHAD WALKER	97	34.05	26	374		6.190	6.190	1	0.246	0.246		5.944			2210
19	JOHNNY PENDEGRASS AND OTHERS	97	34	268	505		19.400	19.400					19.400			
20	ALVIN E. WALKER AND CHAD WALKER	97	34.05	26	374		0.594	0.594					0.594			
21	GAYRON FRANKLIN AND WIFE MARLA KAY	97	34.09	96	178	5.020		5.020				5.020				
22	THOMAS RAY AND WIFE PATSY	97	34.08	268	589		5.380	5.380	1				5.380			
23	LARRY WILEY	97	34.13	23	458		1.000	1.000	1				1.000			
24	FIRST BAPTIST CHURCH RICKMAN	97	27.01	131	248	8.680		8.680	1			8.680				
25	GLENN'S BUILDERS LLC.	97	34.38			0.550		0.550	1			0.550		†		
26	GLENN'S BUILDERS LLC.	97	34.39			0.540		0.540	1078 S.F.		1078 S.F.	0.515				
27	GLENN'S BUILDERS LLC.	97	34.40			0.830		0.830	0.172	1	0.172	0.658	1	1		

CONSTRUCTION EASEMENT USED FOR EROSION CONTROL,

RIGHT - OF - WAY

- IT IS INTENDED THAT ALL BUILDINGS AND/OR PORTIONS OF BUILDINGS THAT ARE WITHIN THE PROPOSED RIGHT-OF-WAY AND/OR EASEMENT LINES FOR THE PROJECT BE REMOVED THERE FROM IN THE PROCESS OF RIGHT-OF-WAY ACQUISITION. IF ANY SUCH BUILDINGS OR IMPROVEMENTS ARE NOT REMOVED IN THE COURSE OF RIGHT-OF-WAY ACQUISITION, THE CIVIL ENGINEERING MANAGER 2, DESIGN DIVISION IS TO BE NOTIFIED IN SUFFICIENT TIME TO PERMIT HAVING SUCH REMOVALS DESIGNATED AS A PART OF THE CONSTRUCTION CONTRACT.
- ALL RAMPS MUST CONFORM TO THE DEPARTMENT'S "POLICY ON FINANCING CONSTRUCTION OF PUBLIC ROAD INTERSECTIONS AND DRIVEWAYS ON HIGHWAY RESURFACING, RECONSTRUCTION AND CONSTRUCTION PROJECTS ON NEW LOCATIONS", THE MANUAL ON RULES AND REGULATIONS FOR CONSTRUCTING DRIVEWAYS ON STATE HIGHWAY RIGHT-OF-WAY, STANDARD DRAWING RP-R-1, AND OTHER ACCEPTED DESIGN AND SAFETY STANDARDS.
- EXISTING PAVED DRIVEWAY PER TRACT REMAINDER WILL BE REPLACED IN KIND TO A TOUCHDOWN POINT.
- WHERE THE EXISTING DRIVEWAY IS UNPAVED AND THE PROPOSED DRIVEWAY EXCEEDS 7 PERCENT IN GRADE, EACH DRIVEWAY WILL BE PAVED TO A TOUCHDOWN POINT OR UNTIL THE GRADE IS LESS THAN 7 PERCENT.
- WHERE THE EXISTING DRIVEWAY IS UNPAVED AND THE PROPOSED DRIVEWAY IS LESS THAN 7 PERCENT IN GRADE. EACH DRIVEWAY WILL BE PAVED A SHOULDER WIDTH FROM THE EDGE OF PAVEMENT AND THE REMAINDER OF THAT DRIVEWAY REPLACED IN KIND TO A TOUCHDOWN POINT.
- ANY NECESSARY PAVING OF DRIVEWAYS WILL BE DONE DURING PAVING OPERATIONS ON THE MAIN ROADWAY.
- TRACT REMAINDERS NOT HAVING AN EXISTING DRIVEWAY WILL BE PROVIDED ONE 50-FOOT OPENING IN THE ACCESS CONTROL FENCE AND A DRIVEWAY WILL BE CONSTRUCTED UNLESS ACCESS IS PROVIDED FROM AN INTERSECTING ROAD OR BASED ON PHYSICAL CONDITIONS AND/OR CONFLICTS WITH OTHER DESIGN CONSIDERATIONS WHICH PREVENT AN ACCESS OPENING. PAVING OF THESE NEW DRIVEWAYS WILL BE IN ACCORDANCE TO THE 7 PERCENT CRITERIA PREVIOUSLY MENTIONED FOR EXISTING DRIVEWAYS.
- NEW DRIVEWAYS PROVIDED IN THE PLANS WILL BE PAVED BASED ON THE 7 PERCENT CRITERIA. THOSE 7 PERCENT OR STEEPER IN GRADE WILL BE PAVED AND THOSE FLATTER THAN 7 PERCENT WILL BE COVERED WITH BASE STONE.
- ON PROJECTS WITHOUT CURB AND GUTTER THAT ARE ON STATE ROUTES, IT WILL BE THE RESPONSIBILITY OF THE OWNER TO SECURE A PERMIT AND TO CONSTRUCT ADDITIONAL DRIVEWAYS AND FIELD ENTRANCES OTHER THAN THOSE PROVIDED IN THE PLANS.

UTILITIES

THE LOCATIONS OF UTILITIES SHOWN WITHIN THESE PLANS ARE APPROXIMATE ONLY. EXACT LOCATIONS SHALL BE DETERMINED IN THE FIELD BY CONTACTING THE UTILITY COMPANIES INVOLVED. NOTIFICATION BY CALLING THE TENNESSEE ONE CALL SYSTEM, INC., AT 1-800-351-1111 AS REQUIRED BY TCA 65-31-106 WILL BE REQUIRED.

- UNLESS OTHERWISE NOTED, ALL UTILITY ADJUSTMENTS WILL BE PERFORMED BY THE UTILITY OR IT'S REPRESENTATIVE. THE CONTRACTOR AND UTILITY OWNERS WILL BE REQUIRED TO COOPERATE WITH EACH OTHER IN ORDER TO EXPEDITE THE WORK REQUIRED BY THIS CONTRACT. ON CONTRACTS WHERE CONSTRUCTION STAKES, LINES, AND GRADES ARE CONTRACT ITEMS, THE CONTRACTOR WILL BE REQUIRED TO PROVIDE RIGHT-OF-WAY OR SLOPE STAKES, DITCH OR STREAM BED GRADES, OR OTHER ESSENTIAL SURVEY STAKING TO PREVENT CONFLICTS WITH THE HIGHWAY CONSTRUCTION. FREQUENTLY, THIS WILL BE REQUIRED AS THE FIRST ITEM OF WORK AND AT ANY LOCATION ON THE PROJECT DIRECTED BY THE ENGINEER.
- THE CONTRACTOR WILL PROVIDE ALL NECESSARY PROTECTIVE MEASURES TO SAFEGUARD EXISTING UTILITIES FROM DAMAGE DURING CONSTRUCTION OF THIS PROJECT. IN THE EVENT THAT SPECIAL EQUIPMENT IS REQUIRED TO WORK OVER AND AROUND THE UTILITIES, THE CONTRACTOR WILL BE REQUIRED TO FURNISH SUCH EQUIPMENT THE COST OF PROTECTING UTILITIES FROM DAMAGE AND FURNISHING SPECIAL EQUIPMENT WILL BE INCLUDED IN THE PRICE BID FOR OTHER ITEMS OF CONSTRUCTION.
- PRIOR TO SUBMITTING HIS BID. THE CONTRACTOR WILL BE SOLELY RESPONSIBLE FOR CONTACTING OWNERS OF ALL AFFECTED UTILITIES IN ORDER TO DETERMINE THE EXTENT TO WHICH UTILITY RELOCATIONS AND/OR ADJUSTMENTS WILL HAVE UPON THE SCHEDULE OF WORK FOR THE PROJECT. WHILE SOME WORK MAY BE REQUIRED 'AROUND' UTILITY FACILITIES THAT WILL REMAIN IN PLACE, OTHER UTILITY FACILITIES MAY NEED TO BE ADJUSTED CONCURRENTLY WITH THE CONTRACTOR'S OPERATIONS. ADVANCE CLEAR CUTTING MAY BE REQUIRED BY THE ENGINEER AT ANY LOCATION WHERE CLEARING IS CALLED FOR IN THE SPECIFICATIONS AND CLEAR CUTTING IS NECESSARY FOR A UTILITY RELOCATION. ANY ADDITIONAL COST WILL BE INCLUDED IN THE UNIT PRICE BID FOR THE CLEARING ITEM SPECIFIED IN THE PLANS.
- THE CONTRACTOR SHALL NOTIFY EACH INDIVIDUAL UTILITY OWNER OF HIS PLAN OF OPERATION IN THE AREA OF THE UTILITIES. PRIOR TO COMMENCING WORK, THE CONTRACTOR SHALL CONTACT THE UTILITY OWNERS AND REQUEST THEM TO PROPERLY LOCATE THEIR RESPECTIVE UTILITY ON THE GROUND. THIS NOTIFICATION SHALL BE GIVEN AT LEAST THREE (3) BUSINESS DAYS PRIOR TO COMMENCEMENT OF OPERATIONS AROUND THE UTILITY IN ACCORDANCE WITH TCA 65-31-106.


	UTILITY OWNERS										
UTILTY	OWNERS	PHONE NO.	CONTACT	ADDRESS	CITY	STATE	ZIP CODE				
TELEPHONE	TWIN LAKES TEL CO-OP	931-268-2151	KENNET CONNER	201 GORE AVE.	GAINSBORO	TN	38562				
TELEPHONE	WEST OVERTON UTILITY DISTRICT	931-498-4144	TERRY WALKER	PO BOX 278	RICKMAN	TN	38580	DEP			
GAS	LIVINGSTON, TOWN OF	931-823-1269, 931-823-7362 FAX	MAYOR CURTIS HAYES	301 HENRY CIRCLE	LIVINGSTON	TN	38570				
POWER	UPPER CUMBERLAND ELEC. MEMB. CORP.	800-261-2940, 615-735-3905 FAX	JIMMY GREGORY	138 GORDONSVILLE HWY.	CARTHAGE	TN	37030-1810				
CABLE TV	CELINA CABLE COMMUNICATIONS	931-823-1114 OFFICE	SAM NICHOLS	1034 E. MAIN ST.	LIVINGSTON	TN	38570	\square R			
		931-261-7317 CELL									

TYPE	YEAR	PROJECT NO.	SHEET NO.
R.O.W.	2013	BR-STP-293(11)	3
CONST.	2014	BR-STP-293(11)	3

REV. 5-13-14:ADDED TR. NOS 25,26 AND 27. ADJUSTED AREA TO BE ACQUIRED AND AREA REMAINING ON TR. NOS. 11,16 & 17.

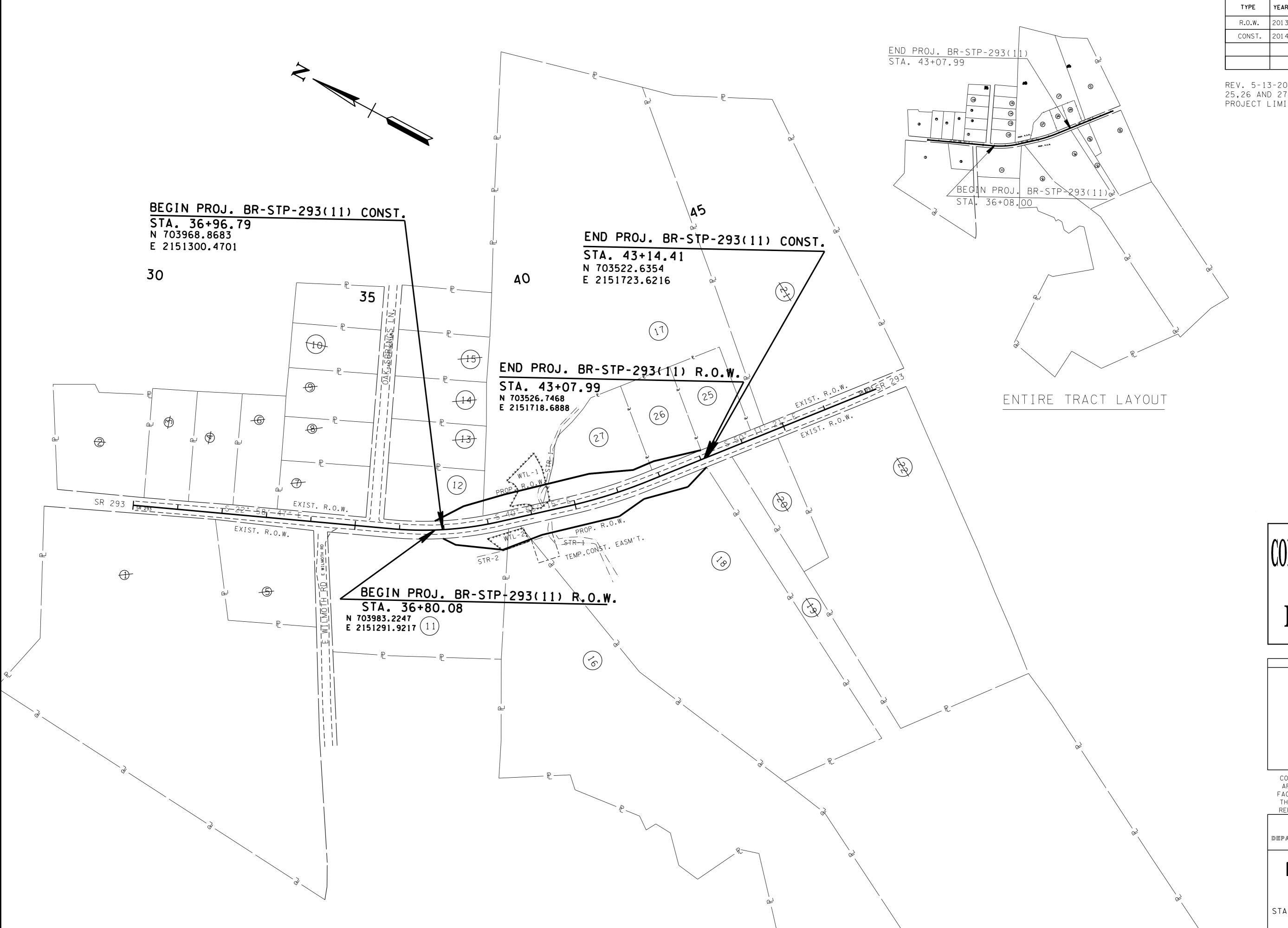
REV. 7-08-14: ADJUSTED AREA TO BE ACQUIRED AND AREA REMAINING ON TR. NO. 16.





STATE OF TENNESSEE PARTMENT OF TRANSPORTATION

RIGHT-OF-WAY ACQUISITION **TABLE**




 TYPE
 YEAR
 PROJECT NO.
 SHEET NO.

 R.O.W.
 2013
 BR-STP-293(11)
 3A

 CONST.
 2014
 BR-STP-293(11)
 3A

REV. 5-13-2014: ADDED TR. NOS. 25,26 AND 27. CHANGED END R.O.W. PROJECT LIMIT.





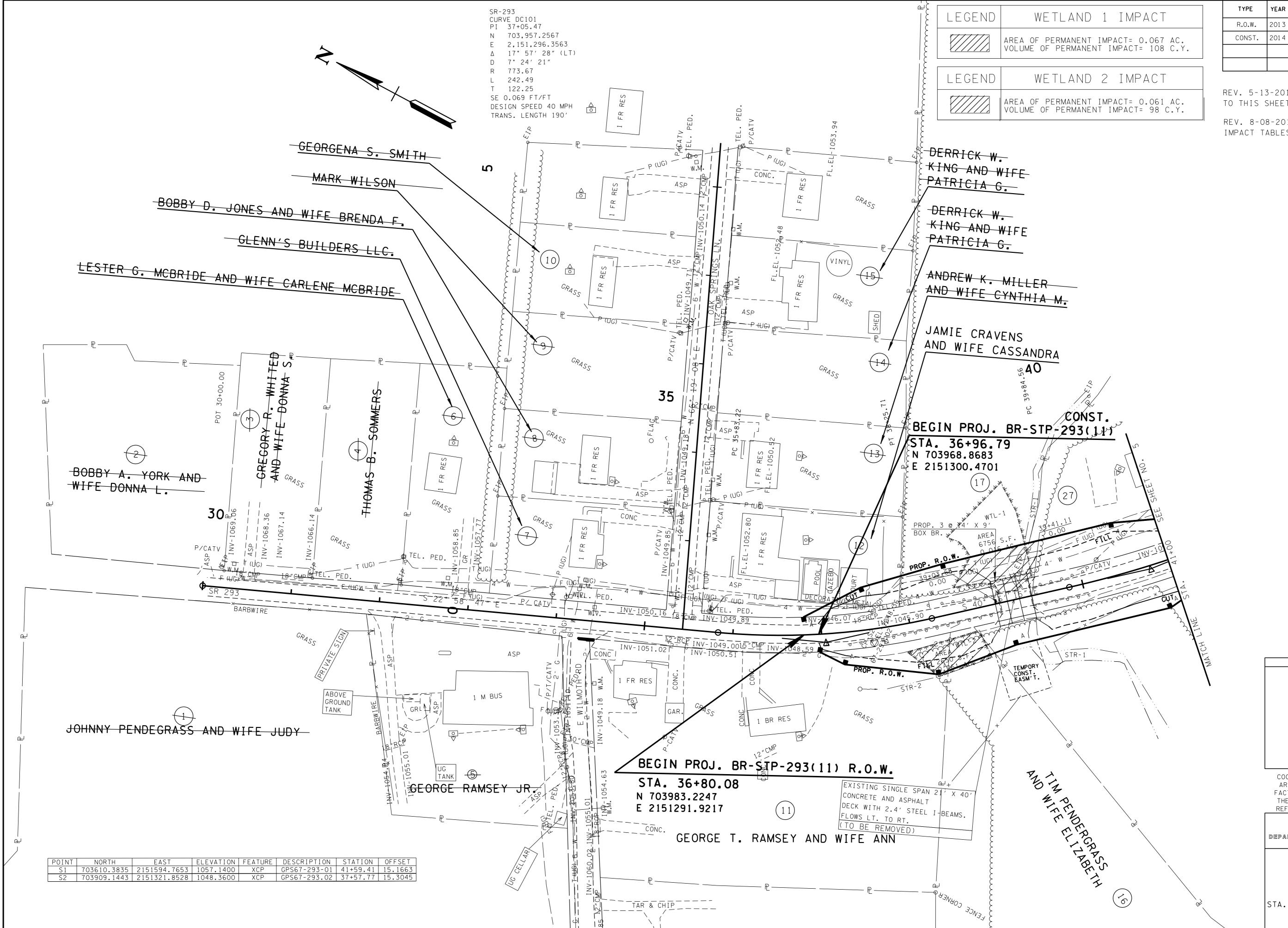
COORDINATES ARE NAD/83(1995),
ARE DATUM ADJUSTED BY THE
FACTOR OF 1.00007 AND TIED TO
THE TGRN. ALL ELEVATIONS ARE
REFERENCED TO THE NAVD 1988.

STATE OF TENNESSEE

DEPARTMENT OF TRANSPORTATION

PROPERTY MAP

STA.36+00 TO STA.47+24.62 SCALE: 1"=100'




 TYPE
 YEAR
 PROJECT NO.
 SHEET NO.

 R.O.W.
 2013
 BR-STP-293(11)
 4

 CONST.
 2014
 BR-STP-293(11)
 4

REV. 5-13-2014:ADDED TR. NO. 27 TO THIS SHEET.

REV. 8-08-2014: ADDED WETLAND IMPACT TABLES TO THIS SHEET.



COORDINATES ARE NAD/83(1995),
ARE DATUM ADJUSTED BY THE
FACTOR OF 1.00007 AND TIED TO
THE TGRN. ALL ELEVATIONS ARE
REFERENCED TO THE NAVD 1988.

STATE OF TENNESSEE DEPARTMENT OF TRANSPORTATION

PRESENT LAYOUT


STA. 36+00 TO STA. 41+00

	AVT
	R.O CON
	REV.
	11 OT
$\frac{Q}{W} = \frac{S \cdot 25^{\circ} \cdot 36' \cdot 13'' \cdot E}{V \cdot W} = \frac{S \cdot 27^{\circ} \cdot 45}{V \cdot W}$	
<u>GEORGENA S. SMITH</u>	HING AND WIFE
MARK WILSON	PATRICIA G.
BOBBY D. JONES AND WIFE BRENDA F.	DERRICK W.
$\begin{array}{c ccccccccccccccccccccccccccccccccccc$	KING AND WIFE PATRICIA G.
LESTER G. MCRRIDE AND	
MODITION AND WIFE CARLENE MCRRIDE \ \ \ \ \ \ \ \ \ \ \ \ \ \ \ \ \ \ \	ANDREW K. MILLER AND WIFE CYNTHIA M.
$\begin{array}{cccccccccccccccccccccccccccccccccccc$	OF THE CHNIHIA M.
$\begin{array}{cccccccccccccccccccccccccccccccccccc$	JAMIE CRAVENS
34.02 \(\sigma \)	AND WIFE CASSANDRA
119.30' 100.882	AO (2) (2) (3) (4) (4) (4) (4) (4) (4) (4) (4) (4) (4
	CONST.
$\begin{array}{ c c c c c c c c c c c c c c c c c c c$	BEGIN PROJ. BR-STP-293(11)
$\begin{array}{c ccccccccccccccccccccccccccccccccccc$	STA. 36+96.79 N 703968.8683
WIFE DONNA L. 31+22 57 59 7 7 1 8 4 7 1 8 5 1 8 6 6 7 1 8 8 7 1 8 1 8	SE 2151300.4701 S44°22′03″E (17) 40+49.28 58.68′ 17)
30 = 30 = 30 = 31+22.53	$\frac{38+50.73}{57.19'}$ (27)
$\frac{30+22.58}{19.15\%}$	/ / / / / / / / / / / / / / / / / / / /
PRESENT R.O.W. N 22° 43′ 52″ W Solution	PROP. R.O.W. FILL 9 R=1141.50' - C
$\frac{25+29.30}{99.95'} = \frac{23^{\circ} \cdot 18' \cdot 10''}{100.34''} = \frac{37+50.06}{48.14'} = \frac{37+91.53}{20.00'} = 37+91$	PROP. A T
PRESENT R.O.W. S 23° 42′ 37″ E S 22° 47′ 7″ E S 200.37′ E	S 40° 15" E CUTA TO
S 21° 42′ 35″ E 16.35′ L=186.58′ L 221.89′ L	5 40° 56° 114.94′ 38+69.63 38+69.63 39+84.56 178.57′ 10190 141
$\frac{15.08'}{143.75'} = \frac{16.36'}{143.75'} = 16.36$	5' 20.00 40+86.44 52.44' N63°20′21″W 39+12.35 N63°20′21″W 67.92′
35+83.22 20.00' R=793.67' N1°35'04"W N22°10'36" 106.51'	FILL 39+12.35 67.92' TEMPORARY 50.02' CONST. 39+40.44 105.50'
$\begin{array}{c c} & & & \\ \hline & & \\ \hline & & \\ \hline \end{array}$	// S40°56′15 L 27.13′
JOHNNY PENDEGRASS AND WIFE JUDY S40°56′15 10.79′ 38+19.	/ > 100.01/
$\begin{bmatrix} 2 & 0 & & & & & & & & & & & & & & & & &$	38+30.54 \(\overline{0}{61.70'}\)
5 STA 36:00.00	259 J
N 703983.2247	
P S 23° 46′ 10" E 198.72′ P	TEN STEP
GEORGE T. RAMSEY AND WIFE ANN	L'ACR L'ACR
POINT NORTH EAST ELEVATION FEATURE DESCRIPTION STATION OFFSET S1 703610.3835 2151594.7653 1057.1400 XCP GPS67-293-01 41+59.41 15.1663 S2 703909.1443 2151321.8528 1048.3600 XCP GPS67-293.02 37+57.77 15.3045	TEN SS
I ¹ 51.85′ — P — S 26° 21′ 51″ PE — S 246.54′ PE — S 246.54′ PE — S 26° 21′ 51″ PE — S 2	
16 ,	LEWCE TO THE PROPERTY OF THE P

TYPE	YEAR	PROJECT NO.	SHEET NO.
R.O.W.	2013	BR-STP-293(11)	4A
CONST.	2014	BR-STP-293(11)	4A

REV. 5-13-2014:ADDED TR. NO. 27 TO THIS SHEET.





COORDINATES ARE NAD/83(1995),
ARE DATUM ADJUSTED BY THE
FACTOR OF 1.00007 AND TIED TO
THE TGRN. ALL ELEVATIONS ARE
REFERENCED TO THE NAVD 1988.

STATE OF TENNESSEE

DEPARTMENT OF TRANSPORTATION


R.O.W. DETAILS

STA. 36+00 TO STA. 41+00

	SR-293 CURVE DC101 PI 37+05.47 N 703,957.2567 E 2,151,296.3563 Δ 17° 57′ 28″ (LT) D 7° 24′ 21″ R 773.67 L 242.49 T 122.25 SE 0.069 FT/FT DESIGN SPEED 40 MPH TRANS. LENGTH 190′			REV. TEMPIADDE
	L C	NGS LN.		
POT 30+00.00		N 66° 19′ 08″ E OAK SPR.	PROP. 3@14'X9' CONCRETE BOX BRIDGE, SKEWED 90°	9940 230 20NS T
30		PC 35+83	BEGIN PROJ. STA. 36+96. N 703968.8683 E 2151300.4701	BR-STP-293(11) 79 WZ-7R 36" X 36" 0.100 SH. ALUM. P8 h=13'-6"
SR 293	S 22° 58′ 47″ E	BEGIN PROJ. BR-STF STA. 36+80.08 N 703983.2247 E 2151291.9217	LOW FLO	STR-1 STR-1 STR-1 O. DWG. NO. STD-17-20 FOR DW CHANNEL AND DIRECTING NTO MIDDLE BARREL OF THE

PROJECT NO.	SHEET NO.
BR-STP-293(11)	4B
BR-STP-293(11)	4B
	BR-STP-293(11)

REV. 8-8-2014: ADDED WTL-1, DELETED TEMPORARY WETLAND IMPACT NOTE AND ADDED LOW FLOW CULVERT NOTE.



COORDINATES ARE NAD/83(1995),
ARE DATUM ADJUSTED BY THE
FACTOR OF 1.00007 AND TIED TO
THE TGRN. ALL ELEVATIONS ARE
REFERENCED TO THE NAVD 1988.

STATE OF TENNESSEE

DEPARTMENT OF TRANSPORTATION

PROPOSED LAYOUT


STA. 36+00 TO STA. 41+00

																									Т
							EARTHWO)RK																	R.
:				EX	C. (WNCL.)	545 C	Y. (INCLUDI	ES 100 C.			S,			STATION STRUCTURE			39+20 3@14′x	9″, RCB							
							AND O	FOR T-S C.Y. FOR C.Y. EXC	T - SOII L	FROM EMB				SKEW DRAINAGE DESIGN DI APPROACH 100 YR. B	SCHARGE OVERTOP	(Q100) PING ELEV	/. 1048.3	square m CFS 9 t. at FL	les 1045.9						RE V PRC
					EXC.	ROCK 1140 C	O C.Y.	ES 57 C.Y	• FOR P	VT. DRIVES	(5)			500 YR. D VELOCITY INLET ELE OUTLET EL	ISCHARG (Q100) VATION	E	1930 C 4.81 F 1036.9 1036.7 STD-17	FS at El. T/S	1047.01	1					
1095							· · · · · · · · · · · · · · ·	S C.Y. BC						STANDARD CLASS "A" STEEL BAR FOUNDATIO	CONCRE REINFO	TE RCING	STD-17	-100 C.Y. LB. C.Y.							095
	⊙ OH STA LOW	WIRE . 32+18.9 WIRE EL.	9																		O OH	WIRE . 43+16.70 WIRE EL.10	93.03′		
	TEM	OWER	• • • • • • • • • • • • • • • • • • • •									× × ×	X X X X X X X X X X	END F	PROJ. 43+1	NO. B	R-STP-	293(1	1)CONS) T	TEN 2	43+16.70 WIRE EL.10 IP. 90 DEG. POWER TELEPHONE			090
1085					10+01 10+00 1483								STA. 39		ROJ.	NO. BI	R-STP-	293(1:	1)R.O.	1 \	1068	1 43+67.81 1074.06 1 43+94.75			085
1080					EXWIT (10)	23 35 44 44	25,50															C K K L L . L . L . L . L . L . L . L . L		2"	080
1075			OH WIRE STA. 34+0 LOW WIRE TEMP. 90 1 TELEPHO	07.88 EL.1077.70' DEG.		.	X		OH WIRE STA. 37 LOW WIR TEMP. 9	+01.00 E EL.1074.93 O DEG.				OH WIRE STA. 39+1 LOW WIRE TEMP. 90	5.02 EL.1073.	8.9.7						8:00	***		075
1070					OH WIRE STA 33+93.40 LOW WIRE EL.1 TEMP. 90 DEC 4 POWER 1 1 CATV	1078.72			1 CABLE				n 1	4 POWER 1 CABLE	32.00′									10	070
1065						20, 00, 00, 00, 00, 00, 00, 00, 00, 00,	1051.76	71.19					293 K 12+ 64	1038	O MPH) n					10	065
1060			*					VPC 36+		0 0 0 0 0 0 0 0 0 0 0 0 0 0 0 0 0 0 0 0		IN BRIDGE 38+85.00	X X X X X X X X X X X X X X X X X X X	ELEV 39+65.00										10	060
1055			7.	C 2 " (O)						SAG 37+9		BEGI STA.		SHOOT			1 2 2			H.W.	1052.91			10	055
1050					G		7 - 1 W - F (UG) G		4 " W	3-0						C FOUNT		XCP S1 STA. 4 N 7036 E 21515 ELEV 10	(GPS 67 +59, 15. 0.3835 94.7653 057.14)ISK	7-293-01 17′(RT)				10	050
1045			REGIN	PRO.I NO). BR-STP-	-293(11	I)ROW	7.7.	C C	6)	1.87% OHW 1044	.00			/_2	WG/	<u>Д</u>	ALUM. [) I SK:					10	045
1040			STA.	36+80.08	. BR-STP-2					XCP S2 (G	F (C)	-02		G (UG)			S S S S S S S S S S S S S S S S S S S							10	040
1035				6+96.79						XCP S2 (G STA. 37+58 N 703909.1 E 2151321. ELEV 1048. ALUM. DISK	SPS 67-293 3, 15.30'(1 443 8528 36	RT)		3+87.19 043.61			7	80		2 V				10	035
								5 1 1 1			70 T			VP I 35		. 055 (RT	✓	∆ 4 1 + 6		4 2 + 7 + 7 + 7 + 7 + 7 + 7 + 7 + 7 + 7 +	2				_
								H EXIST 47(RT) 70(LT) 36+96.								0 0 + 1	S	S T A							
								MATCH +0.02		RANSITION			FUL	LSUPER	0.055	/- /- g		160′ RANSITI	<u> </u>	0.02	9				
32+0	00 32	2+50 3	3+00 3	3+50 34+00	34+50 35	5+00 35	+50 36+00	36+50 3	7+00 37	+50 38+00	38+50	39	+00 39	+50 40+0	00 40+	+50 41+	+00 41+	-50 42-	+00 42	+50 43	5+00 4	3+50 44	1+00 44	+50 45+0()

PROJECT NO. TYPE BR-STP-293(11) R.O.W. CONST. BR-STP-293(11)

REV. 5-13-2014:CHANGED END OF R.O.W. PROJECT LIMIT.

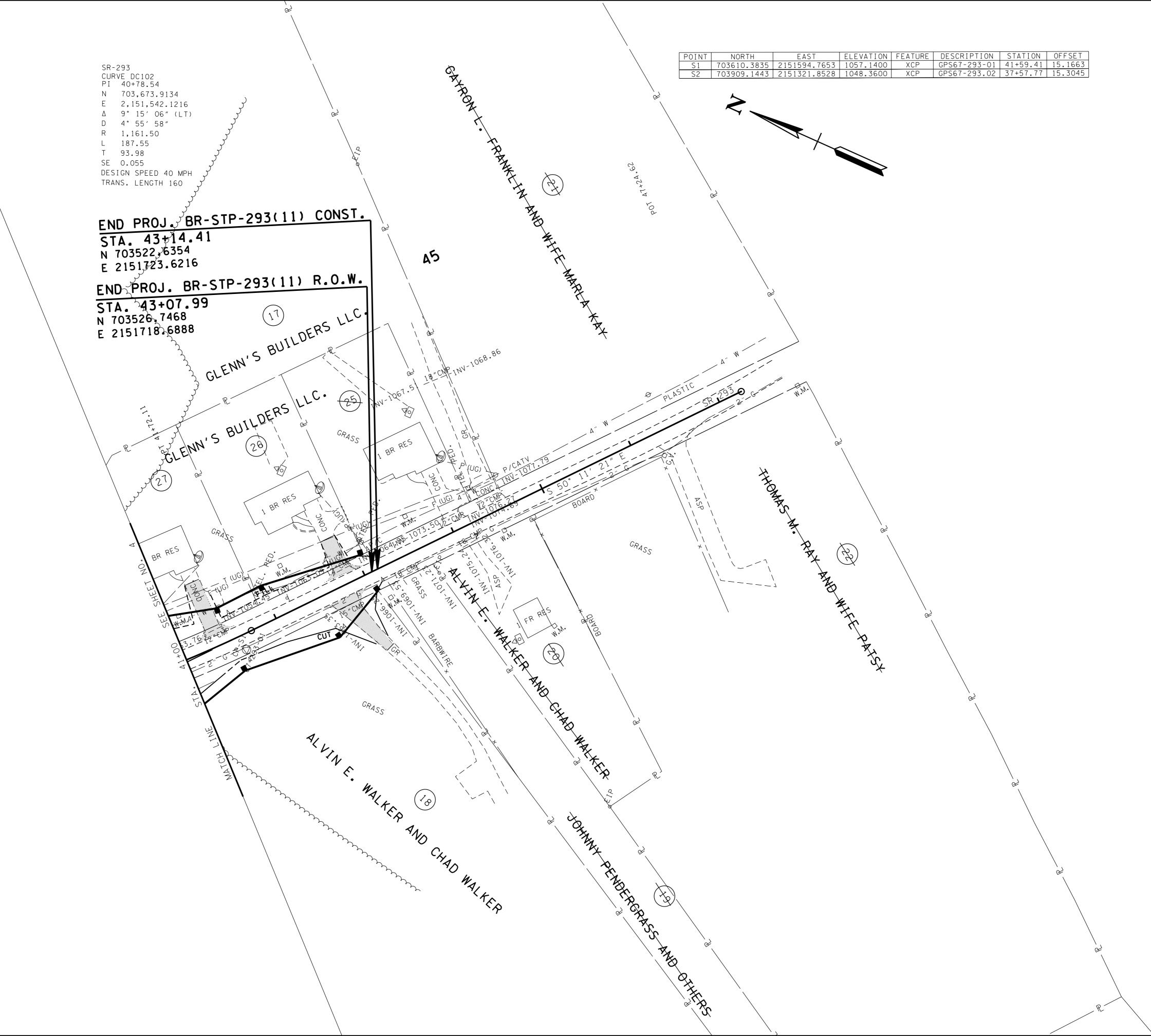




STATE OF TENNESSEE DEPARTMENT OF TRANSPORTATION

PROFILE

STA.36+00 TO STA.47+24.62 SCALE: 1"= 50' HORIZ. 1"= 5' VERT.




 TYPE
 YEAR
 PROJECT NO.
 SHEET NO.

 R.O.W.
 2013
 BR-STP-293(11)
 5

 CONST.
 2014
 BR-STP-293(11)
 5

REV. 5-13-2014: ADDED TR. NOS. 25,26 AND 27. CHANGED END R.O.W. PROJECT LIMIT.





COORDINATES ARE NAD/83(1995),
ARE DATUM ADJUSTED BY THE
FACTOR OF 1.00007 AND TIED TO
THE TGRN. ALL ELEVATIONS ARE
REFERENCED TO THE NAVD 1988.

STATE OF TENNESSEE

PRESENT LAYOUT


STA.41+00 TO STA.47+24.62

		POINT NORTH EAST ELEVATION FEATURE DESCRIPTION STATION OFFSET
	7 4 4 1 2 3 2 5 2 1 1 1 1 1 1 1 1 1 1 1 1 1 1 1 1 1	POINT NORTH EAST ELEVATION FEATURE DESCRIPTION STATION OFFSET S1 703610.3835 2151594.7653 1057.1400 XCP GPS67-293-01 41+59.41 15.1663 S2 703909.1443 2151321.8528 1048.3600 XCP GPS67-293.02 37+57.77 15.3045
	END PROJ. BR-STP-293(11) CO STA. 43+14.41 N 703522.6354 E 2151723.6216	NST.
	END PROJ. BR-STP-293(11) K.	
	STA. 43+07.99 N 703526.7468 E 2151718.6888 GLENN'S BUILDERS	**************************************
	GLENN'S BUILDERS LLC.	25) A120.00 A21
	GLENN. 3 (26) (27) (27) (28)	43*07.00 RS 50° 309.933 RES 50° 30° 30° 30° 30° 30° 30° 30° 30° 30° 3
	\$\\\\\\\\\\\\\\\\\\\\\\\\\\\\\\\\\\\\\	S50; 11; 21" E 24 A4+78:29 150 150 171 21" E 24 20.00'
	Solver 1 1 1 1 1 1 1 1 1 1 1 1 1 1 1 1 1 1 1	
	84.32 (S)	
	$\frac{41+49.45}{33.91}$ $\frac{41+49.45}{33.91}$ $\frac{41-49.45}{61.14}$	
	E E E E E E E E E E E E E E E E E E E	MALTO (3)
005A.sht	0005A.sht	The contract of the contract o
ounty\SR-293\	ounty/SR-293/	MAI KER
cts/Overton C	cts/Overton C	To log to the state of the stat
C:\Proje		

TYPE	YEAR	PROJECT NO.	SHEET NO.
R.O.W.	2013	BR-STP-293(11)	5Α
CONST.	2014	BR-STP-293(11)	5Α

REV. 5-13-2014: ADDED TR. NOS. 25,26 AND 27. CHANGED END R.O.W. PROJECT LIMIT.



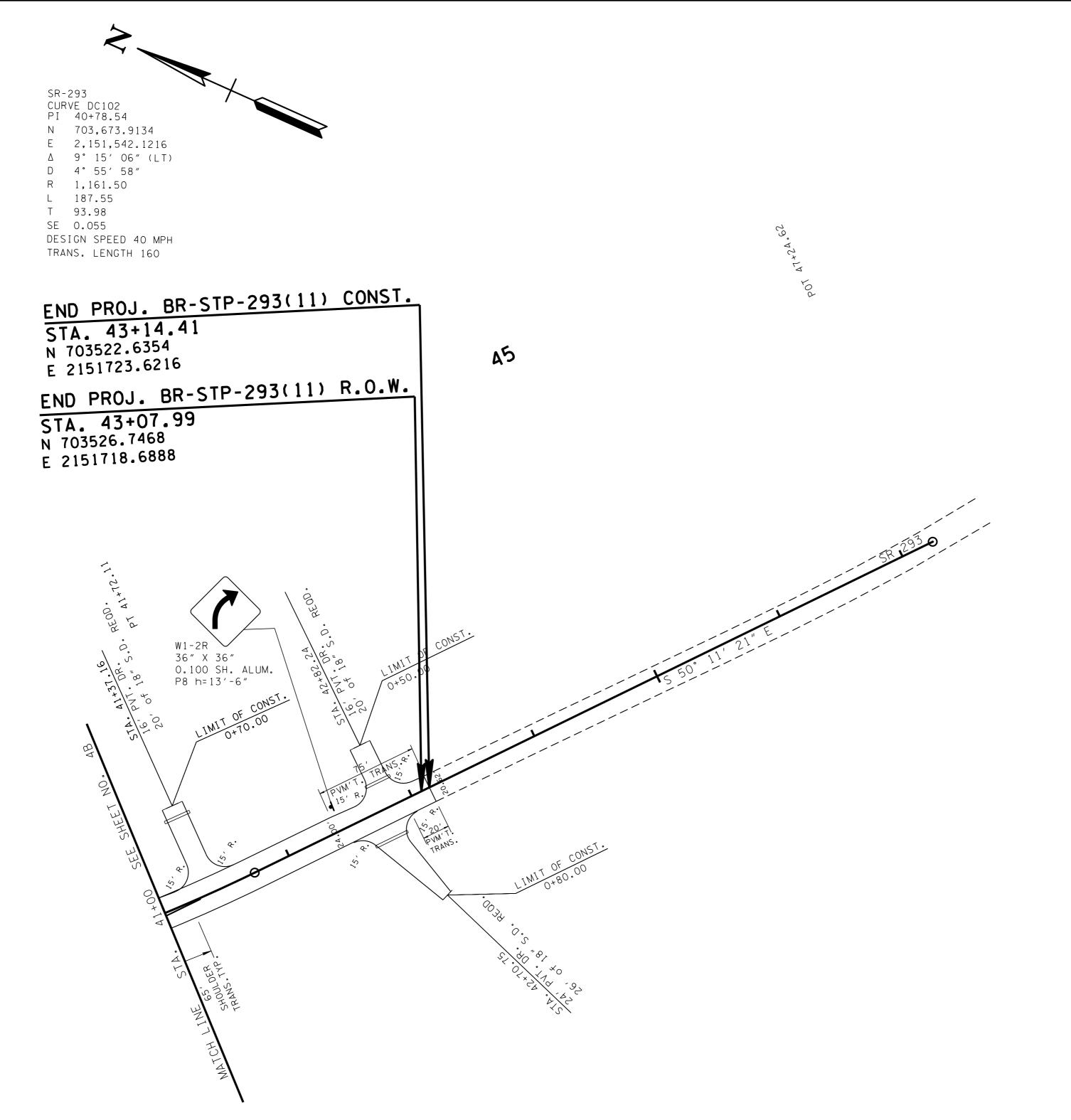


COORDINATES ARE NAD/83(1995),
ARE DATUM ADJUSTED BY THE
FACTOR OF 1.00007 AND TIED TO
THE TGRN. ALL ELEVATIONS ARE
REFERENCED TO THE NAVD 1988.

STATE OF TENNESSEE
DEPARTMENT OF TRANSPORTATION


R.O.W. DETAILS

STA.41+00 TO STA.47 +24.62



TYPE	YEAR	PROJECT NO.	SHEET NO.
R.O.W.	2013	BR-STP-293(11)	5B
CONST.	2014	BR-STP-293(11)	5B





COORDINATES ARE NAD/83(1995),
ARE DATUM ADJUSTED BY THE
FACTOR OF 1.00007 AND TIED TO
THE TGRN. ALL ELEVATIONS ARE
REFERENCED TO THE NAVD 1988.

STATE OF TENNESSEE

DEPARTMENT OF TRANSPORTATION

PROPOSED LAYOUT

STA.41+00 TO STA.47+24.62


					TYPE
					R.O.W. CONST.
			0,000 0,000		CONST.
		1080			
		069.61	% VPI % EL.		
		1075	¥ 060		
		1010	LIMIT OF CONST. > 1 % 0.045 0.045 EL. 1053.89		
		25 % [.]			
			1055		
			20' OF 18" S.D. REOD OF		
		1065	20' OF 18" S.D. REOD 1050		
		-0.020 GF 18" S.D. REQD.	30,		
		1060	1045		
		0+00 0+50 1+00 1+50	1+00 0+50 0+00		
		PVT. DR. RT. 42+70.75 TRACT NO. 18	PVT. DR. LT. 41+37.16	6	
		(PAVED)	PVT. DR. LT. 41+37.16 TRACT NO. 27 (CONC.)		
	00.00 00				
	10 10 10 10 10 10 10 10 10 10 10 10 10 1				
LIMIT OF (0+50.00 EL. 1066.8	CONST.				
EL. 1066.8	SONST				
	-0.010				
	1065				
	20' OF 18" S.D. REQ).				
 1	+00 0+50 0+00				
PVT	DR. LT. 42+82.24 TRACT NO. 26 (CONC.)				
	(CONC.)				



PROJECT NO.

BR-STP-293(11)

BR-STP-293(11)

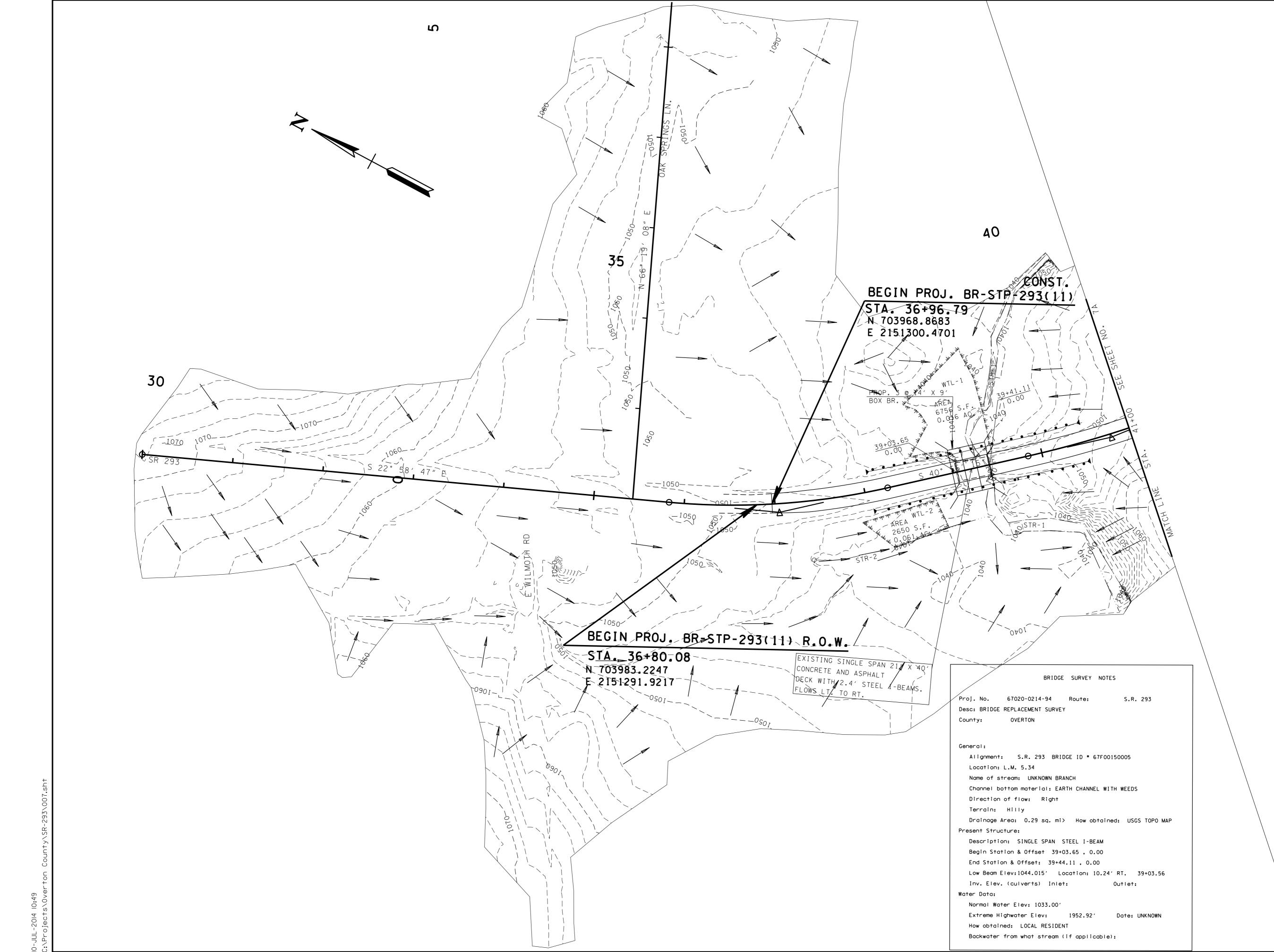


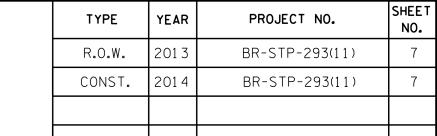
STATE OF TENNESSEE

DEPARTMENT OF TRANSPORTATION


PROFILE OF PRIVATE DRIVES

SCALE: 1"= 50' HORIZ. 1"= 5' VERT.





CONSTRUCTABILITY FIELD REVIEW

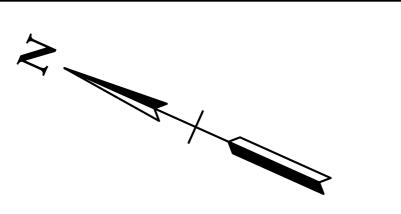


COORDINATES ARE NAD/83(1995),
ARE DATUM ADJUSTED BY THE
FACTOR OF 1.00007 AND TIED TO
THE TGRN. ALL ELEVATIONS ARE
REFERENCED TO THE NAVD 1988.

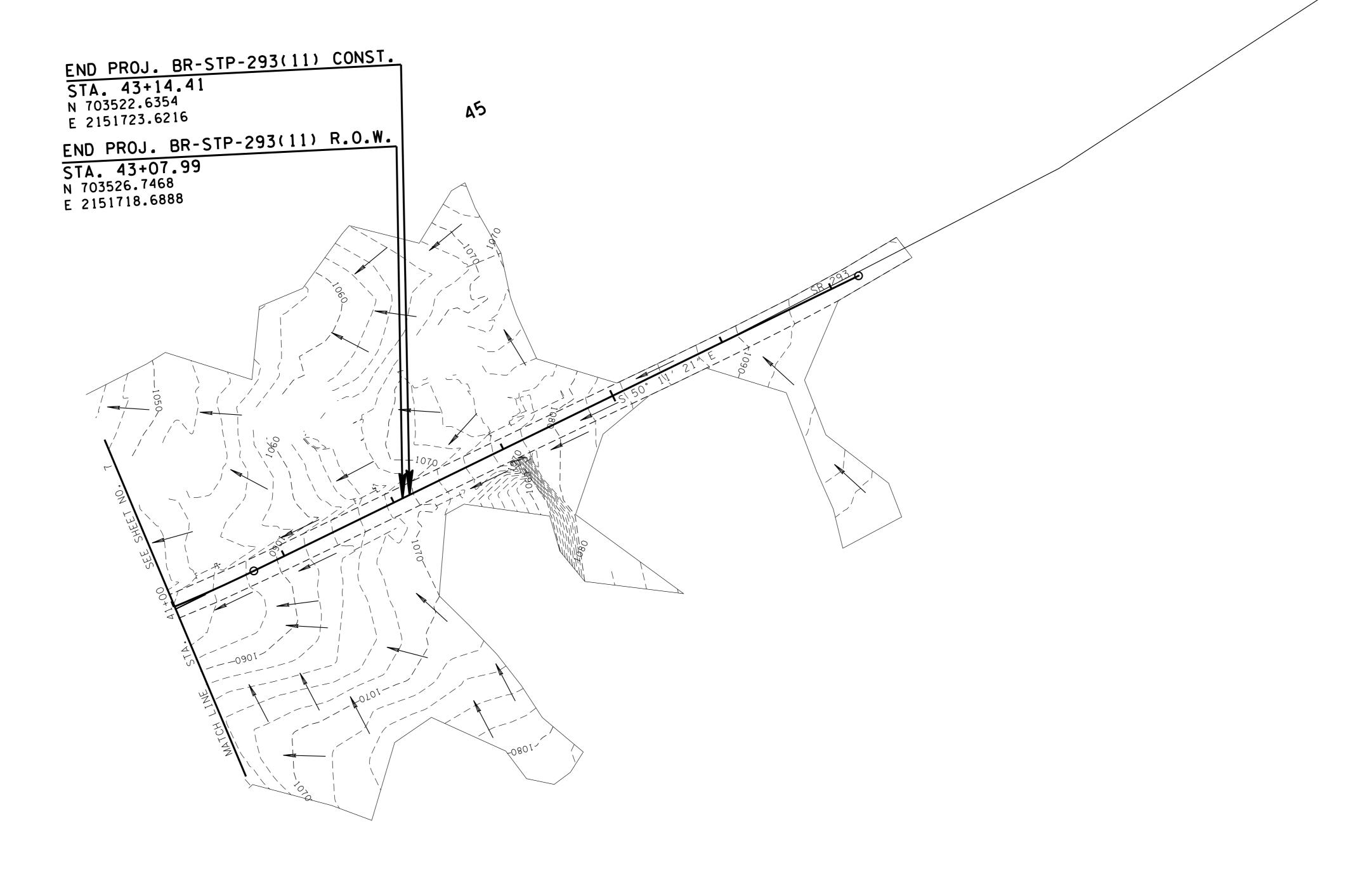
STATE OF TENNESSEE
DEPARTMENT OF TRANSPORTATION

DRAINAGE MAP


STA. 36+00 TO STA. 41+00 SCALE: 1"= 50'



TYPE	E YEAR PROJECT NO.				
R.O.W.	R.O.W. 2013 BR-STP-293(11)				
CONST.	2014	BR-STP-293(11)	7Α		







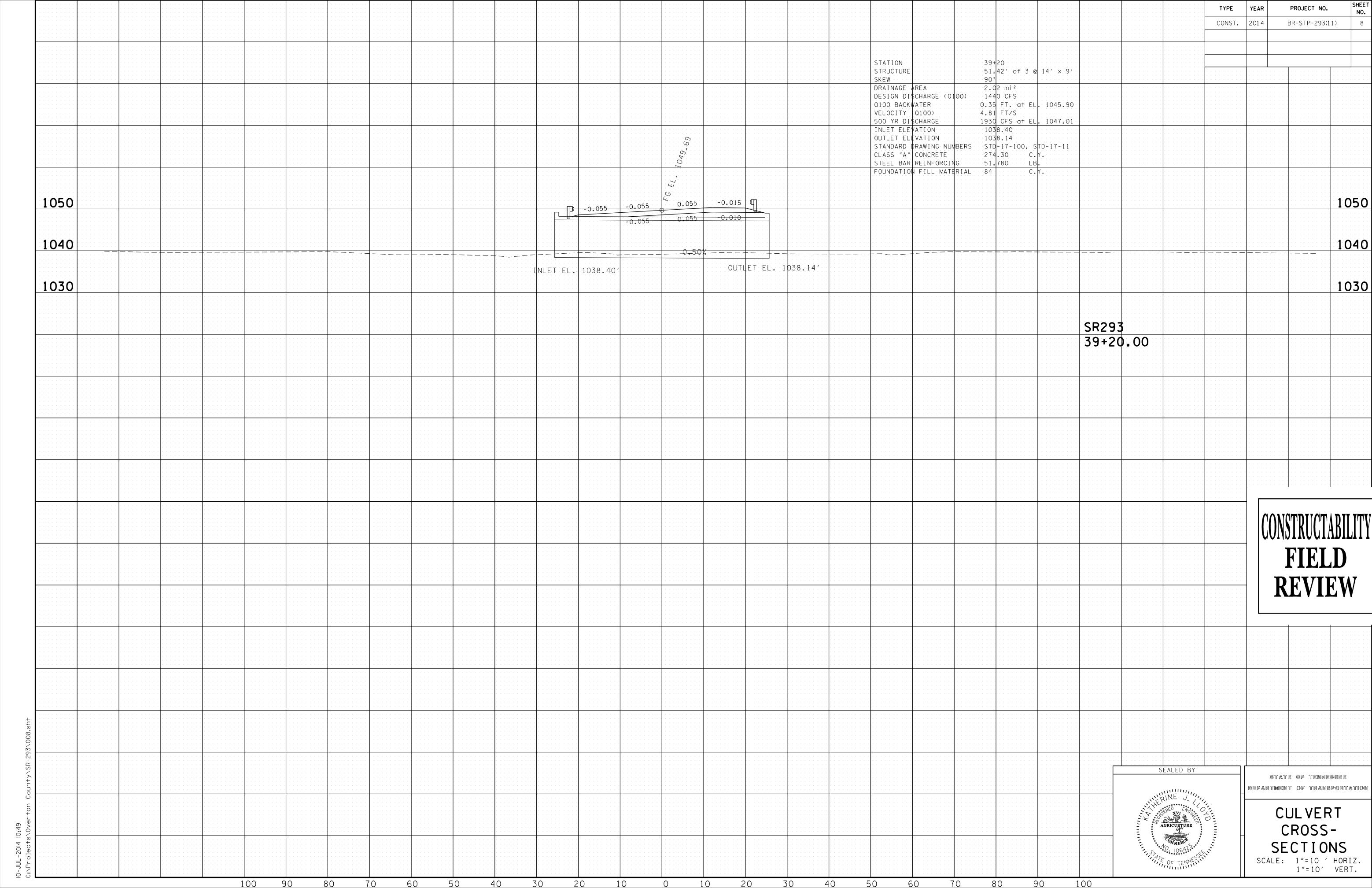
COORDINATES ARE NAD/83(1995),
ARE DATUM ADJUSTED BY THE
FACTOR OF 1.00007 AND TIED TO
THE TGRN. ALL ELEVATIONS ARE
REFERENCED TO THE NAVD 1988.

STATE OF TENNESSEE

DEPARTMENT OF TRANSPORTATION

DRAINAGE MAP

STA.41+00 TO STA.47+24.62 SCALE: 1"= 50'



EROSION PREVENTION AND SEDIMENT CONTROL NOTES

STREAM/WETLAND

- 1) ANY WORK WITHIN THE STREAM CHANNEL AREA (E.G., FOR PIER FOOTING, RIP-RAP PLACEMENT, MULTI-BARREL CULVERT/BRIDGE CONSTRUCTION, ETC.) SHALL BE SEPARATED FROM FLOWING WATER OR EXPECTED FLOW PATH AND PERFORMED DURING LOW FLOW CONDITIONS. ALL ITEMS USED WITHIN THE STREAM CHANNEL AREA FOR DIVERSION OF FLOW (OR EXPECTED FLOW), UNLESS SPECIFIED IN THE PLANS, SHALL NOT BE PAID FOR DIRECTLY BUT SHALL BE INCLUDED IN THE COST OF OTHER ITEMS. THIS NOTE EXCLUDES ANY ITEMS SPECIFIED IN THE PLANS FOR THE TEMPORARY DIVERSION CHANNELS, EC-STR-31 AND TEMPORARY DIVERSION CULVERTS, EC-STR-32 FOR SINGLE BARREL CULVERT CONSTRUCTION.
- A 30 FOOT NATURAL RIPARIAN BUFFER ZONE ADJACENT TO AND ON BOTH SIDES OF THE RECEIVING STREAM SHALL BE PRESERVED. TO THE MAXIMUM EXTENT PRACTICABLE, DURING CONSTRUCTION ACTIVITIES AT THE SITE. BUFFER ZONES ARE NOT SEDIMENT CONTROL MEASURES AND SHOULD NOT BE RELIED UPON AS PRIMARY SEDIMENT CONTROL MEASURES. THE RIPARIAN BUFFER ZONE SHALL BE ESTABLISHED BETWEEN THE TOP OF THE STREAM BANK AND THE DISTURBED CONSTRUCTION AREA. THE 30 FOOT CRITERION FOR THE WIDTH OF THE BUFFER ZONE CAN BE ESTABLISHED ON AN AVERAGE WIDTH BASIS AT A PROJECT, AS LONG AS THE MINIMUM WIDTH OF THE BUFFER ZONE IS MORE THAN 15 FEET AT ANY MEASURED LOCATION. EVERY ATTEMPT SHALL BE MADE FOR CONSTRUCTION ACTIVITIES NOT TO TAKE PLACE WITHIN THE BUFFER ZONES. BEST MANAGEMENT PRACTICES (BMPS) PROVIDING EQUIVALENT PROTECTION AS THE NATURAL RIPARIAN ZONE MAY BE USED. A JUSTIFICATION FOR USE AND DESIGN EQUIVALENCY SHALL BE DOCUMENTED WITHIN THE SWPPP. THE ENVIRONMENTAL AND ROADWAY DESIGN DIVISIONS SHALL REVIEW AND APPROVE THIS REVISION OF THE SWPPP BEFORE DISTURBANCE OF THE SITE PROCEEDS UNLESS PREVIOUSLY EXEMPT IN THE NPDES CONSTRUCTION GENERAL PERMIT. WHERE ISSUED, ARAP/401 REQUIREMENTS WILL PREVAIL IF IN CONFLICT WITH THESE BUFFER ZONE REQUIREMENTS.

NPDES

- (3) NO WORK SHALL BE STARTED UNTIL THE CONTRACTOR'S PLAN FOR THE STAGING OF THEIR OPERATIONS, INCLUDING THE PLAN FOR STAGING OF TEMPORARY AND PERMANENT EPSC MEASURES, HAS BEEN ACCEPTED BY THE ENGINEER. THE CONTRACTOR'S EPSC PLAN SHALL INCORPORATE AND SUPPLEMENT, AS ACCEPTABLE, THE BASIC EPSC DEVICES ON THE EPSC PLAN CONTAINED IN THE APPROVED SWPPP.
- (4) THE EPSC MEASURES AND/OR PLAN SHALL BE MODIFIED AS NECESSARY SO THAT THEY ARE EFFECTIVE AT ALL TIMES THROUGHOUT THE COURSE OF THE PROJECT.
- THE ACCEPTED EPSC PLAN SHALL REQUIRE THAT EPSC MEASURES BE IN PLACE BEFORE CLEARING, GRUBBING, EXCAVATION, GRADING, CUTTING OR FILLING OCCURS, EXCEPT AS SUCH WORK MAY BE NECESSARY TO INSTALL EPSC MEASURES, INCLUDING WITHOUT LIMITATION AS FOLLOWS:
 - A. INITIAL CLEARING AND GRUBBING SHALL BE LIMITED TO THAT NECESSARY FOR THE INSTALLATION OF APPLICABLE EPSC MEASURES IN ACCORDANCE WITH THE ACCEPTED EPSC PLAN INCORPORATED INTO THE SWPPP.
 - B. NO OTHER CLEARING AND GRUBBING OPERATIONS SHALL BE STARTED BEFORE APPLICABLE EPSC MEASURES ARE IN PLACE IN ACCORDANCE WITH THE ACCEPTED EPSC PLAN INCORPORATED INTO THE SWPPP.
 - C. NO CULVERT OR BRIDGE CONSTRUCTION SHALL BE STARTED BEFORE APPLICABLE EPSC MEASURES ARE IN PLACE IN ACCORDANCE WITH THE ACCEPTED EPSC PLAN INCORPORATED INTO THE SWPPP.
 - D. NO GRADING, EXCAVATION, CUTTING, FILLING, OR OTHER EARTHWORK SHALL BE STARTED BEFORE EPSC MEASURES ARE IN PLACE IN ACCORDANCE WITH THE ACCEPTED EPSC PLAN INCORPORATED INTO THE SWPPP.
- PERMANENT EPSC MEASURES SHALL BE INITIATED WITHIN 14 CALENDAR DAYS AFTER FINAL GRADING OF ANY SEQUENCE OR PHASE. TEMPORARY OR PERMANENT STABILIZATION SHALL BE INITIATED WITHIN 14 CALENDAR DAYS AFTER FINAL GRADING OR WHEN CONSTRUCTION ACTIVITIES ON A PORTION OF THE SITE ARE TEMPORARILY CEASED AND EARTH DISTURBING ACTIVITIES WILL NOT RESUME UNTIL AFTER 14 CALENDAR DAYS. PERMANENT STABILIZATION WITH PERENNIAL VEGETATION OR OTHER PERMANENTLY STABLE NON-ERODING SURFACE SHALL REPLACE ANY TEMPORARY MEASURES AS SOON AS PRACTICABLE. UNPACKED

- GRAVEL CONTAINING FINES (SILT AND CLAY SIZED PARTICLES) OR CRUSHER-RUN WILL NOT BE CONSIDERED A NON-ERODIBLE SURFACE.
- (7) STEEP SLOPES (A NATURAL OR CREATED SLOPE OF 35% GRADE (2.8H:1V)
 OR GREATER REGARDLESS OF HEIGHT) SHALL BE TEMPORARILY
 STABILIZED NO LATER THAN 7 CALENDAR DAYS AFTER CONSTRUCTION
 ACTIVITY ON THE SLOPE HAS TEMPORARILY OR PERMANENTLY CEASED.
- (8) FOR STORMWATER DISCHARGES ASSOCIATED WITH CONSTRUCTION SUPPORT ACTIVITIES; TDOT PROJECTS ARE COVERED UNDER THE "WASTE AND BORROW" MANUAL PER THE SSWMP.
- 9) EXCEPT AS OTHERWISE SPECIFIED, THERE ARE NO KNOWN SPECIAL ENVIRONMENTAL FACTORS PRESENT ON THIS PROJECT THAT INDICATE A NEED FOR SEASONAL LIMITATIONS ON THE CLEARING, GRUBBING, EXCAVATION, GRADING, CUTTING OR FILLING OPERATIONS OR ON THE TOTAL AREA OF EXPOSED SOIL.


UTILITY RELOCATION

- (10) RAIN WATER WHICH COLLECTS IN THE UTILITY TRENCH SHALL BE PUMPED INTO A DEWATERING STRUCTURE OR SEDIMENT FILTER BAG AND MAINTAINED.
- (11) SILT FENCE SHALL BE INSTALLED ON THE DOWNSTREAM SIDE OF STOCKPILED SOIL. TRENCHING ACROSS WET WEATHER CONVEYANCES SHALL BE DONE DURING NO FLOW CONDITIONS AND STABILIZED BY THE END OF THE WORK DAY
- (12) UTILITY CROSSINGS FOR PERENNIAL STREAMS SHALL BE CONSTRUCTED IN ACCORDANCE WITH TDOT STANDARDS AND NO WORK SHALL BE CONDUCTED IN FLOWING WATERS. TENNESSEE DEPARTMENT OF ENVIRONMENT AND CONSERVATION (TDEC) REGULATIONS APPLY TO UTILITIES IN THIS PROJECT IN REGARD TO EROSION PREVENTION AND SEDIMENT CONTROL (EPSC). THE STATE CONTRACTOR SHALL COMPLY WITH ALL REQUIREMENTS OF THE STORM WATER POLLUTION PREVENTION PLANS (SWPPP).
- (13) IT IS THE RESPONSIBILITY OF THE STATE UTILITY CONTRACTOR INSTALLER TO PROTECT FROM EROSION EXPOSED EARTH RESULTING FROM THEIR OPERATIONS AND TO PROVIDE FOR CONTAINMENT OF SEDIMENT THAT MAY RESULT FROM THEIR WORK. PRIOR TO BEGINNING WORK, ADEQUATE MEASURES MUST BE IN PLACE TO TRAP ANY SEDIMENT THAT MAY TRAVEL OFF-SITE IN THE EVENT OF RAIN. DURING THE PROGRESSION OF THEIR WORK, EXPOSED EARTH AREAS SHALL BE STABILIZED AS SOON AS POSSIBLE TO PREVENT EROSION. AT NO TIME SHALL EXPOSED EARTH RESULTING FROM THEIR OPERATIONS HAVE UNPROTECTED ACCESS TO FLOWING OFF-SITE AND ENTERING WATERS OF THE STATE/U.S.
- (14) FOR THE INSTALLATION OF BURIED UTILITIES (PIPES AND CABLES), TRENCHES SHALL BE BACKFILLED DAILY AS CONSTRUCTION PROCEEDS. BACKFILLED TRENCHES SHALL BE SEEDED AND MULCHED OR SODDED DAILY IF POSSIBLE, BUT NO LATER THAN SEVEN DAYS AFTER BEING BACKFILLED. ANY TEMPORARY SPOIL OF EXCAVATED EARTH SHALL BE LOCATED WITHIN TDOT EROSION PREVENTION AND SEDIMENT CONTROL (EPSC) MEASURES OR RECEIVE SEPARATE EPSC MEASURES. IF TRENCHES ARE NOT BACKFILLED OVERNIGHT, APPROPRIATE EPSC MEASURES WILL BE INSTALLED BY THE STATE UTILITY CONTRACTOR UNTIL SUCH TIME AS THE TRENCH IS BACKFILLED.
- (15) IN REGARD TO EROSION PREVENTION AND SEDIMENT CONTROL (EPSC), TENNESSEE DEPARTMENT OF ENVIRONMENT AND CONSERVATION (TDEC) REGULATIONS APPLY TO THE STATE UTILITY CONTRACTORS IN THIS PROJECT, THEREFORE, THE STATE CONTRACTOR SHALL COMPLY WITH ALL REQUIREMENTS OF THE STORM WATER POLLUTIONS PREVENTION PLANS (SWPPP). THE STATE CONTRACTOR IS RESPONSIBLE FOR EPSC MEASURES RELATED TO UTILITY CONSTRUCTION INCLUDED IN THE STATE CONTRACT WORK.
- (16) TRENCHES FORMED FOR THE INSTALLATION OF BURIED UTILITIES MAY CAUSE STORM WATER RUNOFF TO CONCENTRATE AT THE TRENCH LINE. ADDITIONAL EROSION PREVENTION AND SEDIMENT CONTROL (EPSC) MEASURES MAY BE REQUIRED TO BE INSTALLED AS APPROVED BY THE TDOT PROJECT ENGINEER.
- TOOT RIGHT-OF-WAY, EROSION PREVENTION AND SEDIMENT CONTROL (EPSC) SHALL BE INSTALLED PRIOR TO CLEARING (TRENCHING AND ASSOCIATED BLASTING) IN THOSE AREAS NECESSARY TO PREVENT SEDIMENT FROM LEAVING THE CONSTRUCTION AREA. THESE EPSC MEASURES SHALL REMAIN UNTIL THE BACKFILLED TRENCH IS STABILIZED WITH FINAL VEGETATIVE COVER.

- (18) THE UTILITY CONTRACTOR SHALL RESTORE ALL AFFECTED WET WEATHER CONVEYANCES TO THE EXISTING TOPOGRAPHIC CONDITIONS (AS APPROVED BY THE TDOT PROJECT ENGINEER).
- (19) THE UTILITY CONTRACTOR WILL PROVIDE APPROPRIATE EROSION PREVENTION AND SEDIMENT CONTROL (EPSC) MEASURES TO REPLACE IN-PLACE EPSC MEASURES REMOVED TO FACILITATE THE INSTALLATION OF UTILITIES. REPLACEMENT OF EPSC MEASURES WILL BE COORDINATED WITH THE TDOT PROJECT ENGINEER BEFORE COMMENCING WORK.

TYPE	YEAR	PROJECT NO.	NO.
R.O.W.	2013	BR-STP-293(11)	8
CONST.	2014	BR-STP-293(11)	9
-			






STATE OF TENNESSEE

DEPARTMENT OF TRANSPORTATION

EROSION
PREVENTION
AND SEDIMENT
CONTROL NOTES



WETLAND 1 IMPACT

AREA OF PERMANENT IMPACT= 0.067 AC.
VOLUME OF PERMANENT IMPACT= 108 C.Y.

WETLAND 2 IMPACT

AREA OF PERMANENT IMPACT= 0.061 AC. VOLUME OF PERMANENT IMPACT= 98 C.Y.

LEGEND

LEGEND

	EROS I SED I M		
	SYMBOL	ITEM	STD. DWG.
	* SFB * SFB * SFB*	SILT FENCE WITH WIRE BACKING	EC-STR-3C
	* SF * SF * SF *	SILT FENCE	EC-STR-3B
	* HVF * HVF	HIGH VISIBILITY FENCE	S-F-1
	** TUBE ** TUBE **	SEDIMENT TUBE	EC-STR-37
	* 815 * 815 * 815 *	SEDIMENT FILTER BAG	EC-STR-2
	TCE	TEMPORARY CONSTRUCTION EXIT	EC-STR-25
	—I N— D I V —	INSTREAM DIVERSION	EC-STR-30 EC-STR-30A
1-)		ROCK CHECK DAM (V-DITCH)	EC-STR-6

YEAR PROJECT NO. TYPE BR-STP-293(11) R.O.W. CONST. BR-STP-293(11)

REV. 8-8-2014: CHANGED WETLAND IMPACT TABLE 1 TO INCLUDE ONLY AREA INSIDE ROW. REMOVED HATCHING FROM WTL-1 AND MODIFIED HVF AND SFB AROUND WTL-1 AND STR-1.


NOTE: CONSTRUCTION OF PROPOSED 51.42' OF 3@14'X 9' BOX BRIDGE SHALL BE PERFORMED DURING LOW FLOW CONDITIONS.

BEGIN PROJ. BR-STP 293(11)

STA. 36+96.79

N 703968.8683

E 2151300.4701




COORDINATES ARE NAD/83(1995),
ARE DATUM ADJUSTED BY THE
FACTOR OF 1.00007 AND TIED TO
THE TGRN. ALL ELEVATIONS ARE
REFERENCED TO THE NAVD 1988.


STATE OF TENNESSEE

DEPARTMENT OF TRANSPORTATION


EROSION PREVENTION AND SEDIMENT CONTROL PLAN

STA. 36+00 TO STA. 41+00






	TYPE	YEAR	PROJECT NO.	SHEET NO.
	R.O.W.	2013	BR-STP-293(11)	8B
	CONST.	2014	BR-STP-293(11)	9B
1				



PHASE I EXISTING CONTOURS






COORDINATES ARE NAD/83(1995),
ARE DATUM ADJUSTED BY THE
FACTOR OF 1.00007 AND TIED TO
THE TGRN. ALL ELEVATIONS ARE
REFERENCED TO THE NAVD 1988.

STATE OF TENNESSEE

DEPARTMENT OF TRANSPORTATION


EROSION
PREVENTION
AND SEDIMENT
CONTROL PLAN

STA.41+00 TO STA.47+24.62 SCALE: 1"= 50'



TYPE PROJECT NO. BR-STP-293(11) BR-STP-293(11)

REV. 8-8-2014: ADDED WTL-1 AND MODIFIED HVF AND SFB AROUND WTL-1




COORDINATES ARE NAD/83(1995),
ARE DATUM ADJUSTED BY THE
FACTOR OF 1.00007 AND TIED TO
THE TGRN. ALL ELEVATIONS ARE
REFERENCED TO THE NAVD 1988.


STATE OF TENNESSEE DEPARTMENT OF TRANSPORTATION

EROSION PREVENTION AND SEDIMENT CONTROL PLAN

STA.36+00 TO STA.41+00




	TYPE	YEAR	PROJECT NO.	SHEET NO.
	R.O.W.	2013	BR-STP-293(11)	8D
	CONST.	2014	BR-STP-293(11)	9D
ĺ				



PHASE II PROPOSED CONTOURS





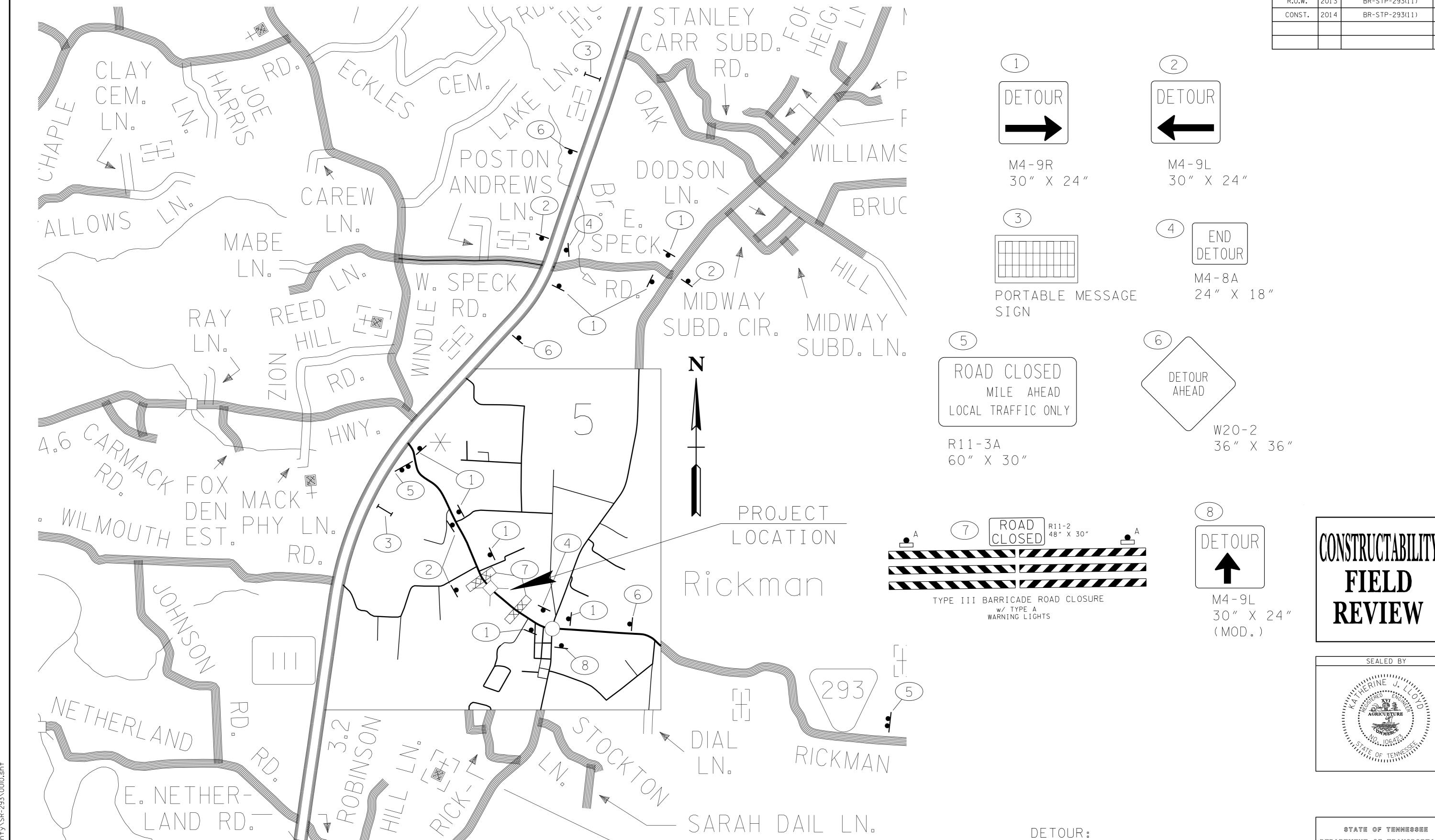
COORDINATES ARE NAD/83(1995),
ARE DATUM ADJUSTED BY THE
FACTOR OF 1.00007 AND TIED TO
THE TGRN. ALL ELEVATIONS ARE
REFERENCED TO THE NAVD 1988.

STATE OF TENNESSEE

DEPARTMENT OF TRANSPORTATION

EROSION
PREVENTION
AND SEDIMENT


CONTROL PLAN
STA.41+00 TO STA.47+24.62
SCALE: 1"= 50'



BILBREY QUALLS RD.

PROJECT NO. BR-STP-293(11) R.O.W.

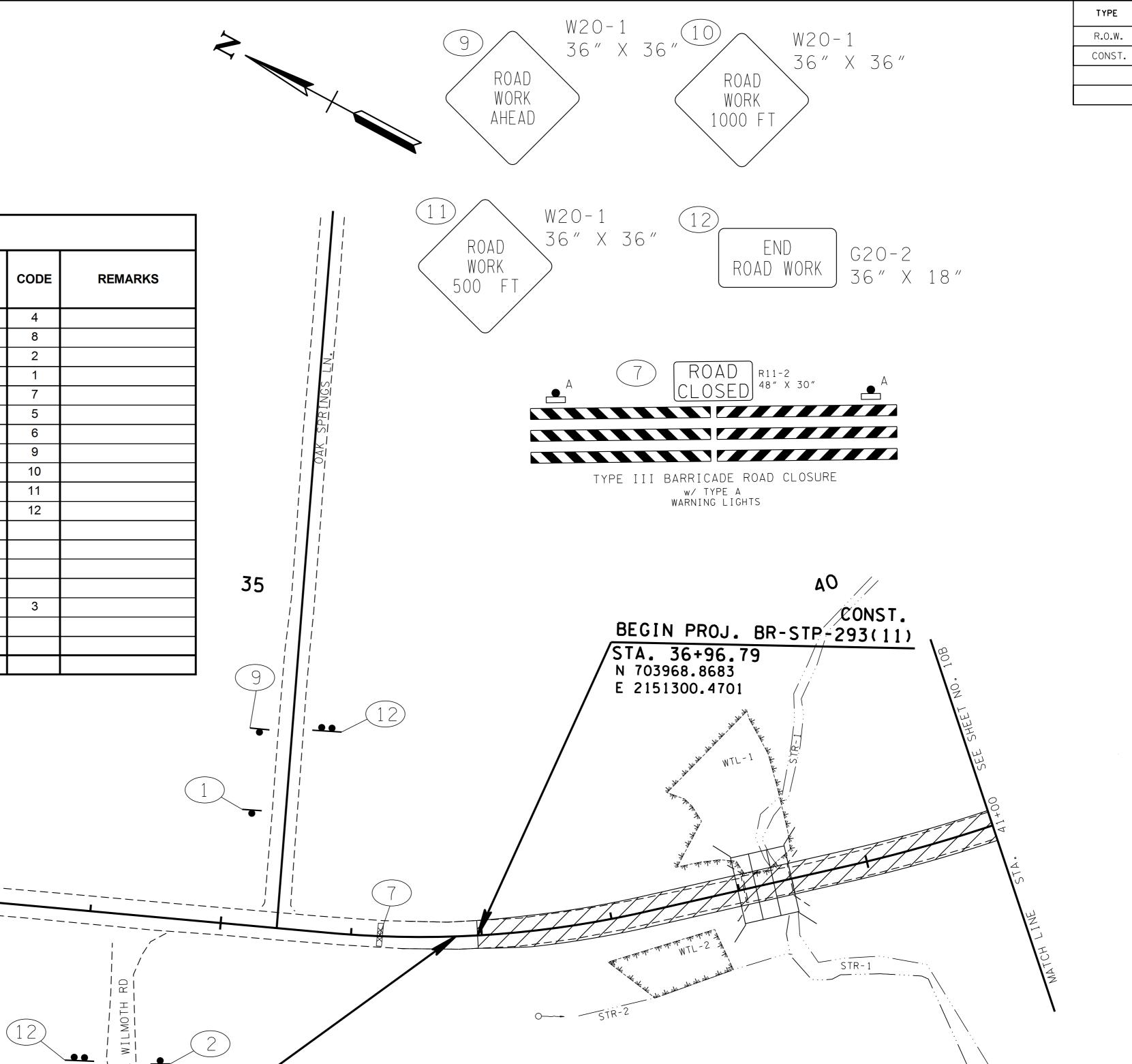




SR-111 TRAFFIC WILL USE SPECK ROAD TO OLD SR-42 TO SR-293.

TRAFFIC CONTROL PLAN

SCALE: 1"=1000'






PROJECT NO.

BR-STP-293(11)

BR-STP-293(11)



COORDINATES ARE NAD/83(1995), ARE DATUM ADJUSTED BY THE FACTOR OF 1.00007 AND TIED TO THE TGRN. ALL ELEVATIONS ARE REFERENCED TO THE NAVD 1988.

TRAFFIC CONTROL LEGEND

SIGN (CONSTRUCTION)

WORK ZONE

SYMBOL

ITEM

TEMPORARY BARRICADE (TYPE III)

WARNING LIGHT (TYPE A)
(LOW-INTENSITY FLASHING)

STATE OF TENNESSEE
DEPARTMENT OF TRANSPORTATION

TRAFFIC CONTROL

PLAN STA.36+00 TO STA.41+00 SCALE: 1"= 50'

DETOUR:
SR-111 TRAFFIC WILL USE SPECK ROAD
TO OLD SR-42 TO SR-293. SEE DETOUR
MAP SHEET NO. 9A.

BEGIN PROJ. BR-STP-293(11) R.O.W.

STA. 36+80.08

N 703983.2247

E 2151291.9217

Nerojects/Overton County\SR-293\0010A.sr

ITEM

411-01.10

712-05.01

712-07.03

713-16.01

716-13.01

TOTAL

(3)

DESCRIPTION

END DETOUR

DETOUR ARROW (STRAIGHT)

DETOUR ARROW (LT)

DETOUR ARROW (RT)

ROAD CLOSED

ROAD CLOSED MILES AHEAD

DETOUR AHEAD

ROAD WORK AHEAD

ROAD WORK 1000'

ROAD WORK 500'

END ROAD WORK

ACS (PG64-22) GR"D"

WARNING LIGHTS (TYPE A)

TEMPORARY BARRICADE (TYPE III)

CHANGEABLE MESSAGE SIGN UNIT

SPRAY THERMO PVMT MRKING

(1) 0.6 MILES USED ON SPECK ROAD @ 20' WIDTH.

(2) USED ON SPECK ROAD DETOUR (2 @ 9' LANES).

(2) USED WHERE AND AS DIRECTED BY THE ENGINEER.

TRAFFIC CONTROL QUANTITIES

QUANTITY

2

4

2

2

3

2

2

4

467

4

40

3

1.44

UNIT

TON

ITEM NO.

SIZE

24"X18"

30"X24"

30"X24"

30"X24"

48"X30"

60"X30"

36"X36"

36"X36"

36"X36"

36"X36"

36"X18"

712-06

(S.F.)

20

35

20

25

27

18

18

210

M.U.T.C.D.

NO.

M4-8A

M4-9

M4-9L

M4-9R

R11-2

R11-3A

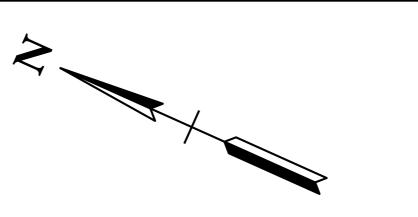
W20-2

W20-1

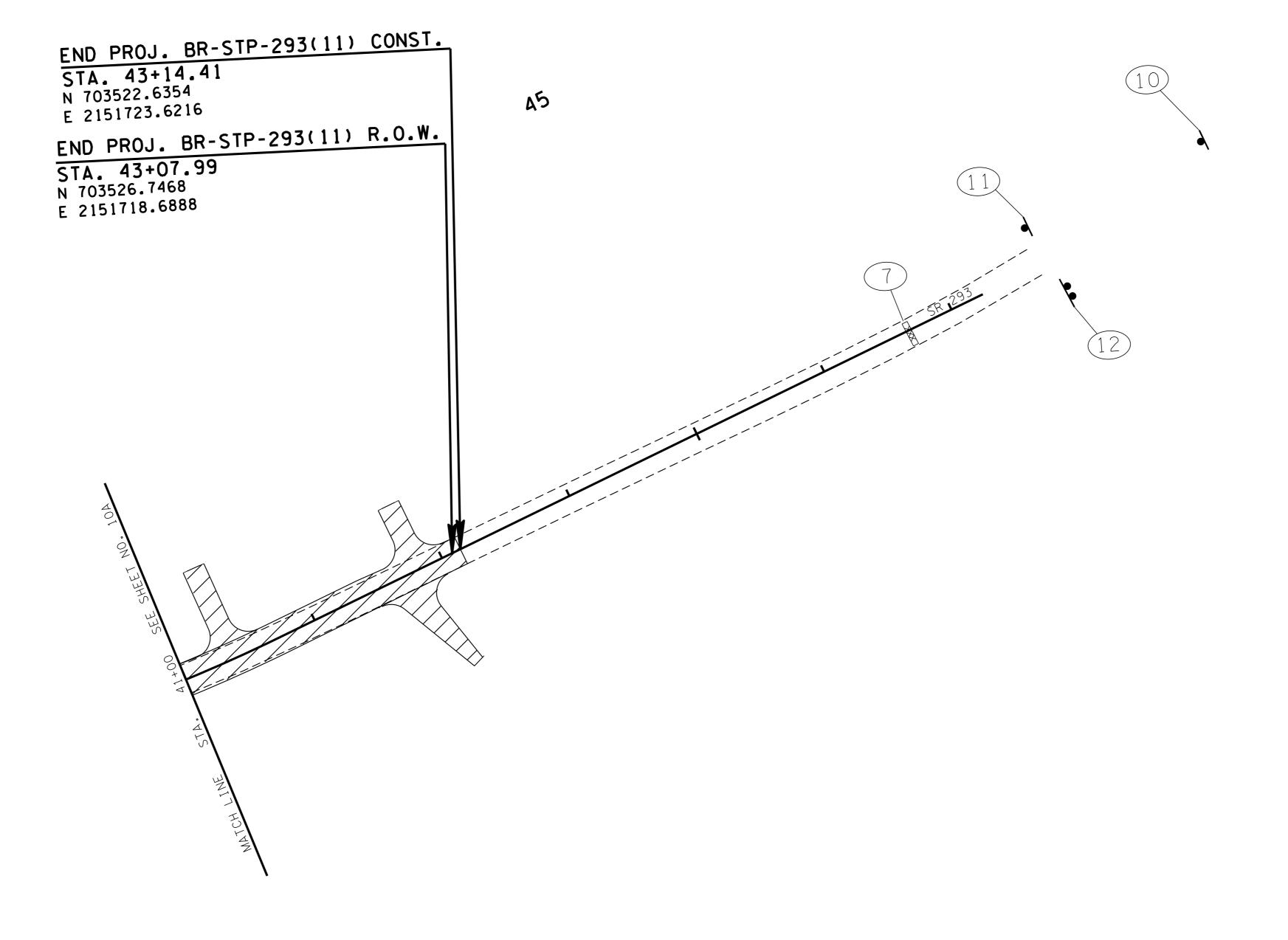
W20-1

W20-1


G20-2



	TYPE	YEAR	PROJECT NO.	SHEET NO.
	R.O.W.	2013	BR-STP-293(11)	9B
	CONST.	2014	BR-STP-293(11)	1 OB
1				



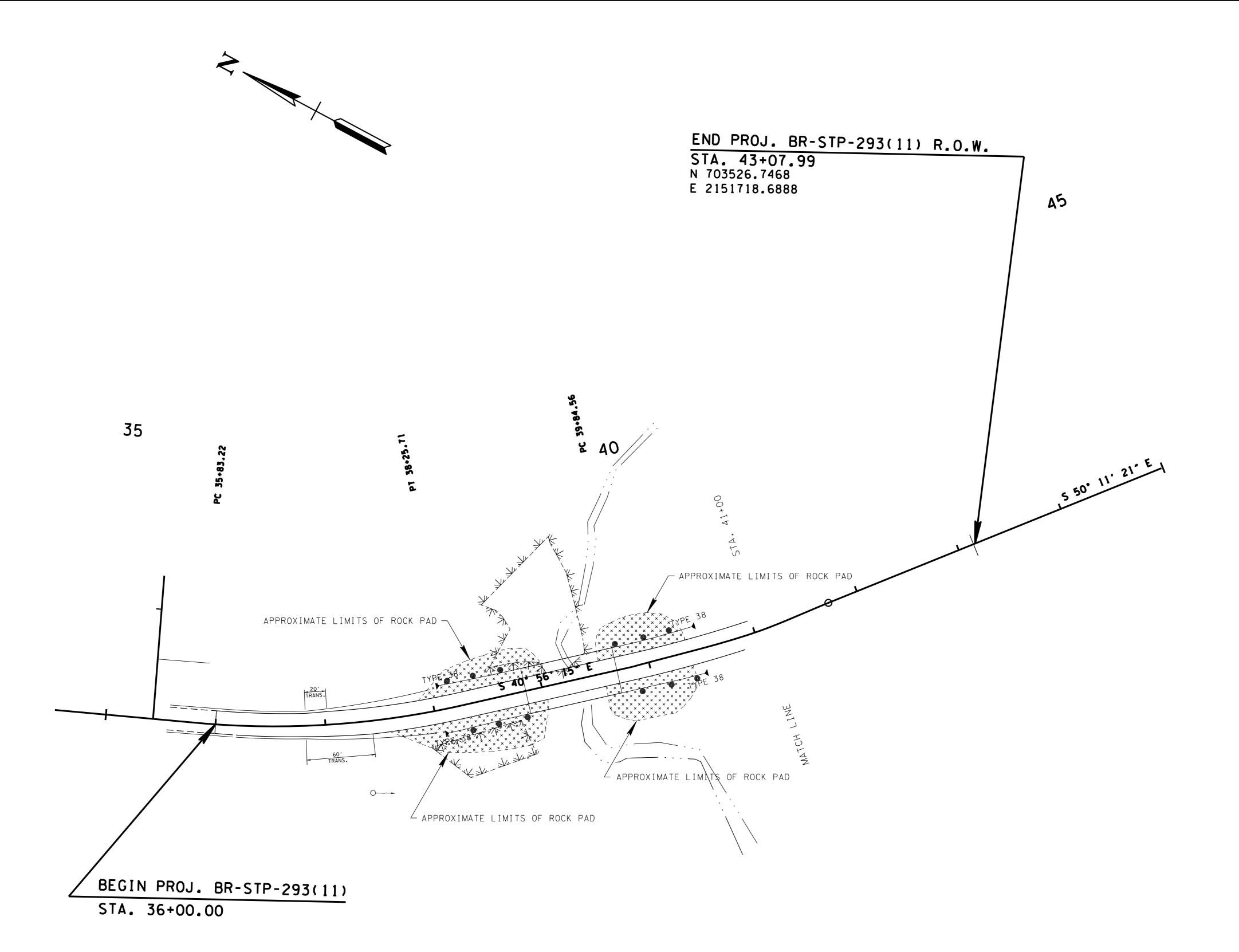




COORDINATES ARE NAD/83(1995),
ARE DATUM ADJUSTED BY THE
FACTOR OF 1.00007 AND TIED TO
THE TGRN. ALL ELEVATIONS ARE
REFERENCED TO THE NAVD 1988.

state of tennessee DEPARTMENT OF TRANSPORTATION

TRAFFIC CONTROL PLAN STA.41+00 TO STA.47+24.62



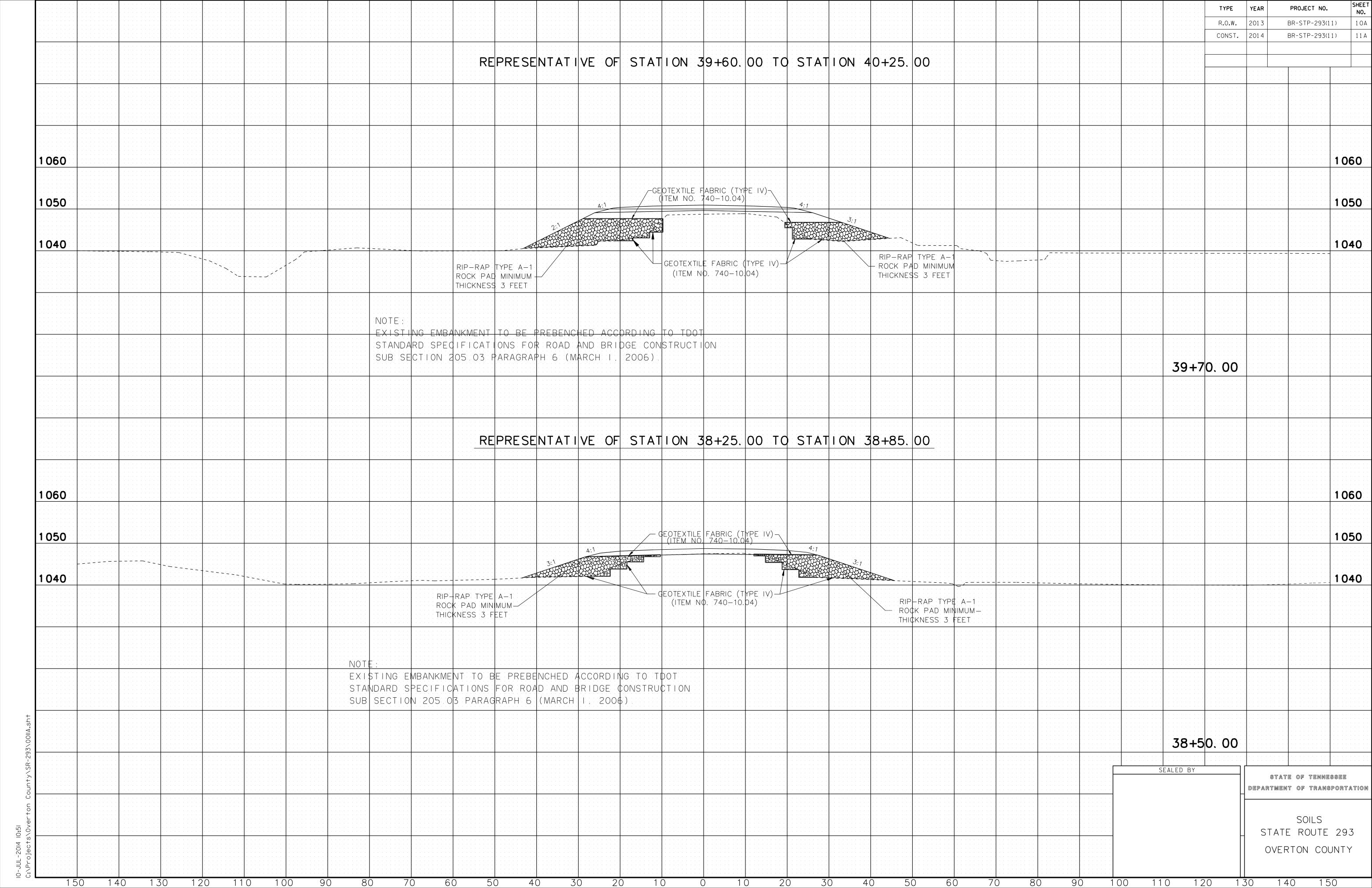
TYPE	YEAR	PROJECT NO.	SHEET NO.
R.O.W.	2013	BR-STP-293(11)	10
CONST.	2014	BR-STP-293(11)	11

SEALED BY

COORDINATES ARE NAD/83(1995),
ARE DATUM ADJUSTED BY THE
FACTOR OF 1.00007 AND TIED TO
THE TGRN. ALL ELEVATIONS ARE
REFERENCED TO THE NAVD 1988.

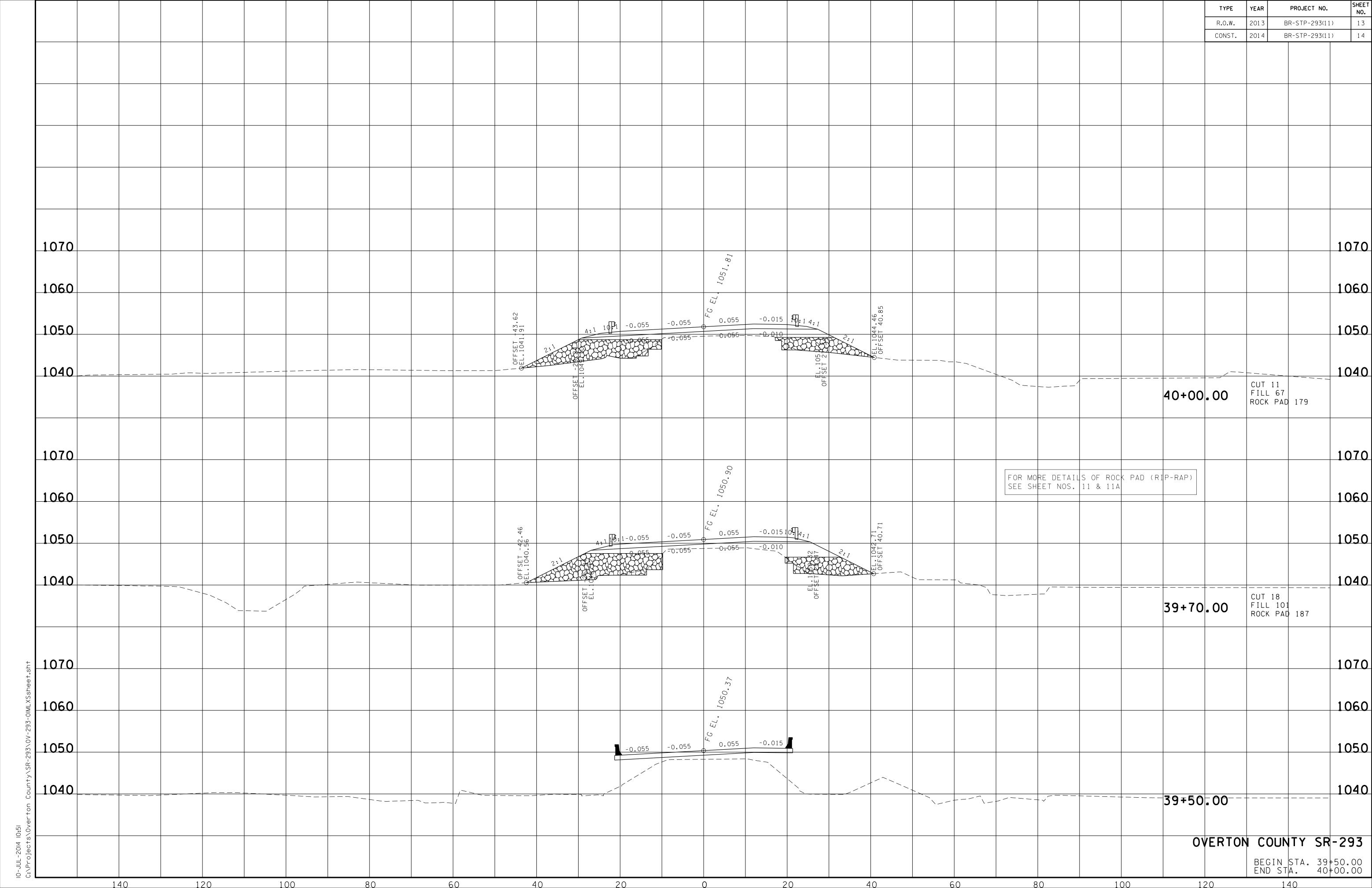
STATE OF TENNESSEE DEPARTMENT OF TRANSPORTATION

> SOILS SR-293 OVERTON CO.



	TYPE YEAR PROJECT NO. R.O.W. 2013 BR-STP-293(11) CONST. 2014 BR-STP-293(11)
1048.52	
4.06 945.24 8.1048.	
-0.066 -0.066	
OFFSET.	37+50 00 CUT 65 FILL 16
	37+00.00 CUT 0 FILL_0
	36+50.00
	36+50.00
	36+00.00 FILE-0
	OVERTON COUNTY SR
120 100 80 60 40 20 0 20	BEGIN STA. 36+ END STA. 37+

050 040 38-85.00 38-85.00 050 060 060 060 060 060 060 060 060 0																							R.O.W. CONST.	2013 BI	PROJECT N -STP-293 -STP-293
050 050 050 050 050 050 050 050 050 050	060												, 1049, 32												
99400.00 99400.00 99400.00 98485.00 98885.00 98885.00 98885.00 98885.00 98885.00 98885.00	1050										-0.055			-0.015											
060 050 050 050 050 050 050 050 050 050	1040-	 	 			 	. — — — .												+			39+0	0.00		- — — -
060 050 060 060 060 060 060 060 060 060	1060												1049,08												
060 050 040 040 040	1050							77		4:1	ð:1-0.055	-0.055		-0.01510.Ja	1	0.24									
38+00.00 30 10 10 10 10 10 10 10 10 10 10 10 10 10	1040	 	 	 	 	 		OFFSET OEL. 104	3:1	1,4 1,4 1,4 1,4 1,4 1,4 1,4 1,4 1,4 1,4		-0.055	0.033			EL. 104		 							
060 050 060 060 060 060 060 070 070 070 070 07										OFFSET EL.					00 P E							38+8	5.00	CUT 24 FILL O ROCK PAD	232
060 050 060 060 060 060 060 070 070 070 070 07																									
040 050 040 040 050 050 040 050 050 050	1060												048,6					FOR	MORE DE SHEET NO	TAILS OF ROOS. 11 & 1	OCK PAD 1A	(RIP-RAP)			
38+50.00 EIII 20 20 20 20 20 20 20 20 20 20 20 20 20		 					F S E T - 4		4:1		-0.057		0.054 0.054	-0.016		3:1	EL.1040.90 OFFSET 48.82								
050 040 38+00-00 FILL 83 OVERTON COUNTY BEGIN STA.	1040								0FFSET -29.	EL.1045.					EL.104							38+5	0.00	CUT 22 FILL O ROCK PAD	209
040 10:1 -0.061 0.092 0.010 0.010	1060							1					1048,40												
040 38+00.00 CUT 10 FILL 83 OVERTON COUNTY BEGIN STA. BEGIN STA.	1050							- 38.6	1043.54	40.1	-0.061	-0.061	0.052	-0.018 <u>10</u>	1 4:1										
OVERTON COUNTY BEGIN STA END STA.	040	 	 	 	 	 		S 1	1045:38 1045:38			- 		-0.010	EL.1047,75			 							
BEGIN STA									OFFSE EL						 							38+0	0.00 OVERTO		TY



													TYPE YEAR PROJECT NO.
													CONST. 2014 BR-STP-2930
										96			
070							4			1058,		11	
26.0							-24.6			. G EL.		056.62 ET 22.	
060							OFF SET	-0.042 -0.042	-0.042	0.028	-0.040 -0.010 -	OFF.1	
)50	 	 	 	 			σ «	020.02			1057.62	ή • Φ	
							 	- L . 1(C C C C C	# # # #	41+50.00 CUT O FILL 38
													41+50.00
070										55.85			
						1. 4				01 .75		. 04	950 8.0 8.0 8.0 8.0 8.0 8.0 8.0 8.0 8.0 8.
060						SET -34.		10:1-0.053	-0.053	0.051	-0.0190:1	4:1	4:1 0
050			 	 		——————————————————————————————————————	4:1	-0,053	-0.053	0.051	0.010	25.27 2.52 6E	4:1 A:1 A:1
_	 						10E					EL.105 FSET 2	
040							OFFSE OFFSE					OF	41+00.00 CUT 5 FILL 65
70										. A			
										1053			
60					8 4 5 5 4 5 5 4 5 5 5 5 5 5 5 5 5 5 5 5					, , , , , , , , , , , , , , , , , , ,	0.015		1:1 051. 1:1 1051. SET 1.051. SET 1.051. 3.6 . 6 . 6 . 6 . 6 . 6 . 6 . 6 . 6 . 6
50					SET 4	A:1	10:1	-0.055	-0.055 -0.055	0.055		10:1	4:1 4:1 4:1 6
		 	 	 		31.46						.1053.0	
40						F S F L - 1 - 1 - 1 - 1 - 1 - 1 - 1 - 1 - 1 -						E	CUT O
						0 6							40+50 .00 FILL 131
													OVERTON COUNTY S
													40 60 80 100 120 BEGIN STA. 4 END STA. 4

								TYPE YEAR PROJECT NO. R.O.W. 2013 BR-STP-293(11)	
					9, 79			CONST. 2014 BR-STP-293(11	1)
				-0.02	050°056 EL. 106				
								CUT O	
					M			43+14.41 CUT O FILL O	
080		21.63 85			1068.63		2	8 8 8 8 8 8 8 8 8 8 8 8 8 8 8 8 8 8 8	
070		0 F F SET -0	990	0 40-0.020 	-0.020	-0.040 <u>4:</u>	7 - 4:1 0 9 9 9 9 9 9 9 9 9 9 9 9 9 9 9 9 9 9 9	OE HANDER OF THE PROPERTY OF T	
060)FFSET -16.40 EL.1067.21			EL.1067.16	OFFSET 18.13	43+00 _• 00 CUT 43 FILL 5	
			0						
					(0)				
080		8 1			1064,85		5	25. 2.5. 2.5. 2.5. 4.	
070		OFF SET -24	-0.04	0 -0.020 	-0.019 -0.019	-0.040 <i>4:</i>	1 1 - A - 1 1 0 0 0 0 0 0 0 0 0 0 0 0 0 0 0 0 0	90H 00H 00H 00H 00H 00H 0H 0H 0H 0H 0H 0H	
			SET -18.42/ EL.1063.38/			0.5	000 000 000 000 000 000 000 000 000 00	CUT 37	
050			0					42+50 00 CUT 37 FILL 17	
070		0			1061.46		9 2 1		
		FFSET -26.	-0.040	0 -0.031	0.004	-0.040 -0.010	EL. 1059.44		
050			-0.03	1 -0.031	0.004	.1060.35	0.00		
			OPFS			ш	14 0	42+00.00 CUT 9 FILL 24	
								OVERTON COUNTY SR BEGIN STA. 42- END STA. 43-	
	140 120 100 80 60	40 :	20		0		20		Ţ